

**GOVERNMENT OF THE PEOPLE'S REPUBLIC OF BANGLADESH** 

**MINISTRY OF WATER RESOURCES** 

DEPARTMENT OF BANGLADESH HAOR & WETLANDS DEVELOPEMENT

# **CLASSIFICATION OF WETLANDS OF BANGLADESH**

# **Volume 2 Annexure 1: Rivers of Bangladesh**



December 2016



PROSOIL FOUNDATION CONSULTANT BANGLADESH



GOVERNMENT OF THE PEOPLE'S REPUBLIC OF BANGLADESH

**MINISTRY OF WATER RESOURCES** 

DEPARTMENT OF BANGLADESH HAOR & WETLANDS DEVELOPEMENT

# **CLASSIFICATION OF WETLANDS OF BANGLADESH**

# **Volume 2** Annexure 1: Rivers of Bangladesh

December 2016



PROSOIL FOUNDATION CONSULTANT BANGLADESH

# **Study Team**

- 1. Engr. H.S. Mozaddad Faruque Senior Researcher & Team Leader
- 2. Engr. Sazzad Sharior Research Assistant
- 3. Engr. Rumman Adib Research Assistant
- 4. Engr. Samia Jahan Chowdhury Research Assistant

# Classification of Wetlands of Bangladesh

## **Final Report**

The Final Report on 'Classification of Wetlands of Bangladesh', submitted in December, 2016 contains the following volumes:

Volume 1: Main Report

#### Volume 2: Annexure 1: Rivers of Bangladesh

- Volume 3: Annexure 2: Haors of Bangladesh
- Volume 4: Annexure 3: Maps of Wetlands of Bangladesh
- Volume 5: Annexure 4: Beels of Bangladesh

Annexure 5: Reversible Wetlands

5A: List of Polders of Bangladesh

5B: List of FCD projects of Bangladesh

Annexure 6: Biodiversity of Wetlands of Bangladesh

6A: Plants of Inland Wetlands

6B: Plants of Sundarbans Mangrove Forest

- 6C: Plants of Tanguar Haor
- 6D: Birds of Tanguar Haor
- 6E: Animals of Tanguar Haor
- 6F: Freshwater Fishes of Bangladesh
- Volume 6: Supporting Documents

Annexure 7: Feedback from the Stakeholders Annexure 8: TOR of the Project

- Volume 7: Annexure 9: Soil of Wetlands of Bangladesh
- Volume 8: Annexure 10: Wetland Photo Gallery

Annexure 1: Rivers of Bangladesh

## Preface

This Volume (Volume 2) contains the "Annexure 1: Rivers of Bangladesh" of the Final Report on "Classification of Wetlands of Bangladesh".

Bangladesh is known as "The Land of Rivers". There are total 405 rivers in Bangladesh including 57 transboundary rivers (BWDB, 2011). The rivers are the most important **Inland Wetlands** of Bangladesh. There are both perennial and seasonal/intermittent rivers in the country. Considering the importance of rivers in the lives and livelihoods of the people of this country as well as of the national economy, it was felt necessary to prepare a separate volume of the report, exclusively dealing with rivers.

Bangladesh Water Development Board (BWDB) published a book in Bengali named "বাংলাদেশের নদ-নদী" (Rivers of Bangladesh) in 2005. The book was later updated in 2011 with the help of the "Center for Environmental and Geographic Information Services (CEGIS)". In this book, the rivers have been arranged according to six hydrological regions although NWMP, 2004 considered 8 hydrological regions. This Annexure has been prepared by extracting data from the above mentioned updated book: "বাংলাদেশের নদ-নদী" (Rivers of Bangladesh) (BWDB, 2011).

The rivers of 4 hydrological regions namely North Central, Eastern Hills, South East and South West had been presented along with the Mid Term Report. The rivers of all 6 hydrological regions including the North West and North East regions have been presented in this Annexure.

We deeply acknowledge the BWDB and the CEGIS for developing a comprehensive document containing information on all the rivers and for helping us to formulate this Annexure.

We are grateful to the Technical Committee of this project for their support and guidance. We are thankful to Mr. Md. Majibur Rahman, Director General, Department of Bangladesh Haor and Wetlands Development (DBHWD) and Mrs. Afroza Moazzam, former Director General of the DBHWD for their active support and co-operation. We appreciate the co-operation of Mr. Md. Nurul Amin, Director (Admin and Finance), DBHWD and Mr. Mohammad Nazmul Ahsan, Project Director of the DBHWD.

H.S. Mozaddad Faruque Senior Researcher & Team Leader

# **Table of Contents**

i
ii
iii
iii

Cł	napter 1 Introduction	1
	1.1 Background	1
	1.2 Transboundary Rivers	4
	1.3 Hydrological Regions	7

Chapter 2 Rivers of Bangladesh		
2.1 Rivers of North West Region		
2.2 Rivers of North Central Region		
2.3 Rivers of North East Region	117	
2.4 Rivers of Eastern Hills Region		
2.5 Rivers of South East Region		
2.6 Rivers of South West Region		
2.7 Distributaries, Tributaries & Branches of Rivers		
2.8 Distributaries, Tributaries & Branches of the Major River Systems	s of Bangladesh.280	

References
------------

# **List of Figures**

Figure 1.1 Rivers of Bangladesh	2
Figure 1.2 Main Rivers of Bangladesh	3
Figure 1.3 Transboundary Rivers of Bangladesh	6
Figure 2.1 Rivers of North West Region	11
Figure 2.2 Rivers of North Central Region	81
Figure 2.3 Rivers of North East Region	118
Figure 2.4 Rivers of Eastern Hills Region	168
Figure 2.5 Rivers of South East Region	
Figure 2.6 Rivers of South West Region	199
Figure 2.7 Brahmaputra-Jamuna River System	
Figure 2.8 Ganges-Padma River System	
Figure 2.9 Surma-Meghna River System	
Figure 2.10 Chittagong Region River System	

# List of Tables

Table 1.1 Transboundary Rivers of Bangladesh	4
Table 2.1 Distributaries, Tributaries & Branches of Rivers of North West Region	261
Table 2.2 Distributaries, Tributaries & Branches of Rivers of North Central Region	266
Table 2.3 Distributaries, Tributaries & Branches of Rivers of North East Region	269
Table 2.4 Distributaries, Tributaries & Branches of Rivers of Eastern Hills Region	273
Table 2.5 Distributaries, Tributaries & Branches of Rivers of South East Region	274
Table 2.6 Distributaries, Tributaries & Branches of Rivers of South West Region	275
Table 2.7 Brahmaputra-Jamuna River System	281
Table 2.8: Ganges-Padma River System	285
Table 2.9: Surma-Meghna River System	287
Table 2.10 Chittagong Region River System	290

# **Chapter 1 Introduction**

#### **1.1 Background**

Bangladesh is a riverine country. There are total 405 rivers in Bangladesh including 57 transboundary rivers (BWDB, 2011). The scope of the Annexure is to list up some important information of these rivers.

Bangladesh Water Development Board took an initiative of preparing an official document of the numerous rivers and published a book in Bengali named "বাংলাদেশের নদ-নদী" (Rivers of Bangladesh) in 2005 which was later updated in 2011 with the help of "Center for Environmental and Geographic Information Services (CEGIS)". The rivers have been arranged according to six hydrological regions, although NWMP, 2004 divided the country into 8 hydrological regions. The river system of Bangladesh is shown in Figure 1.1 and the main rivers are shown in Figure 1.2.

Three of Asia's largest rivers, the Ganges-Padma, the Brahmaputra-Jamuna and the Meghna, flow through Bangladesh. The major rivers originated mainly from outside of Bangladesh. These rivers carry 1.2 trillion cubic meter water along with more than 1 billion tons of sediment every year from the catchment area outside the country (BWDB, 2011). These sediment is carried by numerous tributaries and distributaries throughout the country making them more active. As a result, the rivers often change their course, some even dry up. Most of the rivers flow from north to south and finally discharge into the Bay of Bengal.

Water is one of the principal resources of Bangladesh. The economic growth and development of the country is highly influenced by the rivers. Agriculture is mostly dependent on the water from the rivers. Rivers provide fish, which is playing an important role in the national economic growth of the country. The rivers form the major transportation system of the country. During the monsoon season, rains and transboundary flows cause the country's three major rivers, their tributaries and distributaries to overflow resulting in devastating floods. In some years, disastrous flood causes enormous hardship and hinders development, but fresh deposits of rich silt replenish the fertility of the overworked soil. The rivers also drain excess monsoon rainfall into the Bay of Bengal. Thus, the great river system is at the same time country's precious resource and also cause of great hazards.

Annexure 1: Rivers of Bangladesh

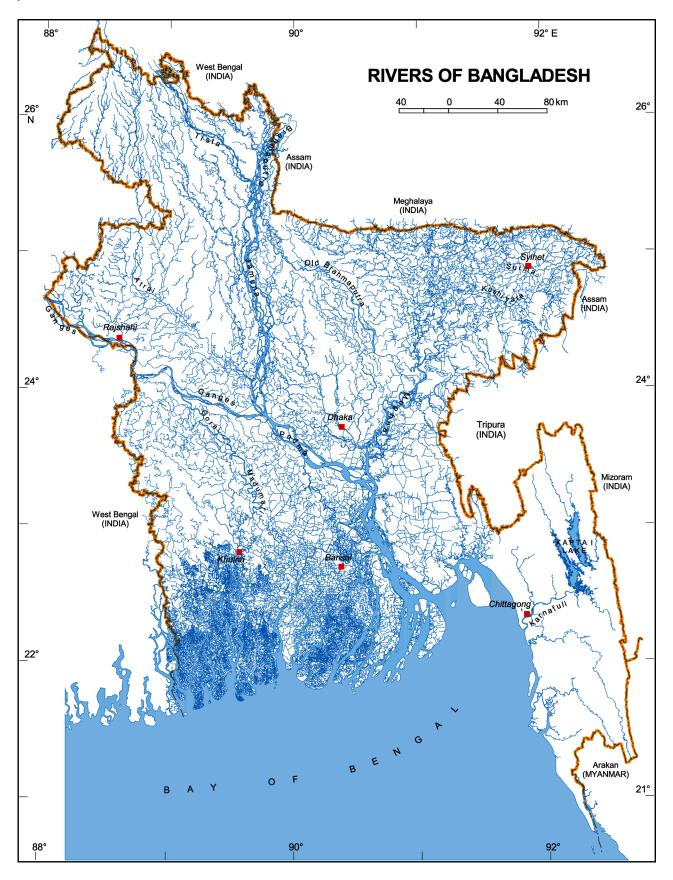


Figure 1.1 Rivers of Bangladesh (Source: Prime Minister's Office Library, Dhaka)

Annexure 1: Rivers of Bangladesh

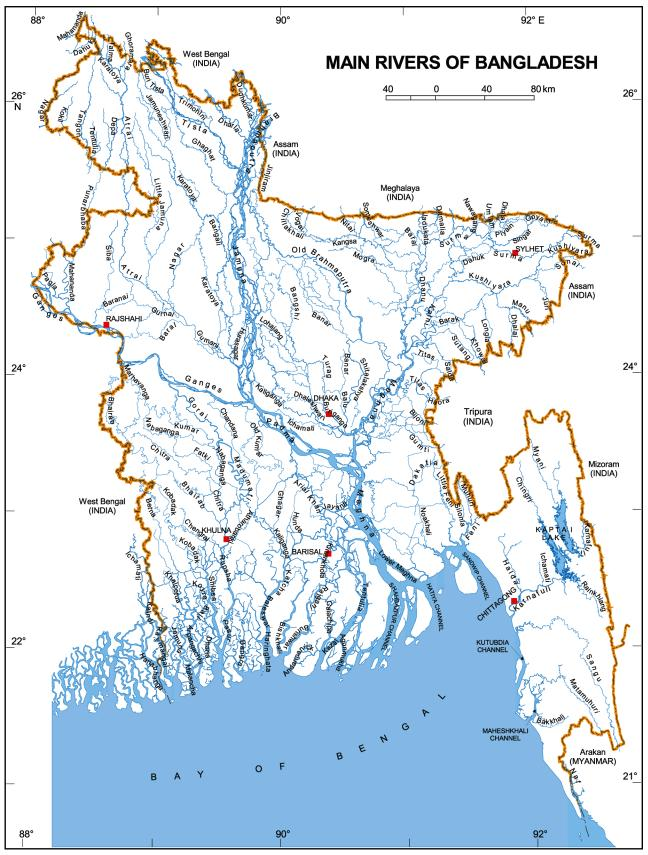


Figure 1.2 Main Rivers of Bangladesh (Source: Prime Minister's Office Library, Dhaka)

#### **1.2Transboundary Rivers**

A Transboundary River is a river that crosses at least one political border, either a border within a nation or an international boundary (Banglapedia, 2003). In Bangladesh, if a river crosses an international boundary or in other words a river shared by more than one country is called a Transboundary River. There are 57 Transboundary Rivers in Bangladesh. Among these, 54 rivers enters Bangladesh from India and the rest 3 rivers enters from Myanmar. The Transboundary Rivers play a very important role in the political relationship among the riparian countries, particularly between India and Bangladesh. The list of the Transboundary Rivers of Bangladesh is given in Figure 1.2. The data of these rivers have been presented according to their location in the relevant hydrological regions.

Serial No.	River	BWDB Id				
	Bordering with India (54)					
1	Raimangal	SW-83				
2	Ichamati-Kalindi	SW-7				
3	Betna	SW-64				
4	Bhairab (Bagerhat)	SW-69				
5	Mathabhanga	SW-76				
6	Ganga (Padma)	NW-27				
7	Pagla	NW-69				
8	Atrai (Naogaon-Natore)	NW-4				
9	Punarbhaba	NW-72				
10	Tetulia	NW-103				
11	Tangon	NW-48				
12	Kulik	NW-22				
13	Nagar Upper	NW-65				
14	Mahananda Upper (Panchagar). Lower (Nawabganj)	NW-94, NW-95				
15	Dahuk	NW-49				
16	Karatoya	NW-13				
17	Talma	NW-51				
18	Ghoramara	NW-37				
19	Deonai-Charalkata-Jamuneshwari	NW-58				
20	Buri Teesta	NW-86				
21	Teesta	NW-52				
22	Dharla	NW-59				

**Table 1.1 List of Transboundary Rivers** 

# Annexure 1: Rivers of Bangladesh

Serial No.	River	BWDB Id
23	Dudhkumar	NW-57
24	Brahmaputra-Jamuna	NW-76
25	Jinjiram	NC-20
26	Chitalkhali	NE-28
27	Bhogai Kangsho	NE-64
28	Netai	NE-46
29	Someswari	NE-85
30	Jadukata-Rakti	NE-72
31	Jalukhali (Chalti)	NE-32
32	Noya Gang (Khasiamara)	NE-44
33	Umiyam	NE-6
34	Dhala	NE-35
35	Piyain (Sylhet-Sunamganj)	NE-49
36	Sari Gowain	NE-79
37	Surma	NE-83
38	Kushiyara	NE-17
39	Sonai-Bordal	NE-84
40	Juri	NE-33
41	Manu	NE-66
42	Dhalai (Maulvibazar)	NE-40
43	Lungla	NE-73
44	Khuwai	NE-22
45	Sutang	NE-82
46	Sonai	SE-23
47	Hawra	SE-24
48	Bijni	SE-13
49	Salda	SE-21
50	Gomti	SE-4
51	Kakri	SE-2
52	Selonia	SE-22
53	Mahuri	SE-16
54	Feni	SE-12
	Bordering with Myanmar (3)	
55	Sangu	EH-15
56	Matamuhuri	EH-13
57	Naf	EH-7

#### (Table 1.1 continued)

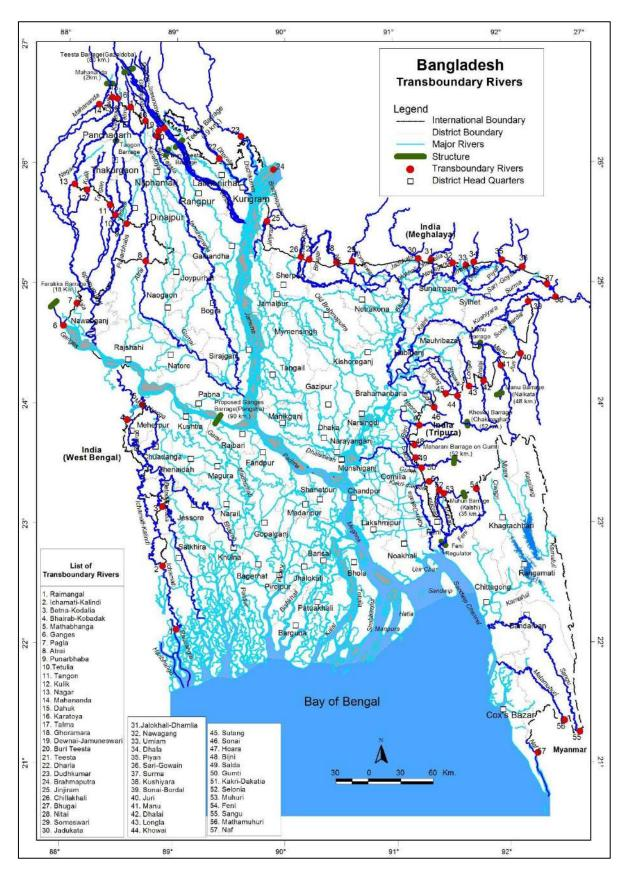


Fig 1.3 Transboundary Rivers of Bangladesh (Source: Joint Rivers Commission, Bangladesh)

#### **1.3 Hydrological Regions**

National Water Management Plan (NWMP) has divided Bangladesh into 8 hydrological regions: North West, North Central, North East, Eastern Hills, South West, South Central, South East and Rivers & Estuary. The BWDB arranged the rivers of Bangladesh into 6 hydrological regions: North West, North Central, North East, Eastern Hills, South East and South West. BWDB combined the South Central and South West region as designated in the NWMP to form the South West region. All the rivers of the country are covered within these 6 regions. The regions are bounded by the major rivers like the Jamuna, the Padma, the Meghna, the old Brahmaputra, etc. All the river systems ultimately fall into the Bay of Bengal. Short description of the 6 hydrological regions are given below:

- North West: The North East Region consists of 8 districts of Rajshahi Division and 9 districts of Rangpur Division. The region is bounded by the Brahmaputra-Jamuna in the east and the Padma in the south. There are 115 rivers including 19 transboundary rivers in this region (BWDB, 2011). Along with the Brahmaputra-Jamuna and the Padma rivers, Atrai, Dharla, Teesta, Dudhkumar, Karatoya, Mahananda, Bangali Rivers are significant.
- North Central: The North Central Region is bounded by the Brahmaputra-Jamuna in the west, the Padma in the south, the Old Brahmaputra in the north-east and the Meghna Upper River in the south-east. The region consists of 8 districts including the Capital Dhaka. The region has 61 rivers including 1 transboundary river. Among these rivers, the rivers Padma, Old Brahmaputra, Sitalakhya, Dhaleswari, Buriganga, Kaliganga, Bangshi, Turag and Balu are important rivers.
- North East: The region consists of Sunamganj, Sylhet, Maulvibazar, Habiganj, Netrakona and parts of Sherpur, Mymensingh, Kishoreganj and Brahmanbaria. There are eighty seven rivers including 20 transboundary rivers in this region. The Indian Barak River reaches the border with Bangladesh at Amalshid in Sylhet district and bifurcates to form the steep and highly flashy rivers the Surma and the Kushiyara.
- Eastern Hills: The physiography of the Eastern Hills Region is different than that of the other regions of the country. As a result the nature of the rivers of this region are also different than the other rivers. Over the hundreds and thousands of years, most of

#### Annexure 1: Rivers of Bangladesh

the rivers of Bangladesh has changed its course. But the rivers of this region has not changed that much. There are 16 rivers in this region. The region has 3 transboundary rivers with Myanmar. The region is separated from Myanmar by the Tuilanpui (Shajal Lui) River. The rivers Karnafuli, Shangu, Matamuhuri, and Naf are some of the major rivers in this region.

- South East: There are 24 rivers including 9 transboundary rivers in this region. The transboundary Rivers originating in India enters Bangladesh and discharges into the Meghna River. Along with the Meghna, the rivers Shalda, Titas, Feni, Gomti etc. are some of the important rivers of this region.
- South West: There are 102 rivers including 5 transboundary rivers in this region. The region is bounded by the Padma in the north, the Meghna Lower River in the east and the Bay of Bengal in the south. The rivers Arial Khan, Bhairab, Garai, Kumar, Rupsa etc. are some of the important rivers of this region.

# **Chapter 2 Rivers of Bangladesh**

Rivers are the most important "Inland Wetlands" of the country. According to the proposed wetland classification system of Bangladesh, there are 2 classes; permanent and non-permanent. The permanent rivers are classified as the Wetland type BM (Permanent rivers/ streams/ creeks; includes waterfalls) and the non-permanent rivers are classified as BN (Seasonal/ intermittent/ irregular rivers/ streams/ creeks).

In the book "বাংলাদেশের नम-नमी" (Rivers of Bangladesh, 2011), BWDB arranged the rivers of Bangladesh into 6 hydrological regions: North West, North Central, North East, Eastern Hills, South East and South West. In the Mid Term Report, some important data on the rivers of North Central, Eastern Hills, South East and South West regions were given. The data of rivers of all 6 hydrological regions have been included in this Annexure and presented in the following sections: Section 2.1 to Section 2.6.

List of tributaries, distributaries and branches of the rivers as well as the major river systems of Bangladesh are presented in Section 2.7 and Section 2.8 respectivley.

# 2.1 Rivers of North West Region

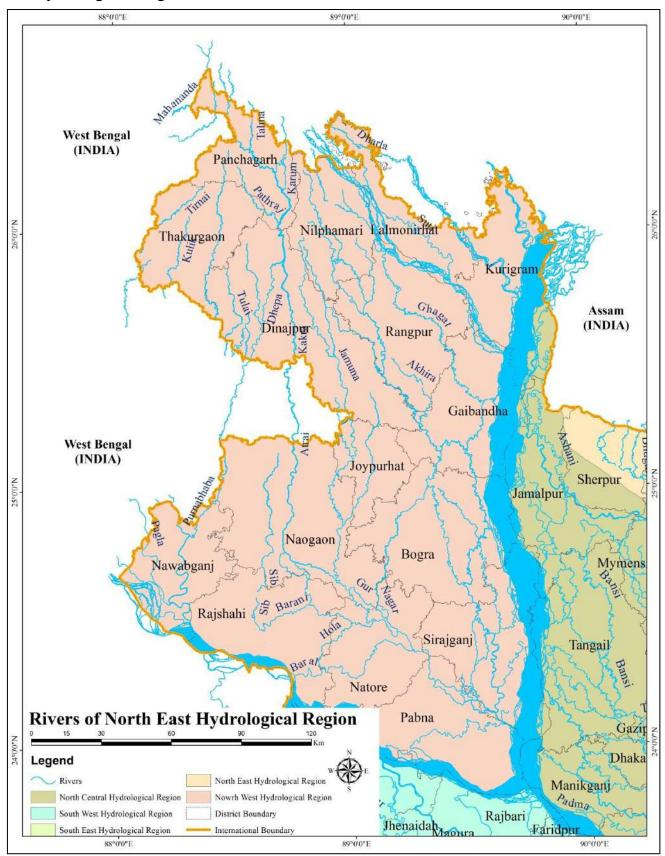


Figure 2.1 Rivers of North West Region

<b>BWDB Id</b>	River	Page Number
NW-1.	Akhira-Maccha	16
NW-2.	Atrai	17
NW-3.	Atrai (Dinajpur)	18
NW-4.	Atrai (Naogaon-Natore)*	18
NW-5.	Atrai (Pabna)	19
NW-6.	Alai	19
NW-7.	Alai Kumari (Burail)	20
NW-8.	Ichamati (Dinajpur)	20
NW-9.	Ichamati (Pabna)	21
NW-10.	Ichamati (Bogra)	21
NW-11.	Ichamati (Bogra-Sirajganj)	22
NW-12.	Iramati	22
NW-13.	Karatoya*	23
NW-14.	Karatoya (Nilphamari)	24
NW-15.	Kageshwari	25
NW-16.	Katakhali (Gaibandha)	25
NW-17.	Kala	26
NW-18.	Kalapani	26
NW-19.	Kaludaha	27
NW-20.	Kumlal-Nautara	27
NW-21.	Kurum	28
NW-22.	Kulik*	28
NW-23.	Khar Kharia-Tilai	29
NW-24.	Khalsadingi	29
NW-25.	Gadai	30
NW-26.	Gaveshwari	30
NW-27.	Ganges (Padma)*	31
NW-28.	Gangnai	32
NW-29.	Gidari	32
NW-30.	Girai	33
NW-31.	Guksi	33

# **Index of Rivers of North West Region**

<b>BWDB Id</b>	River	Page Number
NW-32.	Gobra	34
NW-33.	Gohala	34
NW-34.	Garaiya Khal	35
NW-35.	Ghaghat	35
NW-36.	Ghirnai	36
NW-37.	Ghoramara*	36
NW-38.	Chawai	37
NW-39.	Chiknai	37
NW-40.	Chikli	38
NW-41.	Ciri	38
NW-42.	Chhiri	39
NW-43.	Chungabhanga	39
NW-44.	Satnai	40
NW-45.	Choto Dhepa	40
NW-46.	Choto Jamuna	41
NW-47.	Choto Sinua	41
NW-48.	Tangon*	42
NW-49.	Dahuk*	43
NW-50.	Dhepa	44
NW-51.	Talma*	44
NW-52.	Teesta*	45
NW-53.	Teesta (Panchagarh)	46
NW-54.	Tirnai (Thakurgaon)	46
NW-55.	Tirnai (Panchagarh)	47
NW-56.	Tulshi Ganga	47
NW-57.	Dudhkumar*	48
NW-58.	Deonai-Charalkata-Jamuneshwari*	49
NW-59.	Dharla*	50
NW-60.	Dhaijan	50
NW-61.	Dhum	51
NW-62.	Narth	51
NW-63.	Nalshisa	52
NW-64.	Naleya	52

<b>BWDB Id</b>	River	Page Number
NW-65.	Nagar Upper*	53
NW-66.	Nagar Lower (Bogra-Natore)	53
NW-67.	Narode	54
NW-68.	Palimari	54
NW-69.	Pagla*	55
NW-70.	Patharghata	55
NW-71.	Pathraj	56
NW-72.	Punarbhaba*	56
NW-73.	Petki	57
NW-74.	Fakirni	57
NW-75.	Phulkumar	58
NW-76.	Brahmaputra-Jamuna*	59
NW-77.	Baral Upper (Baral-Nandakuja)	60
NW-78.	Baral Lower (Pabna)	60
NW-79.	Bangali	61
NW-80.	Badai	62
NW-81.	Barnai	62
NW-82.	Banni	63
NW-83.	Burail	63
NW-84.	Bullai	64
NW-85.	Burikhora	64
NW-86.	Buri Teesta*	65
NW-87.	Berong	65
NW-88.	Belan	66
NW-89.	Besani	66
NW-90.	Borka	67
NW-91.	Bhadai (Bogra)	67
NW-92.	Bhulli	68
NW-93.	Versha	68
NW-94.	Mahananda Upper (Panchagarh)*	69
NW-95.	Mahananda Lower (Nawabganj)	69
NW-96.	Maila	70
NW-97.	Maldaha	70
NW-98.	Musakhan	71
NW-99.	Monas	71

BWDB Id	River	Page Number
NW-100.	Jamuna (Panchagarh)	72
NW-101.	Ratnai (Lalmonirhat)	72
NW-102.	Ramchandi	73
NW-103.	Rakhasini-Tetulia (Tulai)*	73
NW-104.	Lenga	74
NW-105.	Lona	74
NW-106.	Shib	75
NW-107.	Sati-Sarnamati-Bhateshwari	75
NW-108.	Shemlajan	76
NW-109.	Shirmakhali Khal	76
NW-110.	Singimari	77
NW-111.	Sui	77
NW-112.	Sinua	78
NW-113.	Shoz	78
NW-114.	Harabati	79
NW-115.	Hura Sagor	79

AKHIRA-MACCHA RIVER; BWDB Id: NW-1 Non-tidal, Seasonal River						
OFFTAKE	OUTFALL	TRAVEL PATH	DESCRIPTION	DISCHARGE	<b>BWDB STATION</b>	
Hilly Area/ River/ Haor/ Baor/ Beel: Lowland Location: Mithapukur Upazila of Rangpur District	River/ Haor/ Baor/ Beel/Sea: Karatoya (Nilphamari) River Location: Ghoraghat Upazila of Dinajpur District	Mithapukur, Pirganj Upazila of Rangpur District; Sadullapur, Palashbari Upazila of Gaibandha District; Ghoraghat Upazila of Dinajpur District	<b>Width:</b> Lowest: 14 m Highest: 68 m Average: 26 m	<ul> <li>Flow Less Months: January-April</li> <li>Low Flow Months (Dry Season): N/A</li> <li>High Flow Months (Monsoon Season): July- September; Approx. flow: 168 cumec</li> <li>River Bank Overflow Due to Normal Flood: Yes</li> </ul>	•Waterlevel: N/A •Discharge: N/A •Sediment Discharge: N/A •Salinity: N/A •Water Quality: N/A •Cross-Section: N/A	
TRIBUTARY	DISTRIBUTARY	BRANCH	Nature:	105		
Х	X	X	Meandering; Flood flow slope 5 cm/km			

ATRAI RIVER; BWDB Id: NW-2 Non-tidal, Perennial River						
OFFTAKE	OUTFALL	TRAVEL PATH	DESCRIPTION	DISCHARGE	<b>BWDB STATION</b>	
Hilly Area/ River/ Haor/ Baor/ Beel: Karatoya River	<b>River/ Haor/ Baor/</b> Beel/Sea: Hura Sagor River	Dinajpur Sadar Upazila of Dinajpur District; Dhamoirhat, Patnitala, Mohadevpur, Manda, Atrai Upazila of Naogaon	<ul> <li>•Flow Less Months: N/A</li> <li>•Low Flow Months (Dry Season): February- April; Approx. flow: 3.59</li> </ul>	•Waterlevel: SW 143- Shamjhiaghat, 144-Chalkhariharpur 145-Mohadevpur, 146-Rasulpur, 147-Atrai Bridge, 147.5-Singra,		
<b>Location:</b> Dinajpur Sadar Upazila of Dinajpur District	<b>Location:</b> Shahjadpur Upazila of Sirajganj District	District;, Natore Sadar, Singra, Gurudaspur of Natore District; Chatmohar, Bhangura, Faridpur, Santhia Upazila of Pabna District; Shahjadpur Upazila of Sirajganj District	<b>Width:</b> Lowest: 127 m Highest: 285 m Average: 177 m	<ul> <li>cumec (April, SW 144- Chalkhariharpur)</li> <li>•High Flow Months (Monsoon Season): July-September; Approx. flow: 3110 cumec (September, SW 144-Chalkhariharpur)</li> </ul>	<ul> <li>148-Chanchkair,</li> <li>149-Astamanisha,</li> <li>149.1-Gumani Bridge,</li> <li>150-Dohakoladanga,</li> <li>151-Baghabari (NTWL)</li> <li><b>Discharge:</b> SW 144-</li> <li>Chalkhariharpur,</li> <li>145-Mohadevpur,</li> <li>147.5-Singra,</li> </ul>	
TRIBUTARY	DISTRIBUTARY	BRANCH		•River Bank Overflow	151-Baghabari (NTQ)	
Gadai, Chiknai, Choto Jamuna, Barnai, Baral Upper (Baral- Nandakuja)	Fakirni, Shib	Shirmakhali Khal, Atrai (Naogaon-Natore), Baral Lower (Pabna), Besani	Nature: Meandering; Flood flow slope 5 cm/km	<b>Due to Normal Flood:</b> Yes	•Sediment Discharge: N/A •Salinity: N/A •Water Quality: N/A •Cross-Section: N/A	

NTWL: Non-tidal water level TDWL: Tidal water level NTQ: Non-tidal discharge

ATRAI (DINAJPUR) RIVER; BWDB Id: NW-3 Non-tidal, Seasonal River								
OFFTAKE	OUTFALL	TRAVEL PATH	DESCRIPTION	DISCHARGE	<b>BWDB STATION</b>			
Hilly Area/ River/ Haor/ Baor/ Beel: Karatoya River	<b>River/ Haor/</b> <b>Baor/ Beel/Sea:</b> Karatoya River	Chirirbandar, Dinajpur Sadar	Length: 30 km Width:	•Flow Less Months: January-April •Low Flow Months (Dry Season): N/A	•Waterlevel: SW 143- Samjhiaghat (NTWL) •Discharge: N/A •Sediment Discharge: N/A			
<b>Location:</b> Dinajpur Sadar Upazila of Dinajpur District	<b>Location:</b> Dinajpur Sadar Upazila of Dinajpur District	Upazila of Dinajpur District	Lowest: 60 m Highest: 193 m Average: 96 m	<ul> <li>•High Flow Months</li> <li>(Monsoon Season): July-</li> </ul>	•Salinity: N/A •Water Quality: N/A •Cross-Section: N/A			
TRIBUTARY	DISTRIBUTARY	BRANCH	Nature:	<b>Due to Normal Flood:</b> Yes				
Gaveshwari	Х	Х	Meandering					
	ATRAI (NAOGAON-NATORE) RIVER; BWDB Id: NW-4 Transboundary, Non-tidal, Seasonal River							
OFFTAKE	OFFTAKE OUTFALL TRAVEL PATH DESCRIPTION			DISCHARGE	<b>BWDB STATION</b>			
Hilly Area/ River/ Haor/ Baor/ Beel:	River/ Haor/ Baor/ Beel/Sea:	Atrai Upazila of Naogaon District; Width:	Length: 35 km	•Flow Less Months: January-April	•Waterlevel: SW 147.5- Singra (NTWL) •Discharge: SW 147.5- Singra (NTQ) •Sediment Discharge: N/A •Salinity: N/A •Water Quality: N/A •Cross-Section: N/A			
Atrai River	Atrai River Atrai River Atrai		Width:	•Low Flow Months (Dry Season): N/A •High Flow Months				
<b>Location:</b> Atrai Upazila of Naogaon District	<b>Location:</b> Singra Upazila of Natore District	Singra Upazila of Natore District	Lowest: 50 m Highest: 138 m Average: 92 m	(Monsoon Season): July- September; Approx. flow: 673 cumec (August, SW 147.5-Singra)				
TRIBUTARY	DISTRIBUTARY	BRANCH	Nature	•River Bank Overflow				
Iramati, Nagar Lower (Bogra-Natore)	Х	Х	Nature: Meandering	Due to Normal Flood: Yes				

ATRAI (PABNA) RIVER; BWDB Id: NW-5 Non-tidal, Seasonal River								
OFFTAKE	OUTFALL TRAVEL PATH DE		DESCRIPTION	DISCHARGE	<b>BWDB STATION</b>			
Hilly Area/ River/ Haor/ Baor/ Beel:	River/ Haor/ Baor/ Beel/Sea:		Length: 47 km	•Flow Less Months: January-April •Low Flow Months (Dry	•Waterlevel: N/A •Discharge: N/A •Sediment Discharge:			
Ichamati (Pabna) River	Badai River	Bera, Santhia, Sujanagar Upazila	Width:	Season): N/A •High Flow Months	•Salinity: N/A			
<b>Location:</b> Santhia Upazila of Pabna District	<b>Location:</b> Bera Upazila of Pabna District	of Pabna District	Lowest: 28 m Highest: 58 m Average: 41 m	(Monsoon Season): July- September •River Bank Overflow	•Water Quality: N/A •Cross-Section: N/A			
TRIBUTARY	Distributary	BRANCH	Nature:	<b>Due to Normal Flood:</b> No				
x	Х	x Meandering		NO				
	ALAI RIVER; BWDB Id: NW-6 Non-tidal, Seasonal River							
OFFTAKE	FTAKE OUTFALL TRAVEL PATH DESCRIPTION		DESCRIPTION	DISCHARGE	<b>BWDB STATION</b>			
Hilly Area/ River/ Haor/ Baor/ Beel:	<b>River/ Haor/ Baor/</b> <b>Beel/Sea:</b> Katakhali (Gaibandha)	Gaibandha Sadar, Palashbari,	Length: 44 km	•Flow Less Months: January-April •Low Flow Months (Dry	•Waterlevel: N/A •Discharge: N/A •Sediment Discharge:			
Ghaghat River	River	Sughatta, Gobindaganj	Width:	Season): N/A •High Flow Months	N/A •Salinity: N/A			
<b>Location:</b> Gaibandha Sadar Upazila of Gaibandha District	<b>Location:</b> Gobindaganj Upazila of Gaibandha District	Upazila of Gaibandha District	Lowest: 30 m Highest: 50 m Average: 39 m	(Monsoon Season): July- September •River Bank Overflow Due to Normal Flood:	•Water Quality: N/A •Cross-Section: N/A			
TRIBUTARY	DISTRIBUTARY	BRANCH	<b>Nature:</b> Meandering; Flood	Yes				
x	Х	Х	flow slope 1 cm/km					

ALAI KUMARI (BURAIL) RIVER; BWDB Id: NW-7 Non-tidal, Seasonal River							
OFFTAKE	OUTFALL	TRAVEL PATH	DESCRIPTION	DISCHARGE	<b>BWDB STATION</b>		
Hilly Area/ River/ Haor/ Baor/ Beel:	River/ Haor/ Baor/ Beel/Sea:	Kaunia, Pirgachha,	Length: 26 km	•Flow Less Months: January-April •Low Flow Months (Dry	•Waterlevel: N/A •Discharge: N/A •Sediment Discharge: N/A •Salinity: N/A •Water Quality: N/A •Cross-Section: N/A		
Lowland	Ghaghat River	Mithapukur	<b>Width:</b> Lowest: 30 m Highest: 60 m Average: 45 m	Season): N/A			
<b>Location:</b> Pirgachha Upazila of Rangpur District	<b>Location:</b> Mithapukur Upazila of Rangpur District	Upazila of Rangpur District		•High Flow Months (Monsoon Season): July- September; Approx. flow: 54.10 cumec			
TRIBUTARY	Distributary	BRANCH	Nature:	•River Bank Overflow			
Х	X	Х	Meandering	<b>Due to Normal Flood:</b> Yes			
	ICHAMATI (DINAJPUR) RIVER; BWDB Id: NW-8 Non-tidal, Seasonal River						
OFFTAKE	OUTFALL	TRAVEL PATH	DESCRIPTION	DISCHARGE	<b>BWDB STATION</b>		
Hilly Area/ River/ Haor/ Baor/ Beel:	River/ Haor/ Baor/ Beel/Sea:		Length: 27 km	<ul> <li>Flow Less Months: January-April</li> <li>Low Flow Months (Dry Season): N/A</li> <li>High Flow Months (Monsoon Season): July- September; Approx. flow: 75 cumec</li> <li>River Bank Overflow</li> </ul>	•Waterlevel: SW 132- Monmothpur (NTWL) •Discharge: N/A •Sediment Discharge: N/A •Salinity: N/A •Water Quality: N/A •Cross-Section: N/A		
Lowland	Choto Jamuna River	Khansama, Chirirbandar Upazila of Dinajpur	Width: Lowest: 62 m Highest: 174 m Average: 112 m				
<b>Location:</b> Khansama Upazila	<b>Location:</b> Chirirbandar Upazila of Dinajpur	District					
of Dinajpur District	District						
of Dinajpur District <b>TRIBUTARY</b>	1 51	BRANCH	Nature:	•River Bank Overflow Due to Normal Flood: Yes			

ICHAMATI (PABNA) RIVER; BWDB Id: NW-9 Non-tidal, Seasonal River								
OFFTAKE	OUTFALL	TRAVEL PATH	DESCRIPTION	DISCHARGE	<b>BWDB STATION</b>			
Hilly Area/ River/ Haor/ Baor/ Beel: Ganges (Padma) River	<b>River/ Haor/ Baor/</b> <b>Beel/Sea:</b> Hura Sagor River	Pabna Sadar, Atgharia, Santhia,	Length: 44 km Width:	•Flow Less Months: December-January •Low Flow Months (Dry Season): N/A	•Waterlevel: SW 126- Pabna, 127-Ataikula (NTWL) •Discharge: N/A			
<b>Location:</b> Pabna Sadar Upazila of Pabna District	<b>Location:</b> Bera Upazila of Pabna District	Bera Upazila of Pabna District	of Lowest: 30 m	•High Flow Months (Monsoon Season): July- September; Approx. flow: 40 cumec •River Bank Overflow Due to Normal Flood:	•Sediment Discharge: N/A •Salinity: N/A •Water Quality: N/A •Cross-Section: N/A			
TRIBUTARY	DISTRIBUTARY	BRANCH	Nature: Meandering					
х	Atrai (Pabna)	Х		Yes				
	ICHAMATI (BOGRA) RIVER; BWDB Id: NW-10 Non-tidal, Seasonal River							
OFFTAKE	OFFTAKE OUTFALL TRAVEL PATH		DESCRIPTION	DISCHARGE	<b>BWDB STATION</b>			
Hilly Area/ River/ Haor/ Baor/ Beel:		Bogra Sadar, Gabtali, Sariakandi Upazila of Bogra District Highest	Length: 37 km	•Flow Less Months: January-April •Low Flow Months (Dry	•Waterlevel: SW 306- Gabtali (NTWL) •Discharge: N/A			
Lowland			Width:	Season): N/A; Approx. flow: 0.55 cumec	•Sediment Discharge: N/A •Salinity: N/A			
<b>Location:</b> Bogra Sadar Upazila of Bogra District	<b>Location:</b> Gabtali Upazila of Bogra District		Lowest: 30 m Highest: 50 m Average: 45 m	•High Flow Months (Monsoon Season): July- September •River Bank Overflow	•Water Quality: N/A •Cross-Section: N/A			
TRIBUTARY	DISTRIBUTARY	BRANCH	Nature:	Due to Normal Flood:				
X	Garaiya Khal	X	Meandering	Yes				

ICHAMATI (BOGRA-SIRAJGANJ) RIVER; BWDB Id: NW-11 Non-tidal, Seasonal River								
OFFTAKE	OUTFALL	TRAVEL PATH	DESCRIPTION	DISCHARGE	<b>BWDB STATION</b>			
Hilly Area/ River/ Haor/ Baor/ Beel:	River/ Haor/ Baor/ Beel/Sea:	Sariakandi, Dhunat Upazila of Bogra	Length: 74 km	•Flow Less Months: January-April •Low Flow Months (Dry	•Waterlevel: SW 324- Dhunat (NTWL) •Discharge: N/A			
Bangali River	Bangali River	District; Kazipur, Raiganj, Sirajganj	azipur, irajganj arkhandaWidth: Lowest: 35 mSJarkhandaHighest: 140 m(IAverage: 66 mS	Season): N/A	•Sediment Discharge: N/A •Salinity: N/A •Water Quality: N/A •Cross-Section: N/A			
<b>Location:</b> Sariakandi Upazila of Bogra District	<b>Location:</b> Raiganj Upazila of Sirajganj District	Sadar, Kamarkhanda Upazila of Sirajganj District		<ul> <li>High Flow Months (Monsoon Season): July- September</li> <li>River Bank Overflow</li> </ul>				
TRIBUTARY	DISTRIBUTARY	BRANCH	Nature:	<b>Due to Normal Flood:</b> Yes				
Monas	X	Х	Meandering; Flood flow slope 4 cm/km	105				
	IRAMATI RIVER; BWDB Id: NW-12							
			dal, Seasonal River					
OFFTAKE	OUTFALL	TRAVEL PATH	DESCRIPTION	DISCHARGE	<b>BWDB STATION</b>			
Hilly Area/	River/ Haor/	Dhupchanchia,	Length: 58 km	•Flow Less Months: January-April	•Waterlevel: N/A •Discharge: N/A			
<b>River/ Haor/</b> <b>Baor/ Beel:</b> Lowland	Atrai (Naogaon- Natore) River Adamdighi Upazila of Bogra District;	Adamdighi Upazila of Bogra District;	Adamdighi Upazila of Bogra District; Natore) River Natore) River Width:		•Low Flow Months (Dry Season): N/A •High Flow Months	•Sediment Discharge: N/A •Salinity: N/A		
<b>Location:</b> Dhupchanchia Upazila of Bogra District	<b>Location:</b> Atrai Upazila of Naogaon District	Upazila of Naogaon District	Lowest: 8 m Highest: 51 m Average: 26 m	<ul> <li>(Monsoon Season): July- September;</li> <li>•River Bank Overflow</li> <li>Due to Normal Flood:</li> </ul>	•Water Quality: N/A •Cross-Section: N/A			
TRIBUTARY	DISTRIBUTARY	BRANCH	Nature: Meandering	Yes				
Х	Х	х						

	KARATOYA RIVER; BWDB Id: NW-13 Transboundary, Non-tidal, Perennial River									
OFFTAKE	OUTFALL	TRAVEL PATH	DESCRIPTION	DISCHARGE	<b>BWDB STATION</b>					
Hilly Area/ River/ Haor/ Baor/ Beel: India	<b>River/ Haor/</b> <b>Baor/ Beel/Sea:</b> Atrai River	Tetulia, Panchagarh Sadar, Boda,	Length: 187 km	•Flow Less Months: N/A •Low Flow Months (Dry Season): February-April; Approx. flow: 2.36 cumec	•Waterlevel: SW 139- Bardeshwari, 140-Panchagarh, 141-Debiganj, 142-Khansama,					
		Debiganj Upazila of Panchagarh District;		(June, SW 142.1- Bhushirbandar)	142.1-Bhushirbandar, 143-Samjhiaghat (NTWL)					
<b>Location:</b> Tetulia Upazila of Panchagarh District	<b>Location:</b> Dinajpur Sadar Upazila of Dinajpur District	Birganj, Khansama, Kaharole, Dinajpur Sadar, Chirirbandar Upazila of Dinajpur District	Width: Lowest: 55 m Highest: 293 m Average: 135 m	•High Flow Months (Monsoon Season): July- September; Approx. flow: 4570 cumec (August, SW 142.1- Bhushirbandar) •River Bank Overflow	•Discharge: SW 139- Bardeshwari, 140-Panchagarh, 141-Debiganj, 142-Khansama, 142.1-Bhushirbandar (NTQ)					
TRIBUTARY	DISTRIBUTARY	BRANCH		Due to Normal Flood: Yes	•Sediment Discharge: N/A					
Chawai, Talma, Satnai, Ghoramara, Teesta (Panchagarh), Pathraj, Belan	Gaveshwari, Dhepa	Atrai (Dinajpur)	<b>Nature:</b> Meandering	105	•Salinity: N/A •Water Quality: N/A •Cross-Section: N/A					

	KARATOYA (NILPHAMARI) RIVER; BWDB Id: NW-14 Non-tidal, Perennial River									
OFFTAKE	OUTFALL	TRAVEL PATH	DESCRIPTION	DISCHARGE	<b>BWDB STATION</b>					
Hilly Area/ River/ Haor/ Baor/ Beel: Deonai- Charalkata-	<b>River/ Haor/</b> <b>Baor/ Beel/Sea:</b> Bangali River	Mithapukur, Pirganj Upazila of Rangpur District; Nawabganj, Ghoraghat Upazila of Dinajpur District;	Length: 122 km	•Flow Less Months: N/A •Low Flow Months (Dry Season): February-April	•Waterlevel: SW 62.5-Siraj, 63-Chalk Rahimpur, 64-Shibganj, 65-Bogra (NTWL)					
Jamuneshwari River		Palashbari,		•High Flow Months	•Discharge: SW 65-Bogra					
<b>Location:</b> Mithapukur Upazila of Rangpur District	<b>Location:</b> Sherpur Upazila of Bogra District	Gobindaganj Upazila of Gaibandha District; Shibganj, Bogra Sadar, Shajahanpur, Sherpur Upazila of Bogra District	<b>Width:</b> Lowest: 75 m Highest: 249 m Average: 144 m	(Monsoon Season): July- September; Approx. flow: 1630 cumec (October, SW 140-Panchagarh ) •River Bank Overflow	(NTQ) •Sediment Discharge: N/A •Salinity: N/A					
TRIBUTARY	DISTRIBUTARY	BRANCH		<b>Due to Normal Flood:</b> Yes	•Water Quality: N/A					
Ghirnai, Nalshisa, Akhira-Maccha, Gangnai	Katakhali (Gaibandha), Nagar Lower(Bogra- Natore), Bhadai (Bogra)	Maila	Nature: Meandering; Flood flow slope 10 cm/km		•Cross-Section: N/A					

	KAGESHWARI RIVER; BWDB Id: NW-15 Non-tidal, Seasonal River								
OFFTAKE	OUTFALL	TRAVEL PATH	DESCRIPTION	DISCHARGE	<b>BWDB STATION</b>				
Hilly Area/ River/ Haor/ Baor/ Beel:	River/ Haor/ Baor/ Beel/Sea:			•Waterlevel: N/A •Discharge: N/A					
Lowland (Gangbhanga Beel)	Brahmaputra- Jamuna River	Santhia, Bera Upazila of Pabna	Width: Lowest: 30 m	•Low Flow Months (Dry Season): N/A	•Sediment Discharge: N/A				
<b>Location:</b> Santhia Upazila of Pabna District	<b>Location:</b> Bera Upazila of Pabna District	District	Highest: 55 m Average: 40 m	•High Flow Months (Monsoon Season): July- September	•Salinity: N/A •Water Quality: N/A •Cross-Section: N/A				
TRIBUTARY	DISTRIBUTARY	BRANCH	Nature:	•River Bank Overflow Due to Normal Flood: Yes					
x	х	Х	Meandering	to Normal Flood: 1 es					
	KAT	``	ANDHA) RIVEI -tidal, Perennial Ri	R; BWDB Id: NW-16 ver					
OFFTAKE	OUTFALL	TRAVEL PATH	DESCRIPTION	DISCHARGE	<b>BWDB STATION</b>				
Hilly Area/ River/ Haor/ Baor/ Beel:	River/ Haor/ Baor/ Beel/Sea:		Length: 28 km	•Flow Less Months: N/A •Low Flow Months (Dry Season): February-April;	•Waterlevel: SW 62.5- Mahimaganj Rail Crossing (NTWL)				
Karatoya (Nilphamari) River	Bangali River	Gobindaganj, Sughatta Upazila	Width:	Approx. flow: 0.78 cumec (May, SW 155-Mahimaganj	•Discharge: SW 62.5- Mahimaganj Rail Crossing				
<b>Location:</b> Gobindaganj Upazila of Gaibandha District	<b>Location:</b> Gobindaganj Upazila of Gaibandha District	of Gaibandha District	Width: Lowest: 90 m Highest: 320 m Average: 175 m	Rail Cross) •High Flow Months (Monsoon Season): July- September; Approx. flow: 1150 cumec	(NTQ) •Sediment Discharge: N/A •Salinity: N/A •Water Quality: N/A				
TRIBUTARY	DISTRIBUTARY	BRANCH	Nature	(August, SW 155-Mahimaganj Rail Cross)	•Cross-Section: N/A				
Alai, Naleya	х	Х	Nature: Meandering	•River Bank Overflow Due to Normal Flood: Yes					

NTWL: Non-tidal water level TDWL: Tidal water level NTQ: Non-tidal discharge

KALA RIVER; BWDB Id: NW-17 Non-tidal, Seasonal River								
OFFTAKE	OUTFALL	TRAVEL PATH	DESCRIPTION	DISCHARGE	<b>BWDB STATION</b>			
Hilly Area/ River/ Haor/ Baor/ Beel:	River/ Haor/ Baor/ Beel/Sea:	Badarganj Upazila of	Length: 21 km	•Flow Less Months: January-April •Low Flow Months (Dry	•Waterlevel: N/A •Discharge: N/A •Sediment Discharge: N/A			
Ghirnai River	Ghirnai River	Rangpur District; Nawabganj,	Width:	Season): N/A •High Flow Months	•Salinity: N/A •Water Quality: N/A			
<b>Location:</b> Parbatipur Upazila of Dinajpur District	<b>Location:</b> Nawabganj Upazila of Dinajpur District	Parbatipur Upazila of Dinajpur District	Lowest: 25 m Highest: 85 m Average: 50 m	(Monsoon Season): July- September; Approx. flow: 60 cumec	•Cross-Section: N/A			
TRIBUTARY	DISTRIBUTARY	BRANCH	Nature:	•River Bank Overflow Due to Normal Flood: No				
Х	Х	Х	Meandering					
			RIVER; BWDB tidal, Seasonal Riv					
OFFTAKE	OUTFALL	TRAVEL PATH	DESCRIPTION	DISCHARGE	<b>BWDB STATION</b>			
Hilly Area/ River/ Haor/ Baor/ Beel: Lowland (Telian	River/ Haor/ Baor/ Beel/Sea:	Suchetta Urazila	Length: 33 km	•Flow Less Months: January-April •Low Flow Months (Dry	•Waterlevel: N/A •Discharge: N/A •Sediment Discharge: N/A			
Beel)	Bangali River	Sughatta Upazila of Gaibandha District	Width: Lowest: 40 m Highest: 51 m Average: 44 m	Season): N/A •High Flow Months	•Salinity: N/A •Water Quality: N/A			
<b>Location:</b> Sughatta Upazila of Gaibandha District	<b>Location:</b> Sughatta Upazila of Gaibandha District	District		<ul><li>(Monsoon Season): July-</li><li>September</li><li>•River Bank Overflow Due</li></ul>	•Cross-Section: N/A			
TRIBUTARY	DISTRIBUTARY	BRANCH	Nature:	to Normal Flood: No				
X	X	X	Meandering					

KALUDAHA RIVER; BWDB Id: NW-19 Non-tidal, Seasonal River								
OFFTAKE	OUTFALL	TRAVEL PATH	DESCRIPTION	DISCHARGE	<b>BWDB STATION</b>			
Hilly Area/ River/ Haor/ Baor/ Beel:	River/ Haor/ Baor/ Beel/Sea:	Poigoni	Length: 24 km	•Flow Less Months: January-April •Low Flow Months (Dry	•Waterlevel: N/A •Discharge: N/A •Sediment Discharge: N/A			
Bangali River	Gohala River	Raiganj, Ullahpara Uragila of	Width:	Season): N/A •High Flow Months	•Salinity: N/A •Water Quality: N/A			
<b>Location:</b> Raiganj Upazila of Sirajganj District	<b>Location:</b> Ullahpara Upazila of Sirajganj District	Upazila of Sirajganj District	Lowest: 40 m Highest: 50 m Average: 46 m	(Monsoon Season): July- September •River Bank Overflow Due	•Cross-Section: N/A			
TRIBUTARY	DISTRIBUTARY	BRANCH	Nature:	to Normal Flood: Yes				
Banni	Х	Х	Meandering					
	K	UMLAL-NAUTA Non-	ARA RIVER; BU tidal, Seasonal Riv					
OFFTAKE	OUTFALL	TRAVEL PATH	DESCRIPTION	DISCHARGE	<b>BWDB STATION</b>			
Hilly Area/ River/ Haor/ Baor/ Beel:	River/ Haor/ Baor/ Beel/Sea:	Dimla, Jaldhaka	Length: 25 km	•Flow Less Months: January-April •Low Flow Months (Dry	•Waterlevel: SW 328- Kamarpara (NTWL) •Discharge: N/A			
Lowland	Buri Teesta River	Upazila of Nilphamari	Width:	Season): N/A; Approx. flow: 3 cumec	•Sediment Discharge: N/A •Salinity: N/A			
<b>Location:</b> Dimla Upazila of Nilphamari District	<b>Location:</b> Dimla Upazila of Nilphamari District	District	Lowest: 13 m Highest: 51 m Average: 27 m	•High Flow Months (Monsoon Season): July- September;	•Water Quality: N/A •Cross-Section: N/A			
TRIBUTARY	DISTRIBUTARY	BRANCH	Nature:	Approx. flow: 60.50 cumec •River Bank Overflow Due				
Х	Х	Х	Meandering	to Normal Flood: No				

	KURUM RIVER; BWDB Id: NW-21 Non-tidal, Seasonal River									
OFFTAKE	OUTFALL	TRAVEL PATH	DESCRIPTION	DISCHARGE	<b>BWDB STATION</b>					
Hilly Area/ River/ Haor/ Baor/ Beel:	River/ Haor/ Baor/ Beel/Sea:	Panchagarh Sadar,	Length: 30 km	•Flow Less Months: N/A •Low Flow Months (Dry	•Waterlevel: N/A •Discharge: N/A					
India	Ghoramara River	Boda of Panchagarh	Width: Lowest: 15 m	Season): January-April; Approx. flow: 2 cumec	•Sediment Discharge: N/A •Salinity: N/A					
<b>Location:</b> Panchagarh Sadar of Panchagarh District	<b>Location:</b> Boda of Panchagarh District	District	Highest: 75 m Average: 45 m	•High Flow Months (Monsoon Season): July- September;	•Water Quality: N/A •Cross-Section: N/A					
TRIBUTARY	DISTRIBUTARY	BRANCH	Nature:	Approx. flow: 70 cumec •River Bank Overflow Due						
Jamuna (Panchagarh)	Х	Х	Meandering	to Normal Flood: No						
			RIVER; BWDB Id: lary, Non-tidal, Pereni		1					
OFFTAKE	OUTFALL	TRAVEL PATH	DESCRIPTION	DISCHARGE	<b>BWDB STATION</b>					
Hilly Area/ River/ Haor/ Baor/ Beel:	River/ Haor/ Baor/ Beel/Sea:	Baliadangi,	Length: 58 km	•Flow Less Months: N/A •Low Flow Months (Dry	•Waterlevel: SW 335- Bhutdangi (NTWL)					
Lowland	India	Thakurgaon Sadar, Ranisankail,	Width:	Season): December-March; Approx. flow: 1.60 cumec	•Discharge: SW 335- Bhutdangi (NTQ)					
<b>Location:</b> Baliadangi Upazila of Thakurgaon	<b>Location:</b> Haripur Upazila of Thakurgaon	Haripur Upazila of Thakurgaon District	Lowest: 20 m Highest: 150 m Average: 60 m	•High Flow Months (Monsoon Season): July- September;	•Sediment Discharge: N/A •Salinity: N/A •Water Quality: N/A					
District	District			Approx. flow: 115 cumec	•Cross-Section: N/A					
TRIBUTARY	DISTRIBUTARY	BRANCH	Nature:	•River Bank Overflow Due to Normal Flood: Yes						
Х	Х	х	Meandering							

KHAR KHARIA-TILAI RIVER; BWDB Id: NW-23 Non-tidal, Seasonal River									
OFFTAKE	OUTFALL	TRAVEL PATH	DESCRIPTION	DISCHARGE	<b>BWDB STATION</b>				
Hilly Area/ River/ Haor/ Baor/ Beel:	<b>River/ Haor/</b> <b>Baor/ Beel/Sea:</b> Choto Jamuna	Nilphamari Sadar, Saidpur Upazila of	Length: 70 km	•Flow Less Months: January-April •Low Flow Months (Dry	•Waterlevel: SW 156A- Kundal (NTWL) •Discharge: SW 156A-				
Lowland (Chaora Beel)	River	Nilphamari District;	Width:	Season): N/A	Kundal (NTQ)				
<b>Location:</b> Nilphamari Sadar Upazila of Nilphamari District	<b>Location:</b> Phulbari Upazila of Dinajpur District	Niphanian District,Width:Parbatipur, PhulbariLowest: 14 mUpazila of DinajpurHighest: 26 mDistrictAverage: 18 m		•High Flow Months (Monsoon Season): July- September; Approx. flow: 75 cumec	•Sediment Discharge: N/A •Salinity: N/A •Water Quality: N/A				
TRIBUTARY	DISTRIBUTARY	BRANCH	Nature:	•River Bank Overflow Due to Normal Flood:	•Cross-Section: N/A				
х	X	x Meandering		Yes					
	K	KHALSADINGI RIV Non-tidal,	VER; BWDB Id: Seasonal River	NW-24					
OFFTAKE	OUTFALL	TRAVEL PATH	DESCRIPTION	DISCHARGE	<b>BWDB STATION</b>				
Hilly Area/ River/ Haor/ Baor/ Beel:	River/ Haor/ Baor/ Beel/Sea:	<b>D</b> I II II I	Length: 51 km	•Flow Less Months: January-April	•Waterlevel: N/A •Discharge: N/A				
Lowland	Chiknai River	Bagha Upazila of Sunamganj District; Lalpur, Baraigram	Width:	•Low Flow Months (Dry Season): N/A •High Flow Months	•Sediment Discharge: N/A •Salinity: N/A				
<b>Location:</b> Bagha Upazila of Sunamganj District	<b>Location:</b> Baraigram Upazila of Natore District	Upazila of Natore District	Lowest: 21 m Highest: 41 m Average: 30 m	<ul> <li>High Flow Months <ul> <li>(Monsoon Season): July-</li> <li>September</li> <li>River Bank Overflow</li> </ul> </li> <li>Due to Normal Flood:</li> </ul>	•Sainity: N/A •Water Quality: N/A •Cross-Section: N/A				
TRIBUTARY	DISTRIBUTARY	BRANCH	Nature:	No					
x	Х	Х	Meandering						

	GADAI RIVER; BWDB Id: NW-25 Non-tidal, Seasonal River									
OFFTAKE	OUTFALL	TRAVEL PATH	DESCRIPTION	DISCHARGE	<b>BWDB STATION</b>					
Hilly Area/ River/ Haor/ Baor/ Beel: Musakhan River	<b>River/ Haor/</b> <b>Baor/ Beel/Sea:</b> Atrai River	Natore Sadar,	Length: 26 km Width:	•Flow Less Months: January-April •Low Flow Months (Dry Season): N/A •High Flow Months	•Waterlevel: N/A •Discharge: N/A •Sediment Discharge: N/A •Salinity: N/A					
<b>Location:</b> Natore Sadar Upazila of Natore District	<b>Location:</b> Singra Upazila of Natore District	Singra Upazila of Natore District	Lowest: 13 m Highest: 21 m Average: 17 m	Lowest: 13 m Highest: 21 m (Monsoon Season): July- September	•Water Quality: N/A •Cross-Section: N/A					
TRIBUTARY	DISTRIBUTARY	BRANCH	Nature:							
X	Х	Х	Meandering							
			ARI RIVER; BWD on-tidal, Seasonal Rive							
OFFTAKE	OUTFALL	TRAVEL PATH	DESCRIPTION	DISCHARGE	<b>BWDB STATION</b>					
Hilly Area/ River/ Haor/	River/ Haor/ Baor/ Beel/Sea:		Length: 25 km	•Flow Less Months: January-April •Low Flow Months (Dry	•Waterlevel: N/A •Discharge: N/A •Sediment Discharge:					
<b>Baor/ Beel:</b> Karatoya River	Atrai (Dinajpur) River	Dinajpur Sadar, Kaharole Upazila	Width:	Season): N/A	N/A					
<b>Location:</b> Dinajpur Sadar Upazila of Dinajpur District	<b>Location:</b> Dinajpur Sadar Upazila of Dinajpur District	of Dinajpur District	Lowest: 15 m Highest: 38 m Average: 27 m	<ul> <li>High Flow Months (Monsoon Season): July- September; Approx. flow: 24 cumec </li> <li>River Bank Overflow Due</li> </ul>	•Salinity: N/A •Water Quality: N/A •Cross-Section: N/A					
TRIBUTARY	DISTRIBUTARY	BRANCH	Nature:	to Normal Flood: Yes						
X	Х	X	Meandering							

	GANGES (PADMA) RIVER; BWDB Id: NW-27 Transboundary, Non-tidal, Perennial River							
OFFTAKE	OUTFALL	TRAVEL PATH	DESCRIPTION	DISCHARGE	<b>BWDB STATION</b>			
Hilly Area/ River/ Haor/ Baor/ Beel: India	<b>River/ Haor/ Baor/ Beel/Sea:</b> Padma River	Shibganj, Nawabganj Sadar Upazila of Chapainawabganj District; Godagari, Paba, Charghat, Bagha Upazila of Rajshahi District; Daulatpur, Bheramara, Mirpur, Kushtia Sadar,	Length: 230 km	<ul> <li>Flow Less Months: N/A</li> <li>Low Flow Months (Dry Season): February-April; Approx. flow: 530 cumec</li> <li>High Flow Months (Monsoon Season): July-</li> </ul>	•Waterlevel: SW 88-Rampur Bowalia, 89-Sharda, 89.5-Golapnagar, 89.9L-Pakshi Transit, 90-Hardinge Bridge, 91-Talbaria, 91.1-Shengram, 91.7L-Teota,			
<b>Location:</b> Shibganj Upazila of Chapainawabganj District	<b>Location:</b> Goalandaghat Upazila of Rajbari District	Kumarkhali Upazila of Kushtia District; Lalpur Upazila of Natore District; Ishwardi, Pabna Sadar, Sujanagar Upazila of Pabna District; Pangsha, Rajbari Sadar, Goalandaghat Upazila of Rajbari District	<b>Width:</b> Lowest: 1.3 km Highest: 14 km Average: 5 km	<ul> <li>September;</li> <li>Approx. flow: 70868</li> <li>cumec</li> <li>River Bank Overflow</li> <li>Due to Normal Flood:</li> <li>Yes</li> </ul>	<ul> <li>91.7R-Urakanda (NTWL)</li> <li>•Discharge: SW 89.9L- Pakshi Transit,</li> <li>90-Hardinge Bridge (NTQ)</li> <li>•Sediment Discharge: SW</li> <li>90-Hardinge Bridge, 91.9L- Baroria</li> </ul>			
TRIBUTARY	DISTRIBUTARY	BRANCH			•Salinity: N/A			
Mahananda Lower (Nawabganj)	Baral Upper (Baral- Nandakuja), Mathabhanga, Garai, Ichamati (Pabna), Badai, Chandana-Barasia	х	<b>Nature:</b> Braided		•Water Quality: SW 88- Rajshahi, 90-Hardinge Bridge •Cross-Section: G 22			

NTWL: Non-tidal water level TDWL: Tidal water level NTQ: Non-tidal discharge

GANGNAI RIVER; BWDB Id: NW-28 Non-tidal, Seasonal River								
OFFTAKE	OUTFALL	TRAVEL PATH	DESCRIPTION	DISCHARGE	<b>BWDB STATION</b>			
Hilly Area/ River/ Haor/ Baor/ Beel:	River/ Haor/ Baor/ Beel/Sea:	Gobindaganj	Length: 31 km	•Flow Less Months: January-April	•Waterlevel: N/A •Discharge: N/A			
Lowland	Karatoya (Nilphamari) River	Upazila of Gaibandha District;	Width: Lowest: 10 m	•Low Flow Months (Dry Season): N/A	•Sediment Discharge: N/A			
<b>Location:</b> Gobindaganj Upazila of Gaibandha District	<b>Location:</b> Shibganj Upazila of Bogra District	Shibganj Upazila of Bogra District	Highest: 40 m Average: 35 m	•High Flow Months (Monsoon Season): July- September;	•Salinity: N/A •Water Quality: N/A •Cross-Section: N/A			
TRIBUTARY	DISTRIBUTARY	BRANCH	Nature:	Approx. flow: 15 cumec •River Bank Overflow				
Х	X	Х	Meandering	<b>Due to Normal Flood:</b> Yes				
			C <b>R; BWDB Id: NW</b> Il, Seasonal River	-29				
OFFTAKE	OUTFALL	TRAVEL PATH	DESCRIPTION	DISCHARGE	<b>BWDB STATION</b>			
Hilly Area/ River/ Haor/ Baor/ Beel:	River/ Haor/ Baor/ Beel/Sea:	Aditmari,	Length: 10 km	•Flow Less Months: January-April	•Waterlevel: N/A •Discharge: N/A			
India	Dharla River	Lalmonirhat Sadar	Width:	•Low Flow Months (Dry Season): N/A	•Sediment Discharge: N/A			
<b>Location:</b> Aditmari Upazila of Lalmonirhat District	<b>Location:</b> Lalmonirhat Sadar Upazila of Lalmonirhat District	Lalmonirhat District	Lalmonirhat Lowest: 29 m	<ul> <li>High Flow Months (Monsoon Season): July- September •River Bank Overflow </li> </ul>	•Salinity: N/A •Water Quality: N/A •Cross-Section: N/A			
TRIBUTARY	DISTRIBUTARY	BRANCH	Nature:	<b>Due to Normal Flood:</b> Yes				
x	х	х	Meandering	1 05				

GIRAI RIVER; BWDB Id: NW-30 Non-tidal, Seasonal River								
OFFTAKE	OUTFALL	TRAVEL PATH	DESCRIPTION	DISCHARGE	<b>BWDB STATION</b>			
Hilly Area/ River/ Haor/ Baor/ Beel:	River/ Haor/ Baor/ Beel/Sea:		Length: 56 km	•Flow Less Months: January- April	•Waterlevel: N/A •Discharge: N/A			
Lowland (Borodam Beel)	Brahmaputra- Jamuna River	Nageshwari, Kurigram Sadar	Width:	•Low Flow Months (Dry Season): N/A	•Sediment Discharge: N/A			
<b>Location:</b> Nageshwari Upazila of Kurigram District	<b>Location:</b> Kurigram Sadar Upazila of Kurigram District	Upazila of Kurigram District	Lowest: 50 m Highest: 80 m Average: 60 m	<ul> <li>High Flow Months (Monsoon Season): July-September</li> <li>River Bank Overflow Due to Normal Flood: No</li> </ul>	•Salinity: N/A •Water Quality: N/A •Cross-Section: N/A			
TRIBUTARY	DISTRIBUTARY	BRANCH	Nature:					
Х	X	X	Meandering					
			VER; BWDB Id: 1 idal, Seasonal River					
OFFTAKE	OUTFALL	TRAVEL PATH	DESCRIPTION	DISCHARGE	<b>BWDB STATION</b>			
Hilly Area/ River/ Haor/ Baor/ Beel:	River/ Haor/ Baor/ Beel/Sea:	Dhamoirhat,	Length: 36 km	•Flow Less Months: January- April	•Waterlevel: N/A •Discharge: N/A			
India	Choto Jamuna River	Patnitala Upazila	Width:	•Low Flow Months (Dry Season): N/A	•Sediment Discharge: N/A			
<b>Location:</b> Dhamoirhat Upazila of Naogaon District	<b>Location:</b> Patnitala Upazila of Naogaon District	of Naogaon District	Lowest: 8 m Highest: 18 m Average: 13 m	<ul> <li>High Flow Months (Monsoon Season): July-September</li> <li>River Bank Overflow Due to</li> </ul>	•Salinity: N/A •Water Quality: N/A •Cross-Section: N/A			
TRIBUTARY	DISTRIBUTARY	BRANCH	Nature:	Normal Flood: Yes				
X	х	Х	Meandering					

	GOBRA RIVER; BWDB Id: NW-32 Non-tidal, Seasonal River								
OFFTAKE	OUTFALL	TRAVEL PATH	DESCRIPTION	DISCHARGE	<b>BWDB STATION</b>				
Hilly Area/ River/ Haor/ Baor/ Beel:	River/ Haor/ Baor/ Beel/Sea:		Length: 8 km	•Flow Less Months: January-April	•Waterlevel: N/A •Discharge: N/A				
Lowland	Berong River	Tetulia Upazila of Panchagarh	Width:	•Low Flow Months (Dry Season): N/A	•Sediment Discharge: N/A •Salinity: N/A				
<b>Location:</b> Tetulia Upazila of Panchagarh District	<b>Location:</b> Tetulia Upazila of Panchagarh District	District	Lowest: 20 m Highest: 90 m Average: 50 m	•High Flow Months (Monsoon Season): July- September •River Bank Overflow	•Water Quality: N/A •Cross-Section: N/A				
TRIBUTARY	DISTRIBUTARY	BRANCH		Due to Normal Flood: No					
x	Х	Х	Meandering						
			IVER; BWDB Id: idal, Seasonal River						
OFFTAKE	OUTFALL	TRAVEL PATH	DESCRIPTION	DISCHARGE	<b>BWDB STATION</b>				
Hilly Area/ River/ Haor/ Baor/ Beel:	River/ Haor/ Baor/ Beel/Sea:	Faridpur Upazila	Length: 28 km	•Flow Less Months: January-April	•Waterlevel: N/A •Discharge: N/A				
Banni River	Hura Sagor River	of Pabna District; Ullahpara,	Width:	•Low Flow Months (Dry Season): N/A	•Sediment Discharge: N/A •Salinity: N/A				
<b>Location:</b> Ullahpara Upazila of Sirajganj District	<b>Location:</b> Shahjadpur Upazila of Sirajganj District	Shahjadpur Upazila of Sirajganj District	Lowest: 44 m Highest: 181 m	<ul> <li>High Flow Months (Monsoon Season): July- September •River Bank Overflow </li> </ul>	•Water Quality: N/A •Cross-Section: N/A				
TRIBUTARY	DISTRIBUTARY	BRANCH	Nature:	<b>Due to Normal Flood:</b> No					
Kaludaha	х	Х	Meandering, Flood flow slope 0.05 cm/km						

	GARAIYA KHAL RIVER; BWDB Id: NW-34 Non-tidal, Perennial River								
OFFTAKE	OUTFALL	TRAVEL PATH	DESCRIPTION	DISCHARGE	<b>BWDB STATION</b>				
Hilly Area/ River/ Haor/ Baor/ Beel: Ichamati (Bogra) River	<b>River/ Haor/</b> <b>Baor/ Beel/Sea:</b> Bangali River	Gabtali, Bogra Sadar, Dhunat Upazila of	Length: 29 km Width: Lowest: 30 m	•Flow Less Months: N/A •Low Flow Months (Dry Season): February-April •High Flow Months	•Waterlevel: N/A •Discharge: N/A •Sediment Discharge: N/A •Salinity: N/A				
<b>Location:</b> Gabtali Upazila of Bogra District	<b>Location:</b> Dhunat Upazila of Bogra District	Bogra District	Highest: 60 m Average: 50 m	(Monsoon Season): July- September •River Bank Overflow	•Water Quality: N/A •Cross-Section: N/A				
TRIBUTARY	DISTRIBUTARY	BRANCH	Nature:	<b>Due to Normal Flood:</b> No					
X	Х	Х	Meandering						
			IVER; BWDB Ic dal, Seasonal River						
OFFTAKE	OUTFALL	TRAVEL PATH	DESCRIPTION	DISCHARGE	<b>BWDB STATION</b>				
Hilly Area/ River/ Haor/ Baor/ Beel:	River/ Haor/ Baor/ Beel/Sea:	Jaldhaka of Nilphamari District;	Length: 192 km	•Flow Less Months: N/A •Low Flow Months (Dry	•Waterlevel: SW 96A- Jaforganj Road Crossing,				
Teesta River	Brahmaputra- Jamuna River	Gangachhara, Rangpur Sadar, Mithapukur,	Width:	Season): February-April; Approx. flow: 0.99 cumec (February, SW 97-	96-Islampur, 96.5-Mirjapur, 97-Gaibandha (NTWL) •Discharge: SW 96A-				
<b>Location:</b> Jaldhaka Upazila of Nilphamari District	<b>Location:</b> Phulchhari Upazila of Gaibandha District	Pirgachha of Rangpur District; Sadullapur, Gaibandha Sadar, Phulchhari of Gaibandha District	Lowest: 20 m Highest: 100 m Average: 65 m	Gaibandha) •High Flow Months (Monsoon Season): July- September; Approx. flow: 241 cumec (July, SW 97-	Jaforganj Road Crossing, 97-Gaibandha (NTQ) •Sediment Discharge: N/A •Salinity: N/A •Water Quality: N/A				
TRIBUTARY	DISTRIBUTARY	BRANCH	<b>Nature:</b> Meandering,	Gaibandha) •River Bank Overflow	•Cross-Section: RMGHT # 1-19				
Alai Kumari (Burail), Lenga	Alai	Х	Flood flow slope 8 cm/km	Due to Normal Flood: Yes					

	GHIRNAI RIVER; BWDB Id: NW-36 Non-tidal, Seasonal River									
OFFTAKE	OUTFALL	TRAVEL PATH	DESCRIPTION	DISCHARGE	<b>BWDB STATION</b>					
Hilly Area/ River/ Haor/ Baor/ Beel:	<b>River/ Haor/ Baor/</b> Beel/Sea: Karatoya	Saidpur Upazila of Nilphamari District; Badarganj,	Length: 76 km	•Flow Less Months: January-April •Low Flow Months	•Waterlevel: N/A •Discharge: N/A •Sediment Discharge:					
Lowland	(Nilphamari) River	Mithapukur Upazila of	Width:	(Dry Season): N/A	N/A					
<b>Location:</b> Saidpur Upazila of Nilphamari District	<b>Location:</b> Nawabganj Upazila of Dinajpur District	Rangpur District; Parbatipur, Nawabganj Upazila of Dinajpur District	Lowest: 5 m Highest: 50 m Average: 30 m	<ul> <li>High Flow Months (Monsoon Season): July-September </li> <li>River Bank Overflow</li> </ul>	•Salinity: N/A •Water Quality: N/A •Cross-Section: N/A					
TRIBUTARY	DISTRIBUTARY	BRANCH	<b>Nature:</b> Meandering; Flood	<b>Due to Normal Flood:</b> Yes						
Х	Х	Kala	flow slope 20 cm/km	105						
			IVER; BWDB Id: 1 Non-tidal, Seasonal Ri							
OFFTAKE	OUTFALL	TRAVEL PATH	DESCRIPTION	DISCHARGE	<b>BWDB STATION</b>					
Hilly Area/ River/	River/ Haor/ Baor/		Length: 23 km	•Flow Less Months:	•Waterlevel: SW 305-					
Haor/ Baor/ Beel: India	Beel/Sea: Karatoya River	Panchagarh Sadar,	Width:	<ul> <li>January-April</li> <li>Low Flow Months</li> <li>(Dry Season): N/A</li> </ul>	Chatirghat, 305.5- Ghoramaraghat (NTWL) •Discharge: SW 305.5-					
<b>Location:</b> Panchagarh Sadar Upazila of Panchagarh District	<b>Location:</b> Boda Upazila of Panchagarh District	Boda Upazila of Panchagarh District	Lowest: 32 m Highest: 122 m Average: 65 m	•High Flow Months (Monsoon Season): July-September •River Bank Overflow	•Sediment Discharge: N/A •Salinity: N/A					
TRIBUTARY	DISTRIBUTARY	BRANCH	Nature:	Due to Normal Flood:	•Water Quality: N/A					
Kurum, Sui	х	Х	Meandering	No	•Cross-Section: N/A					

CHAWAI RIVER; BWDB Id: NW-38 Non-tidal, Perennial River								
OFFTAKE	OUTFALL	TRAVEL PATH	DESCRIPTION	DISCHARGE	<b>BWDB STATION</b>			
Hilly Area/ River/ Haor/ Baor/ Beel:	River/ Haor/ Baor/ Beel/Sea:		Length: 27 km	•Flow Less Months: N/A •Low Flow Months (Dry	•Waterlevel: N/A •Discharge: N/A			
India	Karatoya River	Panchagarh Sadar	Width:	Season): February-April •High Flow Months	•Sediment Discharge: N/A			
<b>Location:</b> Panchagarh Sadar Upazila of Panchagarh District	<b>Location:</b> Panchagarh Sadar Upazila of Panchagarh District	Upazila of Panchagarh District	Lowest: 50 m Highest: 110 m Average: 70 m	(Monsoon Season): July- September •River Bank Overflow Due to Normal Flood: No	•Salinity: N/A •Water Quality: N/A •Cross-Section: N/A			
TRIBUTARY	DISTRIBUTARY	BRANCH	Nature:					
Borka	Х	Х	Meandering					
			ER; BWDB Id: N Il, Seasonal River	IW-39				
OFFTAKE	OUTFALL	TRAVEL PATH	DESCRIPTION	DISCHARGE	<b>BWDB STATION</b>			
Hilly Area/ River/ Haor/ Baor/ Beel:	River/ Haor/ Baor/ Beel/Sea:	Baraigram Upazila of Natore District;	Length: 57 km	•Flow Less Months: January-April	•Waterlevel: N/A •Discharge: N/A			
Khalsadingi River	Atrai River	Chatmohar, Atgharia, Santhia, Faridpur	Width:	•Low Flow Months (Dry Season): N/A	•Sediment Discharge: N/A			
<b>Location:</b> Baraigram Upazila of Natore District	<b>Location:</b> Faridpur Upazila of Pabna District	Upazila of Pabna District	Lowest: 30 m Highest: 94 m Average: 51 m	•High Flow Months (Monsoon Season): July- September	•Salinity: N/A •Water Quality: N/A •Cross-Section: N/A			
TRIBUTARY	DISTRIBUTARY	BRANCH		•River Bank Overflow				
	DISTRIDUTARI	DIVITION	Nature:	<b>Due to Normal Flood:</b> No				

CHIKLI RIVER; BWDB Id: NW-40 Non-tidal, Seasonal River								
OFFTAKE	OUTFALL	TRAVEL PATH	DESCRIPTION	DISCHARGE	<b>BWDB STATION</b>			
Hilly Area/ River/ Haor/ Baor/ Beel:	<b>River/ Haor/ Baor/</b> <b>Beel/Sea:</b> Deonai-Charalkata-	Nilphamari Sadar, Saidpur, Upazila of	Length: 43 km	•Flow Less Months: January-April •Low Flow Months	•Waterlevel: SW 44- Duhuli, 44.1-Nijbari Road Crossing (NTWL)			
Burikhora River	Jamuneshwari River	Nilphamari	Width:	(Dry Season): N/A	•Discharge: SW 44.1-			
<b>Location:</b> Nilphamari Sadar Upazila of Nilphamari District	<b>Location:</b> Badarganj Upazila of Rangpur District	District; Taraganj, Badarganj Upazila of Rangpur District	Lowest: 40 m Highest: 170 m Average: 120 m	Highest: 170 m(Monsoon Season):Average: 120 mJuly-September	(Monsoon Season): July-September •River Bank Overflow	Nijbari Road Crossing (NTQ) •Sediment Discharge: N/A		
TRIBUTARY	DISTRIBUTARY	BRANCH	Nature:	<b>Due to Normal Flood:</b> Yes	•Salinity: N/A •Water Quality: N/A			
Х	Х	Х	Meandering, Flood flow slope 27 cm/km	105	•Cross-Section: N/A			
			R; BWDB Id: NW- lal, Seasonal River	41				
OFFTAKE	OUTFALL	TRAVEL PATH	DESCRIPTION	DISCHARGE	<b>BWDB STATION</b>			
Hilly Area/ River/ Haor/ Baor/ Beel:	River/ Haor/ Baor/ Beel/Sea:	Birampur of	Length: 38 km	•Flow Less Months: January-April	•Waterlevel: N/A •Discharge: N/A			
Lowland	Choto Jamuna River	Dinajpur District; Joypurhat Sadar of	Width:	•Low Flow Months (Dry Season): N/A	•Sediment Discharge: N/A			
<b>Location:</b> Birampur Upazila of Dinajpur District	<b>Location:</b> Dhamoirhat Upazila of Naogaon District	Joypurhat Sadar of Joypurhat District; Dhamoirhat of Naogaon District	Lowest: 30 m Highest: 70 m Average: 50 m	•High Flow Months (Monsoon Season): July-September •River Bank Overflow	•Salinity: N/A •Water Quality: N/A •Cross-Section: N/A			
TRIBUTARY	DISTRIBUTARY	BRANCH	Nature:	<b>Due to Normal Flood:</b> Yes				
X	Х	Х	Meandering					

CHHIRI RIVER; BWDB Id: NW-42 Non-tidal, Seasonal River									
OFFTAKE	OUTFALL	TRAVEL PATH	DESCRIPTION	DISCHARGE	<b>BWDB STATION</b>				
Hilly Area/ River/	River/ Haor/ Baor/		Length: 22 km	•Flow Less Months: January-April	•Waterlevel: N/A •Discharge: N/A				
Haor/ Baor/ Beel: Choto Jamuna River	<b>Beel/Sea:</b> Tulshi Ganga River	Joypurhat Sadar, Akkelpur Upazila	Width:	•Low Flow Months (Dry Season): N/A	•Sediment Discharge: N/A				
<b>Location:</b> Joypurhat Sadar Upazila of Joypurhat District	<b>Location:</b> Akkelpur Upazila of Joypurhat District	of Joypurhat District	Lowest: 13 m Highest: 41 m Average: 25 m	<ul> <li>High Flow Months (Monsoon Season): July- September</li> <li>River Bank Overflow</li> <li>Due to Normal Flood: Yes</li> </ul>	•Salinity: N/A •Water Quality: N/A •Cross-Section: N/A				
TRIBUTARY	DISTRIBUTARY	BRANCH	Nature:						
Х	х	Х	Meandering						
	CH	IUNGABHANGA Non-tida	RIVER; BWDB I, Seasonal River	Id: NW-43	1				
OFFTAKE	OUTFALL	TRAVEL PATH	DESCRIPTION	DISCHARGE	<b>BWDB STATION</b>				
Hilly Area/ River/ Haor/ Baor/ Beel:	River/ Haor/ Baor/ Beel/Sea:		Length: 12 km	•Flow Less Months: January-April	•Waterlevel: N/A •Discharge: N/A				
Lowland	Deonai-Charalkata- Jamuneshwari River	Domar Upazila of Nilphamari District	Width:	•Low Flow Months (Dry Season): N/A	•Sediment Discharge: N/A				
<b>Location:</b> Domar Upazila of Nilphamari District	<b>Location:</b> Domar Upazila of Nilphamari District		Lowest: 12 m Highest: 26 m Average: 19 m	•High Flow Months (Monsoon Season): July- September	•Salinity: N/A •Water Quality: N/A •Cross-Section: N/A				
TRIBUTARY	DISTRIBUTARY	BRANCH	Nature:	•River Bank Overflow Due to Normal Flood:					
X	X	Х	Meandering	Yes					

SATNAI RIVER; BWDB Id: NW-44 Non-tidal, Seasonal River								
OFFTAKE	OUTFALL	TRAVEL PATH	DESCRIPTION	DISCHARGE	<b>BWDB STATION</b>			
Hilly Area/ River/ Haor/ Baor/ Beel:	River/ Haor/ Baor/ Beel/Sea:		Length: 12 km	•Flow Less Months: January-April	•Waterlevel: N/A •Discharge: N/A			
Lowland (Magura Beel)	Karatoya River	Debiganj Upazila of Panchagarh	Width:	•Low Flow Months (Dry Season): N/A •High Flow Months	•Sediment Discharge: N/A •Salinity: N/A			
<b>Location:</b> Debiganj Upazila of Panchagarh District	<b>Location:</b> Debiganj Upazila of Panchagarh District	District	Lowest: 15 m Highest: 50 m Average: 25 m	<ul> <li>High Flow Months (Monsoon Season): July- September •River Bank Overflow </li> </ul>	•Sannty: N/A •Water Quality: N/A •Cross-Section: N/A			
TRIBUTARY	DISTRIBUTARY	BRANCH	Nature:Due to Normal Flood:No					
Х	Х	Х	Meandering					
			RIVER; BWDB Ic dal, Seasonal River	l: NW-45				
OFFTAKE	OUTFALL	TRAVEL PATH	DESCRIPTION	DISCHARGE	<b>BWDB STATION</b>			
Hilly Area/ River/	River/ Haor/ Baor/	Thakurgaon	Length: 48 km	•Flow Less Months: January-April	•Waterlevel: N/A •Discharge: N/A			
Haor/ Baor/ Beel: Lowland	Beel/Sea: Dhepa River	Sadar Upazila of Thakurgaon	Width:	•Low Flow Months (Dry Season): N/A	•Sediment Discharge: N/A			
<b>Location:</b> Thakurgaon Sadar Upazila of Thakurgaon District	<b>Location:</b> Birganj Upazila of Dinajpur District	District; Birganj Upazila of Dinajpur District	Lowest: 30 m Highest: 65 m Average: 50 m	•High Flow Months (Monsoon Season): July- September •River Bank Overflow	•Salinity: N/A •Water Quality: N/A •Cross-Section: N/A			
TRIBUTARY	DISTRIBUTARY	BRANCH	Nature:	<b>Due to Normal Flood:</b> No				
Patharghata, Bhulli	Х	Х	Meandering	110				

	СН	OTO JAMUNA RIVER Non-tidal, Season	•	46	
OFFTAKE	OUTFALL	TRAVEL PATH	DESCRIPTION	DISCHARGE	<b>BWDB STATION</b>
Hilly Area/ River/ Haor/ Baor/ Beel: Ichamati (Dinajpur) River	<b>River/ Haor/ Baor/</b> <b>Beel/Sea:</b> Atrai River	Chirirbandar, Parbatipur, Phulbari, Birampur, Hakimpur Of Dinajpur; Joypurhat Sadar, Panchbibi	Length: 195 km Width:	•Flow Less Months: January-April •Low Flow Months (Dry Season): N/A	•Waterlevel: N/A •Discharge: N/A •Sediment Discharge: N/A
<b>Location:</b> Parbatipur Upazila of Dinajpur District	<b>Location:</b> Atrai Upazila of Naogaon District	Of Joypurhat; Dhamoirhat, Badalgachhi, Patnitala, Naogaon Sadar, Raninagar, Atrai of Naogaon	Lowest: 30 m Highest: 130 m Average: 85 m	•High Flow Months (Monsoon Season): July-September •River Bank	•Salinity: N/A •Water Quality: N/A •Cross-Section: N/A
TRIBUTARY	DISTRIBUTARY	BRANCH	Nature: Meandering, Flood	<b>Overflow Due to</b> <b>Normal Flood:</b> No	
Khar Kharia-Tilai, Ciri, Guksi, Tulshi Ganga	Chhiri	Х	flow slope 15 cm/km		
	Cl	HOTO SINUA RIVER; 1 Non-tidal, Season		7	
OFFTAKE	OUTFALL	TRAVEL PATH	DESCRIPTION	DISCHARGE	<b>BWDB STATION</b>
Hilly Area/ River/ Haor/ Baor/ Beel: Lowland	<b>River/ Haor/ Baor/</b> <b>Beel/Sea:</b> Sinua River	Thakurgaon Sadar Upazila	Length: 9 km Width:	•Flow Less Months: January-April •Low Flow Months	•Waterlevel: N/A •Discharge: N/A •Sediment
<b>Location:</b> Thakurgaon Sadar Upazila of Thakurgaon District	<b>Location:</b> Thakurgaon Sadar Upazila of Thakurgaon District	of Thakurgaon District	Lowest: 8 m Highest: 10 m Average: 9 m	(Dry Season): N/A •High Flow Months (Monsoon Season): July-September	Discharge: N/A •Salinity: N/A •Water Quality: N/A
TRIBUTARY	DISTRIBUTARY	BRANCH	Nature:	•River Bank Overflow Due to	•Cross-Section: N/A
X	Х	Х	Meandering	Normal Flood: No	

	TANGON RIVER; BWDB Id: NW-48 Transboundary, Non-tidal, Seasonal River									
OFFTAKE	OUTFALL	TRAVEL PATH	DESCRIPTION	DISCHARGE	<b>BWDB STATION</b>					
Hilly Area/ River/ Haor/ Baor/ Beel: Lowland	<b>River/ Haor/</b> <b>Baor/ Beel/Sea:</b> India	Panchagarh Sadar, Atwari, Boda Upazila of Panchagarh	Length: 123 km	<ul> <li>Flow Less Months: January-April</li> <li>Low Flow Months (Dry Season): N/A</li> <li>High Flow Months</li> </ul>	•Waterlevel: SW 284- Raniganj, 285-Thakurgaon, 286-Kaharpara, 287-Kodalkati Gaon (NTWL)					
<b>Location:</b> Panchagarh Sadar Upazila of Panchagarh District	<b>Location:</b> Pirganj Upazila of Thakurgaon District	-	Width: Lowest: 72 m Highest: 232 m Average: 120 m	<ul> <li>High Flow Months (Monsoon Season): July- September</li> <li>River Bank Overflow Due to Normal Flood: Yes</li> </ul>	<ul> <li>Discharge: SW 285- Thakurgaon, 287-Kodalkati Gaon (NTQ)</li> <li>Sediment Discharge: N/A</li> </ul>					
TRIBUTARY	DISTRIBUTARY	BRANCH			•Salinity: N/A					
Shoz, Sinua	X	X	<b>Nature:</b> Meandering, Flood flow slope 58 cm/km		•Water Quality: N/A •Cross-Section: N/A					

	DAHUK RIVER; BWDB Id: NW-49 Transboundary, Non-tidal, Perennial River									
OFFTAKE	OUTFALL	TRAVEL PATH	DESCRIPTION	DISCHARGE	<b>BWDB STATION</b>					
Hilly Area/ River/ Haor/ Baor/ Beel: India	<b>River/ Haor/</b> <b>Baor/ Beel/Sea:</b> India		Length: 14 km	•Flow Less Months: N/A •Low Flow Months (Dry Season): February-April;	•Waterlevel: SW 57- Burabari, 57A-Rawshanpur (NTWL)					
India	India	Tetulia Upazila of		Approx. Flow: 0.08 cumec (March, SW 57A-	•Discharge: SW 57- Burabari,					
<b>Location:</b> Tetulia Upazila of Panchagarh District	<b>Location:</b> Tetulia Upazila of Panchagarh District	Tetulia Upazila of Panchagarh District	agarh District Width: Lowest: 20 m Highest: 139 m Average: 80 m	•High Flow Months (Monsoon Season): July- September;	57A-Rawshanpur (NTQ) •Sediment Discharge: N/A •Salinity: N/A					
TRIBUTARY	DISTRIBUTARY	BRANCH		Rawshanpur )	•Water Quality: N/A					
x	X	х	Nature: Meandering	•River Bank Overflow Due to Normal Flood: No	•Cross-Section: N/A					

DHEPA RIVER; BWDB Id: NW-50 Non-tidal, Seasonal River									
OFFTAKE	OUTFALL	TRAVEL PATH	DESCRIPTION	DISCHARGE	<b>BWDB STATION</b>				
Hilly Area/ River/ Haor/ Baor/ Beel:	River/ Haor/ Baor/ Beel/Sea:	Birganj, Kaharole,	Length: 5 km	•Flow Less Months: January-April	•Waterlevel: SW 78- Kantanagar (NTWL)				
Karatoya River	Punarbhaba River	Biral, Dinajpur	Width:	•Low Flow Months (Dry Season): N/A	•Discharge: N/A •Sediment Discharge: N/A				
<b>Location:</b> Birganj Upazila of Dinajpur District	<b>Location:</b> Biral Upazila of Dinajpur District	Sadar Upazila of Dinajpur District	Highest: 240 m Average: 175 m	•High Flow Months (Monsoon Season): July- September •River Bank Overflow	•Salinity: N/A •Water Quality: N/A •Cross-Section: N/A				
TRIBUTARY	DISTRIBUTARY	BRANCH	<b>Nature:</b> Meandering, Flood	Due to Normal Flood:					
Choto Dhepa	Х	х	flow slope 24 cm/km	Yes					
			IVER; BWDB Id: N ry, Non-tidal, Perennia						
OFFTAKE	OUTFALL	TRAVEL PATH	DESCRIPTION	DISCHARGE	<b>BWDB STATION</b>				
Hilly Area/ River/ Haor/ Baor/ Beel:	River/ Haor/ Baor/ Beel/Sea:		Length: 28 km	•Flow Less Months: N/A •Low Flow Months (Dry	•Waterlevel: SW 282- Bhitargarh, 283-Molani (NTWL)				
India	Karatoya River	Panchagarh Sadar Upazila of	Width:	Season): February-April •High Flow Months	•Discharge: : SW 282-				
<b>Location:</b> Panchagarh Sadar Upazila of Panchagarh District	<b>Location:</b> Panchagarh Sadar Upazila of Panchagarh District	Panchagarh District	Lowest: 30 m Highest: 70 m Average: 60 m	<ul> <li>(Monsoon Season): July-September</li> <li>•River Bank Overflow</li> <li>Due to Normal Flood: No</li> </ul>	Bhitargarh (NTQ) •Sediment Discharge: N/A •Salinity: N/A •Water Quality: N/A •Cross-Section: N/A				
TRIBUTARY	DISTRIBUTARY	BRANCH	Nature: Magnetaring Elood		CI 055-DCU011, 11/11				
X	Х	Х	Meandering, Flood flow slope 34 cm/km						

	TEESTA RIVER; BWDB Id: NW-52 Transboundary, Non-tidal, Perennial River									
OFFTAKE	OUTFALL	TRAVEL PATH	DESCRIPTION	DISCHARGE	<b>BWDB STATION</b>					
Hilly Area/ River/ Haor/ Baor/ Beel: India	<b>River/ Haor/</b> <b>Baor/ Beel/Sea:</b> Brahmaputra- Jamuna River	Hatibandha, Kaliganj, Lalmonirhat Sadar, Aditmari Upazila of Lalmonirhat District; Dimla, Jaldhaka Upazila of Nilphamari District; Gangachhara,	Length: 113 km	<ul> <li>Flow Less Months: N/A</li> <li>Low Flow Months (Dry Season): February-April; Approx. Flow: 8 cumec</li> <li>High Flow Months (Monsoon Season): July-</li> </ul>	•Waterlevel: SW 291-Uttar Kharibari, 292-Gaddimari, 2915L-Dowani, 2915R-Dalia, 293-Kaliganj, 294-Kaunia, 294.5-Haripur					
<b>Location:</b> Dimla Upazila of Nilphamari District	<b>Location:</b> Sundarganj Upazila of Gaibandha District	Kaunia, Pirgachha Upazila of Rangpur District; Ulipur, Rajarhat Upazila of Kurigram District; Sundarganj Upazila of Gaibandha District	Width: Lowest: 0.7 km Highest: 5.5 km Average: 3 km	<ul> <li>(Monsoon Season): July-September;</li> <li>Approx. Flow: 4494</li> <li>cumec</li> <li>•River Bank Overflow</li> <li>Due to Normal Flood: No</li> </ul>	<ul> <li>•Discharge: SW 2915R-Dalia, 294-Kaunia (NTQ)</li> <li>•Sediment Discharge: SW 2915R-Dalia</li> </ul>					
TRIBUTARY	DISTRIBUTARY	BRANCH								
Burail, Buri Teesta, Shemlajan	Ghaghat	Sati-Sarnamati- Bhateshwari	<b>Nature:</b> Braided		•Salinity: N/A •Water Quality: N/A •Cross-Section: N/A					

	TEESTA (PANCHAGARH) RIVER; BWDB Id: NW-53 Non-tidal, Perennial River								
OFFTAKE	OUTFALL	TRAVEL PATH	DESCRIPTION	DISCHARGE	<b>BWDB STATION</b>				
Hilly Area/ River/	River/ Haor/		Length: 24 km	•Flow Less Months: N/A •Low Flow Months (Dry	•Waterlevel: N/A •Discharge: N/A				
Haor/ Baor/ Beel: India	Baor/ Beel/Sea: Karatoya River	Debiganj, Boda Upazila of	Width:	Season): February-April; •High Flow Months	•Sediment Discharge: N/A •Salinity: N/A				
<b>Location:</b> Debiganj Upazila of Panchagarh District	<b>Location:</b> Debiganj Upazila of Panchagarh District	Panchagarh District; Domar Upazila of Nilphamari	Lowest: 15 m Highest: 65 m Average: 47 m	<ul> <li>(Monsoon Season): July-</li> <li>September;</li> <li>•River Bank Overflow</li> <li>Due to Normal Flood: No</li> </ul>	•Water Quality: N/A •Cross-Section: N/A				
TRIBUTARY	DISTRIBUTARY	BRANCH	Nature:						
х	Х	Х	Meandering						
	TH	RNAI (THAKURGA Non-tid	ON) RIVER; BV al, Perennial River	WDB Id: NW-54					
OFFTAKE	OUTFALL	TRAVEL PATH	DESCRIPTION	DISCHARGE	<b>BWDB STATION</b>				
Hilly Area/ River/	River/ Haor/	Atwari Upazila of	Length: 44 km	•Flow Less Months: N/A •Low Flow Months (Dry	•Waterlevel: N/A •Discharge: N/A				
Haor/ Baor/ Beel: Lowland	<b>Baor/ Beel/Sea:</b> Nagar Upper River	Panchagarh District; Thakurgaon Sadar,	<b>N</b> 7: J4L -	•High Flow Months	•Sediment Discharge: N/A •Salinity: N/A				
<b>Location:</b> Atwari Upazila of Panchagarh District	<b>Location:</b> Ranisankail Upazila of Thakurgaon District	Baliadangi, Ranisankail Upazila of Thakurgaon District	Width: Lowest: 15 m Highest: 45 m Average: 35 m	<ul> <li>(Monsoon Season): July-September;</li> <li>•River Bank Overflow</li> <li>Due to Normal Flood: No</li> </ul>	•Water Quality: N/A •Cross-Section: N/A				
TRIBUTARY	DISTRIBUTARY	BRANCH	Nature:						
X	X	X	Meandering						

TIRNAI (PANCHAGARH) RIVER; BWDB Id: NW-55 Non-tidal, Seasonal River							
OFFTAKE	OUTFALL	TRAVEL PATH	DESCRIPTION	DISCHARGE	<b>BWDB STATION</b>		
Hilly Area/ River/	lly Area/ River/ Baor/ Baor/ Beel/Sea:		Length: 4 km	•Flow Less Months: January-April	•Waterlevel: N/A •Discharge: N/A		
Haor/ Baor/ Beel: Lowland	Mahananda (Upper) River	Tetulia Upazila of Panchagarh District	Width: Lowest: 15 m	•Low Flow Months (Dry Season): N/A •High Flow Months	•Sediment Discharge: N/A •Salinity: N/A		
<b>Location:</b> Tetulia Upazila of Panchagarh District	<b>Location:</b> Tetulia Upazila of Panchagarh District	Fanchagani District	Highest: 20 m Average: 15 m	<ul> <li>(Monsoon Season): July-September</li> <li>•River Bank Overflow</li> <li>Due to Normal Flood:</li> </ul>	•Water Quality: N/A •Cross-Section: N/A		
TRIBUTARY	DISTRIBUTARY	BRANCH	Nature:	Yes			
X	X	Х	Meandering				
		TULSHI GANGA RIV Non-tidal, S	VER; BWDB Id: Seasonal River	NW-56			
OFFTAKE	OUTFALL	TRAVEL PATH	DESCRIPTION	DISCHARGE	<b>BWDB STATION</b>		
Hilly Area/ River/ Haor/ Baor/ Beel:	River/ Haor/ Baor/ Beel/Sea:	Nawabganj, Hakimpur of Dinajpur; Joypurhat	Length: 100 km	•Flow Less Months: January-April	•Waterlevel: SW 325- Sonaimukhi (NTWL)		
lowland	Choto Jamuna River	Sadar, Akkelpur, Khetlal of Joypurhat; Adamdighi	Width:	•Low Flow Months (Dry Season): N/A	•Discharge: SW 325- Sonaimukhi (NTQ)		
<b>Location:</b> Nawabganj Upazila of Dinajpur District	<b>Location:</b> Naogaon Sadar Upazila of Naogaon District	of Bogra; Badalgachhi, Naogaon Sadar of Naogaon	Lowest: 50 m Highest: 110 m Average: 70 m	<ul> <li>High Flow Months (Monsoon Season): July- September •River Bank Overflow Due to Normal Flood: </li> </ul>	•Sediment Discharge: N/A •Salinity: N/A •Water Quality: N/A •Cross-Section: N/A		
TRIBUTARY	DISTRIBUTARY	BRANCH	Nature:	Yes	C1055-5000001, 11/A		
Chhiri, Harabati	Х	Х	Meandering				

NTWL: Non-tidal water level TDWL: Tidal water level NTQ: Non-tidal discharge

	DUDHKUMAR RIVER; BWDB Id: NW-57 Transboundary, Non-tidal, Perennial River									
OFFTAKE	OUTFALL	TRAVEL PATH	DESCRIPTION	DISCHARGE	<b>BWDB STATION</b>					
Hilly Area/ River/ Haor/ Baor/ Beel: India	<b>River/ Haor/</b> <b>Baor/ Beel/Sea:</b> Brahmaputra- Jamuna River	Bhurungamari, Nageshwari of Kurigram District	Length: 65 km	•Flow Less Months: N/A •Low Flow Months (Dry Season): February-March; Approx. flow: 52 cumec	•Waterlevel: SW 81- Pateshwari (NTWL) •Discharge: SW 81- Pateshwari (NTQ)					
India				•High Flow Months	•Sediment Discharge: N/A					
<b>Location:</b> Bhurungamari of Kurigram District	<b>Location:</b> Nageshwari of Kurigram District		<b>Width:</b> Lowest: 290 m Highest: 640 m Average: 460 m	(Monsoon Season): July- September; Approx. flow: 1800 cumec •River Bank Overflow Due to Normal Flood: Yes	•Salinity: N/A •Water Quality: N/A •Cross-Section: N/A					
TRIBUTARY	DISTRIBUTARY	BRANCH								
Phulkumar	х	X	<b>Nature:</b> Meandering, Flood flow slope 1 cm/km							

	DEONAI-CHARALKATA-JAMUNESHWARI RIVER; BWDB Id: NW-58 Transboundary, Non-tidal, Perennial River								
OFFTAKE	OUTFALL	TRAVEL PATH	DESCRIPTION	DISCHARGE	<b>BWDB STATION</b>				
Hilly Area/ River/ Haor/	e e e e e e e e e e e e e e e e e e e		Length: 116 km	•Flow Less Months: N/A •Low Flow Months (Dry Season): February-April;	•Waterlevel: SW 61- Boragari, 62-Badarganj, 62.1-Barati, 62.5-Siraj,				
Baor/ Beel: Lowland	Karatoya (Nilphamari) River	Domar, Jaldhaka, Nilphamari Sadar, Kishoreganj of Nilphamari District;		•High Flow Months (Monsoon Season): July- September; Approx. flow: 1850 cumec; (September, SW	<ul> <li>63-Chak Rahimpur,</li> <li>64-Shibganj,</li> <li>65-Bogra,</li> <li>66-Ullapura Railway</li> <li>Crossing (NTWL)</li> </ul>				
<b>Location:</b> Domar Upazila of Nilphamari District	<b>Location:</b> Nawabganj Upazila of Dinajpur District	Taraganj, Badarganj, Mithapukur of Rangpur	<b>Width:</b> Lowest: 40 m Highest: 75 m Average: 50 m	62.1-Barati) •River Bank Overflow Due to Normal Flood: Yes	•Discharge: SW 62- Badarganj, 62.1-Barati, 65-Bogra, 66-Ullapura Railway Crossing (NTQ) •Sediment Discharge: N/A				
TRIBUTARY	DISTRIBUTARY	BRANCH			•Salinity: N/A				
Chungabhanga, Dhaijan, Bullai, Chikli, Palimari	Х	х	Nature: Meandering, Flood flow slope 20 cm/km	Meandering, Flood flow slope	Meandering, Flood flow slope		•Water Quality: N/A •Cross-Section: RMHK # 3- 21, RMJK # 1-32		

	DHARLA RIVER; BWDB Id: NW-59 Transboundary, Non-tidal, Perennial River								
OFFTAKE	OUTFALL	TRAVEL PATH	DESCRIPTION	DISCHARGE	<b>BWDB STATION</b>				
Hilly Area/ River/ Haor/ Baor/ Beel: India	<b>River/ Haor/ Baor/</b> <b>Beel/Sea:</b> Brahmaputra-Jamuna River	Lalmonirhat Sadar, Patgram, Aditmari, of Lalmonirhat District; Phulbari,	Length: 55 km Width:	•Flow Less Months: N/A •Low Flow Months (Dry Season): February-April; Approx. flow: 11.25 cumec	•Waterlevel: SW 75-Patgram, 76-Taluk-Shimulbari, 77- Kurigram, 77.5-Gujimari (NTWL)				
<b>Location:</b> Lalmonirhat Sadar of Lalmonirhat	Location: Ulipur of Kurigram District	Kurigram Sadar, Ulipur of Kurigram District	Lowest: 0.5 km Highest: 3.5 km Average: 1.2 km	(May, 76-Taluk-Shimulbari) •High Flow Months (Monsoon Season): July-	• <b>Discharge:</b> SW 76-Taluk- Shimulbari, 77-Kurigram (NTQ)				
TRIBUTARY	DISTRIBUTARY	BRANCH	Nature:	September; Approx. flow: 6405 cumec (October, 76-	•Sediment Discharge: N/A •Salinity: N/A				
Maldaha, Gidari, Ratnai (Lalmonirhat)	Х	Х	Braided, Flood flow slope 13 cm/km	Taluk-Shimulbari) •River Bank Overflow Due to Normal Flood: Yes	•Water Quality: N/A •Cross-Section: RMDLA # 1- 10				
			RIVER; BWDB ] -tidal, Perennial Riv						
OFFTAKE	OUTFALL	TRAVEL PATH	DESCRIPTION	DISCHARGE	<b>BWDB STATION</b>				
Hilly Area/ River/ Haor/ Baor/ Beel:	River/ Haor/ Baor/ Beel/Sea:		Length: 26 km	•Flow Less Months: N/A •Low Flow Months (Dry	•Waterlevel: N/A •Discharge: N/A				
Lowland (Daribhija Beel)	Deonai-Charalkata- Jamuneshwari River	Jaldhaka, Kishoreganj Upazila of Nilphamari	Width:				Season): February-April; •High Flow Months (Monsoon Season): July-	•Sediment Discharge: N/A •Salinity: N/A •Water Quality: N/A	
<b>Location:</b> Jaldhaka Upazila of Nilphamari	<b>Location:</b> Kishoreganj Upazila of Nilphamari	District	Lowest: 15 m Highest: 60 m Average: 50 m	<ul> <li>September;</li> <li>River Bank Overflow Due to Normal Flood: Yes</li> </ul>	•Cross-Section: N/A				
TRIBUTARY	DISTRIBUTARY	BRANCH	Nature:						
X	Х	Х	Meandering						

DHUM RIVER; BWDB Id: NW-61 Non-tidal, Seasonal River									
OFFTAKE	OUTFALL	TRAVEL PATH	DESCRIPTION	DISCHARGE	<b>BWDB STATION</b>				
Hilly Area/ River/	River/ Haor/		Length: 19 km	•Flow Less Months: January-April	•Waterlevel: N/A •Discharge: N/A				
Haor/ Baor/ Beel: Lowland	<b>Baor/ Beel/Sea:</b> Buri Teesta River	Dimla, Jaldhaka	Width:	•Low Flow Months (Dry Season): N/A	•Sediment Discharge: N/A				
<b>Location:</b> Dimla of Nilphamari District	<b>Location:</b> Jaldhaka of Nilphamari District	of Nilphamari District	Lowest: 10 m Highest: 80 m Average: 50 m	•High Flow Months (Monsoon Season): July- September •River Bank Overflow	•Salinity: N/A •Water Quality: N/A •Cross-Section: N/A				
TRIBUTARY	DISTRIBUTARY	BRANCH	Nature:	Due to Normal Flood:					
Х	Х	Х	Meandering	No					
			ER; BWDB Id: NW lal, Seasonal River	V-62					
OFFTAKE	OUTFALL	TRAVEL PATH	DESCRIPTION	DISCHARGE	<b>BWDB STATION</b>				
Hilly Area/ River/ Haor/ Baor/ Beel:	River/ Haor/ Baor/ Beel/Sea:		Length: 7 km	•Flow Less Months: January-April	•Waterlevel: N/A •Discharge: N/A				
Lowland	Punarbhaba River	Birganj Upazila of	Width:	•Low Flow Months (Dry Season): N/A •High Flow Months	•Sediment Discharge: N/A •Salinity: N/A				
<b>Location:</b> Birganj Upazila of Dinajpur District	<b>Location:</b> Birganj Upazila of Dinajpur District	Dinajpur District	Lowest: 11 m Highest: 19 m Average: 15 m	<ul> <li>(Monsoon Season): July-</li> <li>September</li> <li>•River Bank Overflow</li> <li>Due to Normal Flood:</li> </ul>	•Water Quality: N/A •Cross-Section: N/A				
TRIBUTARY	DISTRIBUTARY	BRANCH	Nature:	Yes					
X	X	X	Meandering						

NALSHISA RIVER; BWDB Id: NW-63 Non-tidal, Seasonal River								
OFFTAKE	OUTFALL	TRAVEL PATH	DESCRIPTION	DISCHARGE	<b>BWDB STATION</b>			
Hilly Area/ River/ Haor/ Baor/ Beel:	River/ Haor/ Baor/ Beel/Sea:	Parbatipur,	Length: 36 km	•Flow Less Months: January-April	•Waterlevel: N/A •Discharge: N/A			
Lowland	Karatoya (Nilphamari) River	Nawabganj of Dinajpur District;	Width:	•Low Flow Months (Dry Season): N/A	•Sediment Discharge: N/A			
<b>Location:</b> Parbatipur of Dinajpur District	<b>Location:</b> Pirganj of Rangpur District	Pirganj of Rangpur District	Highest: 50 m Average: 40 m	<ul> <li>High Flow Months (Monsoon Season): July- September </li> <li>River Bank Overflow Due</li> </ul>	•Salinity: N/A •Water Quality: N/A •Cross-Section: N/A			
TRIBUTARY	DISTRIBUTARY	BRANCH	Nature:	to Normal Flood: No				
Х	Х	Х	Meandering					
			ER; BWDB Id: 1 al, Seasonal River	NW-64				
OFFTAKE	OUTFALL	TRAVEL PATH	DESCRIPTION	DISCHARGE	<b>BWDB STATION</b>			
Hilly Area/ River/ Haor/ Baor/ Beel:	River/ Haor/ Baor/ Beel/Sea:	Pirganj Upazila of Rangpur District;	Length: 66 km	•Flow Less Months: January-April •Low Flow Months (Dry	•Waterlevel: N/A •Discharge: N/A			
Lowland (Boro Pailar Beel)	Katakhali (Gaibandha) River	Gobindaganj, Palashbari,	Width:	•Low Flow Months (Dry Season): N/A •High Flow Months	•Sediment Discharge: N/A			
<b>Location:</b> Pirganj Upazila of Rangpur District	<b>Location:</b> Gobindaganj Upazila of Gaibandha District	Sadullapur Upazila of Gaibandha District	Lowest: 10 m Highest: 50 m Average: 35 m	<ul> <li>Monsoon Season): July-</li> <li>September</li> <li>River Bank Overflow Due</li> <li>to Normal Flood: Yes</li> </ul>	•Salinity: N/A •Water Quality: N/A •Cross-Section: N/A			
TRIBUTARY	DISTRIBUTARY	BRANCH	Nature:					
Х	Х	Х	Meandering					

NAGAR UPPER RIVER; BWDB Id: NW-65 Transboundary, Non-tidal, Perennial River									
OFFTAKE	OUTFALL	TRAVEL PATH	DESCRIPTION	DISCHARGE	<b>BWDB STATION</b>				
Hilly Area/ River/ Haor/ Baor/ Beel: India	River/ Haor/ Baor/ Beel/Sea: India	Atwari of Panchagarh	Length: 130 km	•Flow Less Months: N/A •Low Flow Months (Dry	•Waterlevel: SW 336- Bujruk (NTWL) •Discharge: SW 336-				
Location: Atwari of Panchagarh District	Location: Haripur of Thakurgaon District	District; Baliadangi, Ranisankail, Haripur of Thakurgaon District	ict; Baliadangi, ankail, Haripur Union 100	Season): February-April; •High Flow Months (Monsoon Season): July- September; •River Bank Overflow	•Discharge: Sw 330- Bujruk (NTQ) •Sediment Discharge: N/A •Salinity: N/A •Water Quality: N/A				
TRIBUTARY	DISTRIBUTARY	BRANCH	Nature:	Due to Normal Flood:	•Cross-Section: N/A				
Tirnai (Thakurgaon), Petki	Х	x	Meandering	Yes					
	NAGAR LO	WER (BOGRA-NA' Non-tidal, S	FORE) RIVER; Seasonal River	BWDB Id: NW-66					
OFFTAKE	OUTFALL	TRAVEL PATH	DESCRIPTION	DISCHARGE	<b>BWDB STATION</b>				
Hilly Area/ River/ Haor/ Baor/ Beel:	River/ Haor/ Baor/ Beel/Sea:	Shibganj, Dhupchanchia, Bogra	Length: 112 km	•Flow Less Months: January-April	•Waterlevel: SW 312- Talora Railway Crossing				
Karatoya (Nilphamari) River	Atrai (Naogaon- Natore) River	Sadar, Adamdighi, Kahaloo, Nandigram Upazila of Bogra;	Width:	•Low Flow Months (Dry Season): N/A •High Flow Months	(NTWL) •Discharge: N/A •Sediment Discharge:				
<b>Location:</b> Shibganj Upazila of Bogra District	<b>Location:</b> Singra Upazila of Natore District	Atrai, Raninagar Upazila of Naogaon; Singra Upazila of Natore	Lowest: 30 m Highest: 180 m Average: 90 m	<ul> <li>(Monsoon Season): July-</li> <li>September</li> <li>•River Bank Overflow</li> <li>Due to Normal Flood:</li> </ul>	•Sediment Discharge: N/A •Salinity: N/A •Water Quality: N/A •Cross-Section: N/A				
TRIBUTARY	DISTRIBUTARY	BRANCH	Nature:	Yes					
X	Х	X	Meandering						

NARODE RIVER; BWDB Id: NW-67 Non-tidal, Seasonal River								
OFFTAKE	OUTFALL	TRAVEL PATH	DESCRIPTION	DISCHARGE	<b>BWDB STATION</b>			
Hilly Area/ River/ Haor/ Baor/ Beel:	River/ Haor/ Baor/ Beel/Sea:	<b>Length:</b> 16 km J		•Flow Less Months: January-April •Low Flow Months (Dry	•Waterlevel: N/A •Discharge: N/A			
Musakhan River	Baral Upper (Baral- Nandakuja) River	Natore Sadar, Singra, Gurudaspur	Width:	•Low Flow Months (Dry Season): N/A •High Flow Months	•Sediment Discharge: N/A •Salinity: N/A			
<b>Location:</b> Natore Sadar of Natore District	<b>Location:</b> Gurudaspur of Natore District	of Natore District	Lowest: 10 m Highest: 40 m Average: 24 m	(Monsoon Season): July- September •River Bank Overflow Due to Normal Flood:	•Water Quality: N/A •Cross-Section: N/A			
TRIBUTARY	DISTRIBUTARY	BRANCH	Nature:	No				
X	Х	Х	Meandering					
		PALIMARI RIVE Non-tidal, S	R; BWDB Id: NV Seasonal River	N-68				
OFFTAKE	OUTFALL	TRAVEL PATH	DESCRIPTION	DISCHARGE	<b>BWDB STATION</b>			
Hilly Area/ River/	River/ Haor/ Baor/		Length: 17 km	•Flow Less Months:	•Waterlevel: N/A			
Haor/ Baor/ Beel: Lowland	Beel/Sea: Deonai-Charalkata- Jamuneshwari River	Badarganj of	Width:	January-April •Low Flow Months (Dry Season): N/A	•Discharge: N/A •Sediment Discharge: N/A			
<b>Location:</b> Badarganj of Rangpur District	<b>Location:</b> Badarganj of Rangpur District	Rangpur District	Lowest: 25 m Highest: 80 m Average: 41 m	<ul> <li>High Flow Months</li> <li>(Monsoon Season): July-September</li> <li>River Bank Overflow</li> </ul>	•Salinity: N/A •Water Quality: N/A •Cross-Section: N/A			
TRIBUTARY	DISTRIBUTARY	BRANCH	Nature:	<b>Due to Normal Flood:</b> No				
x	X	Х	Meandering					

PAGLA RIVER; BWDB Id: NW-69 Transboundary, Non-tidal, Seasonal River								
OFFTAKE	OUTFALL	TRAVEL PATH	DESCRIPTION	DISCHARGE	<b>BWDB STATION</b>			
Hilly Area/ River/ Haor/ Baor/ Beel: India	<b>River/ Haor/ Baor/</b> <b>Beel/Sea:</b> Mahananda Lower	Shibganj,	Length: 43 km	•Flow Less Months: January-April •Low Flow Months	•Waterlevel: SW 338- Kansart, 338.5- Ramkrishnapur (NTWL)			
India	(Nawabganj) River	Chapainawabganj	Width:	(Dry Season): N/A •High Flow Months	•Discharge: SW 338- Kansart (NTQ)			
<b>Location:</b> Shibganj of Chapainawabganj District	<b>Location:</b> Chapainawabganj Sadar of Chapainawabganj District	Sadar of Chapainawabganj District	Lowest: 110 m Highest: 190 m Average: 170 m	<ul> <li>(Monsoon Season):</li> <li>July-September</li> <li>•River Bank Overflow</li> <li>Due to Normal Flood:</li> <li>Yes</li> </ul>	•Sediment Discharge: N/A •Salinity: N/A •Water Quality: N/A •Cross-Section: N/A			
TRIBUTARY	DISTRIBUTARY	BRANCH	Nature:					
Х	Х	Х	Meandering					
	PA	THARGHATA RI Non-tidal,	VER; BWDB Id: Seasonal River	NW-70				
OFFTAKE	OUTFALL	TRAVEL PATH	DESCRIPTION	DISCHARGE	<b>BWDB STATION</b>			
Hilly Area/ River/ Haor/ Baor/ Beel:	River/ Haor/ Baor/ Beel/Sea:		Length: 14 km	•Flow Less Months: January-April	•Waterlevel: N/A •Discharge: N/A			
Lowland	Choto Dhepa River	Birganj Upazila of	Width:	•Low Flow Months (Dry Season): N/A	•Sediment Discharge: N/A			
<b>Location:</b> Birganj Upazila of Dinajpur District	<b>Location:</b> Birganj Upazila of Dinajpur District	Dinajpur District	Lowest: 5 m Highest: 20 m Average: 15 m	•High Flow Months (Monsoon Season): July-September •River Bank Overflow	•Salinity: N/A •Water Quality: N/A •Cross-Section: N/A			
TRIBUTARY	DISTRIBUTARY	BRANCH	Nature:	<b>Due to Normal Flood:</b> Yes				
Х	X	X	Meandering	100				

PATHRAJ RIVER; BWDB Id: NW-71 Non-tidal, Perennial River								
OFFTAKE	OUTFALL	TRAVEL PATH	DESCRIPTION	DISCHARGE	<b>BWDB STATION</b>			
Hilly Area/ River/ Haor/ Baor/ Beel:	River/ Haor/ Baor/ Beel/Sea:	Boda, Atwari,	Length: 45 km	•Flow Less Months: N/A •Low Flow Months (Dry	•Waterlevel: SW 231- Jot Samas, 232-Phulbari (NTWL)			
Lowland (Maidan Dighi Beel)	Karatoya River	Debiganj of Panchagarh District;	Width:	Season): February-April	•Discharge: N/A			
<b>Location:</b> Boda of Panchagarh District	<b>Location:</b> Debiganj of Panchagarh District	Thakurgaon Sadar of Thakurgaon District	Lowest: 30 m Highest: 85 m Average: 70 m	•High Flow Months (Monsoon Season): July- September •River Bank Overflow	•Sediment Discharge: N/A •Salinity: N/A •Water Quality: N/A			
TRIBUTARY	DISTRIBUTARY	BRANCH	Nature:	Due to Normal Flood:	•Cross-Section: N/A			
X	Х	Х	Meandering	No				
			RIVER; BWDB Id: Non-tidal, Seasonal R					
OFFTAKE	OUTFALL	TRAVEL PATH	DESCRIPTION	DISCHARGE	<b>BWDB STATION</b>			
Hilly Area/ River/	River/ Haor/ Baor/ Beel/Sea:	Birganj, Kaharole,	Length: 223 km	•Flow Less Months: January-April	•Waterlevel: SW 235A- Prannagar, 235-Kaharole,			
Haor/ Baor/ Beel: Lowland	Mahananda Lower (Nawabganj) River	Biral, Dinajpur Sadar of Dinajpur District; Sapahar, Porsha of	Width:	•Low Flow Months (Dry Season): N/A •High Flow Months	<b>U</b>			
<b>Location:</b> Birganj Upazila of Dinajpur District	<b>Location:</b> Gomastapur Upazila of Chapainawabganj District	Naogaon District; Gomastapur of Chapainawabganj District	Lowest: 30 m Highest: 240 m Average: 102 m	(Monsoon Season): July- September •River Bank Overflow Due to Normal Flood:	Pulhat, 238-Rohanpur (NTQ) •Sediment Discharge: N/A			
TRIBUTARY	DISTRIBUTARY	BRANCH	<b>Nature:</b> Meandering, Flood	Yes	•Salinity: N/A •Water Quality: N/A			
Dhepa, Narth	Х	X	flow slope 8 cm/km		•Cross-Section: N/A			

	PETKI RIVER; BWDB Id: NW-73 Non-tidal, Seasonal River								
OFFTAKE	OUTFALL	TRAVEL PATH	DESCRIPTION	DISCHARGE	<b>BWDB STATION</b>				
Hilly Area/ River/ Haor/ Baor/ Beel:	River/ Haor/ Baor/ Beel/Sea:		Length: 6 km	•Flow Less Months: January- April •Low Flow Months (Dry	•Waterlevel: N/A •Discharge: N/A •Sediment Discharge:				
Lowland	Nagar Upper River	Atwari of Panchagarh	Width:	Season): N/A	N/A				
<b>Location:</b> Atwari of Panchagarh District	<b>Location:</b> Atwari of Panchagarh District	District	Lowest: 10 m Highest: 13 m Average: 11 m	Highest: 13 m (Monsoon Season): July-	•Salinity: N/A •Water Quality: N/A •Cross-Section: N/A				
TRIBUTARY	DISTRIBUTARY	BRANCH	Nature:	to Normal Flood: Yes					
X	X	X	Meandering						
			RIVER; BWDB Ic -tidal, Perennial Rive						
OFFTAKE	OUTFALL	TRAVEL PATH	DESCRIPTION	DISCHARGE	<b>BWDB STATION</b>				
Hilly Area/ River/ Haor/ Baor/ Beel:	River/ Haor/ Baor/ Beel/Sea:	Manda, Atrai	Length: 31 km	•Flow Less Months: N/A •Low Flow Months (Dry	•Waterlevel: SW 82-Jot Bazar (Off Take), 83-				
Atrai River	Barnai River	Upazila of Naogaon District;	Width	Season): February-April; Approx. flow: 0.75 cumec	Bagmara, 83.1-Naldanga Rail Crossing (NTWL)				
<b>Location:</b> Manda Upazila of Naogaon District	<b>Location:</b> Bagmara Upazila of Rajshahi District	Bagmara Upazila of Rajshahi District	<b>Width:</b> Lowest: 37 m Highest: 79 m Average: 51 m	(July, SW 82-Jot Bazar) •High Flow Months (Monsoon Season): July- September;	•Discharge: SW 83.1- Naldanga Rail Crossing (NTQ) •Sediment Discharge:				
TRIBUTARY	DISTRIBUTARY	BRANCH	Nature:	Approx. flow: 208 cumec (November, SW 82-Jot Bazar)	N/A •Salinity: N/A				
Shib	x	Х	Meandering, Flood flow slope 8 cm/km	•River Bank Overflow Due to Normal Flood: Yes	•Water Quality: N/A •Cross-Section: N/A				

	PHULKUMAR RIVER; BWDB Id: NW-75 Non-tidal, Seasonal River									
OFFTAKE	OUTFALL	TRAVEL PATH	DESCRIPTION	DISCHARGE	<b>BWDB STATION</b>					
Hilly Area/ River/ Haor/ Baor/ Beel: India	<b>River/ Haor/ Baor/</b> <b>Beel/Sea:</b> Dudhkumar River	Bhurungamari, Nageshwari of Kurigram District	Length: 38 km	<ul> <li>•Flow Less Months: January-April</li> <li>•Low Flow Months (Dry Season): N/A</li> </ul>	•Waterlevel: N/A •Discharge: N/A •Sediment Discharge: N/A					
<b>Location:</b> Bhurungamari of Kurigram District	<b>Location:</b> Nageshwari of Kurigram District		Width: Lowest: 20 m Highest: 70 m Average: 55 m	<ul> <li>•High Flow Months (Monsoon Season): July- September</li> <li>•River Bank Overflow Due to Normal Flood: No</li> </ul>	•Salinity: N/A •Water Quality: N/A •Cross-Section: N/A					
TRIBUTARY	DISTRIBUTARY	BRANCH								
х	x	X	<b>Nature:</b> Meandering							

	BRAHMAPUTRA-JAMUNA RIVER; BWDB Id: NW-76 Transboundary, Non-tidal, Perennial River								
OFFTAKE	OUTFALL	TRAVEL PATH	DESCRIPTION	DISCHARGE	<b>BWDB STATION</b>				
Hilly Area/ River/ Haor/ Baor/ Beel:	Haor/ Baor/ Beel/Seat Upazila of Sirajganj •Low Flow Months	N/A	•Waterlevel: SW 45- Nunkhawa, 45.6-Porarchar, 45.5-Chilmari, 46-Kamarjani, 46.7L- Kholabarichar, 46.7R-						
Himalaya	Padma River	Pabna District; Bhuapur Upazila of Tangail District; Char Rajibpur, Chilmari Upazila of		February-April; Approx. flow: 3430 cumec	Krishtomanichar, 46.9L- Bahadurabad, 46.9R- Phulchari, 47-Bahadurabad, 47.3L-Jogniachar, 47.3R-				
<b>Location:</b> Goalanda Ghat Upazila of Rajbari District	<b>Location:</b> Birganj Upazila of Dinajpur District	Kurigram District; Daulatpur Upazila of Manikganj District; Dewanganj Upazila of Jamalpur District; Dhunat Upazila of Bogra District; Phulchhari, Gaibandha Sadar Upazila of Gaibandha District	<b>Width:</b> Lowest: 9 km Highest: 16 km Average: 12 km	<ul> <li>•High Flow Months (Monsoon Season): July-September; Approx. flow: 102,535 cumec</li> <li>•River Bank Overflow Due to Normal Flood: Yes</li> </ul>	<ul> <li>Patilbarichar, 15J-</li> <li>Mathurapara (Milanpur), 48-</li> <li>Jagannathpur, 49A-Kazipur,</li> <li>49-Sirajganj, 22JRD-</li> <li>Nakfater Char, 50-Porabari,</li> <li>50.3-Mathura, 50.6-Aricha</li> <li>(NTWL)</li> <li><b>Discharge:</b> SW 46.9-</li> <li>Bahadurabad, 22JRD-</li> <li>Nakfater Char (NTQ)</li> <li><b>Sediment Discharge:</b> SW</li> </ul>				
TRIBUTARY	DISTRIBUTARY	BRANCH			46.9L-Bahadurabad Transit •Salinity: N/A				
Ghaghat, Teesta, Dudhkumar, Dharla, Badai, Kageshwari, Girai	Monas	Hura Sagor	<b>Nature:</b> Braided		•Water Quality: SW 46.9L- Bahadurabad Transit •Cross-Section: RMJ # 13.1-17, RMJN # 35				

	BARAL UPPER (BARAL-NANDAKUJA) RIVER; BWDB Id: NW-77 Non-tidal, Seasonal River								
OFFTAKE	OUTFALL	TRAVEL PATH	DESCRIPTION	DISCHARGE	<b>BWDB STATION</b>				
Hilly Area/ River/ Haor/ Baor/ Beel:	River/ Haor/ Baor/ Beel/Sea:	Bagha, Char Ghat of Rajshahi District;	Length: 89 km	•Flow Less Months: January-April •Low Flow Months (Dry	•Waterlevel: SW 15- Charghat, 16-Nandangachhi,				
Padma (Ganges) River	Atrai River	Bagatipara, Gurudaspur, Baraigram, Lalpur,	<b>Width:</b> Lowest: 27 m	Season): N/A •High Flow Months	16.1-Malanchi, 17-Atgharia (NTWL) •Discharge: SW 16.1-				
<b>Location:</b> Char Ghat of Rajshahi District	<b>Location:</b> Gurudaspur of Natore District	Natore Sadar, Singra Upazila of Natore District	Highest: 80 m Average: 63 m	(Monsoon Season): July- September •River Bank Overflow	Malanchi (NTQ) •Sediment Discharge: N/A •Salinity: N/A				
TRIBUTARY	DISTRIBUTARY	BRANCH	<b>Nature:</b> Meandering, Flood	<b>Due to Normal Flood:</b> Yes	•Water Quality: N/A •Cross-Section: RMBG # 26-				
Narode	Musakhan	N/A	flow slope 7 cm/km		13 = 14				
	В	ARAL LOWER (F	PABNA) RIVER; I n-tidal, Seasonal Rive						
OFFTAKE	OUTFALL	TRAVEL PATH	DESCRIPTION	DISCHARGE	<b>BWDB STATION</b>				
Hilly Area/ River/ Haor/	River/ Haor/ Baor/ Beel/Sea:		Length: 23 km	•Flow Less Months: January-April •Low Flow Months (Dry	•Waterlevel: SW 17.1-Boral Railway Bridge (NTWL) •Discharge: SW 17.1-Boral				
Baor/ Beel: Atrai River	Atrai River	Bhangura, Faridpur	Width:	•Low Flow Months (Dry Season): N/A •High Flow Months	•Sediment Discharge: N/A				
<b>Location:</b> Bhangura of Pabna District	<b>Location:</b> Faridpur of Pabna District	of Pabna District	Lowest: 50 m Highest: 80 m Average: 65 m	<ul> <li>(Monsoon Season): July-</li> <li>September</li> <li>•River Bank Overflow</li> <li>Due to Normal Flood:</li> </ul>	•Salinity: N/A •Water Quality: N/A •Cross-Section: RMBG # 1- 12				
TRIBUTARY	DISTRIBUTARY	BRANCH	Nature:	Yes	12				
X	Х	Х	Meandering						

	BANGALI RIVER; BWDB Id: NW-79 Non-tidal, Perennial River							
OFFTAKE	OUTFALL	TRAVEL PATH	DESCRIPTION	DISCHARGE	<b>BWDB STATION</b>			
Hilly Area/ River/ Haor/ Baor/ Beel: Katakhali	<b>River/ Haor/ Baor/</b> <b>Beel/Sea:</b> Hura Sagor River		Length: 183 km	•Flow Less Months: N/A •Low Flow Months	•Waterlevel: SW 10- Shimulbari, 11-Khanpur, 11A-Sariakandi,			
(Gaibandha) River	Hula Sagor Kiver	Gobindaganj, Sughatta Upazila of Gaibandha		(Dry Season): February-	11.5-Nalkasengati (NTWL)			
<b>Location:</b> Gobindaganj of Gaibandha District	<b>Location:</b> Shahjadpur of Sirajganj District	District; Dhunat, Gabtali, Sariakandi, Shajahanpur Sherpur, Sonatola Upazila of Bogra; Kamarkhanda, Raiganj, Shahjadpur of Sirajganj	Width: Lowest: 80 m Highest: 246 m Average: 143 m	April •High Flow Months (Monsoon Season): July-September •River Bank Overflow Due to Normal Flood: Yes	• <b>Discharge:</b> SW 10- Shimulbari, 11-Khanpur (NTQ) • <b>Sediment Discharge:</b> N/A • <b>Salinity:</b> N/A			
TRIBUTARY	DISTRIBUTARY	BRANCH			•Water Quality: N/A			
Kalapani, Ichamati (Bogra), Karatoya (Nilphamari), Katakhali (Gaibandha), Garaiya Khal	Banni, Kaludaha	Ichamati (Bogra- Sirajganj)	<b>Nature:</b> Meandering, Flood flow slope 4 cm/km		•Cross-Section: RMBLI # 1-20			

	BADAI RIVER; BWDB Id: NW-80 Non-tidal, Seasonal River								
OFFTAKE	OUTFALL	TRAVEL PATH	DESCRIPTION	DISCHARGE	<b>BWDB STATION</b>				
Hilly Area/ River/ Haor/ Baor/ Beel:	River/ Haor/ Baor/ Beel/Sea:		Length: 48 km	•Flow Less Months: January-April	•Waterlevel: N/A •Discharge: N/A				
Padma (Ganges) River	Brahmaputra- Jamuna River	Pabna Sadar, Sujanagar, Bera	Width:	•Low Flow Months (Dry Season): N/A	•Sediment Discharge: N/A •Salinity: N/A				
<b>Location:</b> Sujanagar Upazila of Pabna District	<b>Location:</b> Bera Upazila of Pabna District	Upazila of Pabna District	Lowest: 15 m Highest: 123 m Average: 47 m	•High Flow Months (Monsoon Season): July- September	•Water Quality: N/A •Cross-Section: N/A				
TRIBUTARY	DISTRIBUTARY	BRANCH	Nature:	•River Bank Overflow Due to Normal Flood:					
Atrai (Pabna)	Х	Х	Meandering	Yes					
			CR; BWDB Id: N l, Seasonal River	W-81					
OFFTAKE	OUTFALL	TRAVEL PATH	DESCRIPTION	DISCHARGE	<b>BWDB STATION</b>				
Hilly Area/ River/	River/ Haor/	Bagmara, Durgapur,	Length: 93 km	•Flow Less Months: January-April	•Waterlevel: SW 261- Nawhata, 83-Bagmara, 83.1-				
Haor/ Baor/ Beel: Shib River	Baor/ Beel/Sea: Atrai River	Mohanpur, Paba, Puthia Upazila of	<b>W</b> <sup>2</sup> J4L -	•Low Flow Months (Dry Season): N/A	Naldanga (Railway Crossing) (NTWL)				
<b>Location:</b> Paba Upazila of Rajshahi District	<b>Location:</b> Singra Upazila of Natore District	Rajshahi District; Natore Sadar, Singra Upazila of Natore District	Width: Lowest: 27 m Highest: 91 m Average: 51 m	<ul> <li>High Flow Months (Monsoon Season): July- September •River Bank Overflow Due to Normal Flood: </li> </ul>	•Discharge: SW 261- Nawhata, 83-Bagmara, 83.1- Naldanga (Railway Crossing) (NTQ) •Sediment Discharge: N/A				
TRIBUTARY	DISTRIBUTARY	BRANCH	Nature:	Yes	•Salinity: N/A •Water Quality: N/A				
Fakirni	Х	Х	Meandering		•Cross-Section: N/A				

			VER; BWDB Id: N idal, Seasonal River	W-82	
OFFTAKE	OUTFALL	TRAVEL PATH	DESCRIPTION	DISCHARGE	<b>BWDB STATION</b>
Hilly Area/ River/ Haor/ Baor/ Beel:	River/ Haor/ Baor/ Beel/Sea:		Length: 26 km	•Flow Less Months: January-April	•Waterlevel: N/A •Discharge: N/A
Bangali River	Kaludaha River	Raiganj, Ullapara of Sirajganj	Width:	•Low Flow Months (Dry Season): N/A •High Flow Months	•Sediment Discharge: N/A •Salinity: N/A
<b>Location:</b> Raiganj of Sirajganj District	<b>Location:</b> Ullapara of Sirajganj District	District	Average: 40 m September	(Monsoon Season): July-	•Water Quality: N/A •Cross-Section: N/A
TRIBUTARY	DISTRIBUTARY	BRANCH	Nature:	Due to Normal Flood:	
Х	Gohala	Х	Meandering	Yes	
			VER; BWDB Id: N idal, Seasonal River	IW-83	
OFFTAKE	OUTFALL	TRAVEL PATH	DESCRIPTION	DISCHARGE	<b>BWDB STATION</b>
Hilly Area/ River/ Haor/ Baor/ Beel:	River/ Haor/ Baor/ Beel/Sea:		Length: 54 km	•Flow Less Months: January-April	•Waterlevel: N/A •Discharge: N/A
Lowland	Teesta River	Kaunia, Pirgachha Upazila of	Width:	•Low Flow Months (Dry Season): N/A •High Flow Months	•Sediment Discharge: N/A •Salinity: N/A
<b>Location:</b> Kaunia Upazila of Rangpur District	<b>Location:</b> Pirgachha Upazila of Rangpur District	Rangpur District	Lowest: 17 m Highest: 58 m Average: 36 m	<ul> <li>(Monsoon Season): July-</li> <li>September</li> <li>•River Bank Overflow</li> <li>Due to Normal Flood: No</li> </ul>	•Water Quality: N/A •Cross-Section: N/A
TRIBUTARY	DISTRIBUTARY	BRANCH	Nature:		
Х	X	Х	Meandering		

	BULLAI RIVER; BWDB Id: NW-84 Non-tidal, Seasonal River								
OFFTAKE	OUTFALL	TRAVEL PATH	DESCRIPTION	DISCHARGE	<b>BWDB STATION</b>				
Hilly Area/ River/ Haor/ Baor/ Beel:	River/ Haor/ Baor/ Beel/Sea:	Jaldhaka, Kishoreganj of Nilphamari District;	Length: 39 km	•Flow Less Months: January-April	•Waterlevel: SW 309- LalChandpur (NTWL)				
Lowland (Baflur Beel)	Deonai-Charalkata- Jamuneshwari River	Gangachhara, Taraganj,	Width: Lowest: 15 m	•Low Flow Months (Dry Season): N/A	•Discharge: N/A •Sediment Discharge:				
<b>Location:</b> Jaldhaka of Nilphamari District	<b>Location:</b> Badarganj of Rangpur District	Rangpur Sadar, Badarganj of Rangpur District	Highest: 27 m Average: 21 m	•High Flow Months (Monsoon Season): July-September	N/A •Salinity: N/A •Water Quality: N/A				
TRIBUTARY	DISTRIBUTARY	BRANCH	Nature:	•River Bank Overflow Due to Normal Flood:	•Cross-Section: N/A				
x	Х	Х	Meandering, Flood flow slope 30 cm/km	Yes					
		BURIKHORA RIV Non-tidal,	'ER; BWDB Id: NV Seasonal River	V-85					
OFFTAKE	OUTFALL	TRAVEL PATH	DESCRIPTION	DISCHARGE	<b>BWDB STATION</b>				
Hilly Area/ River/ Haor/ Baor/ Beel:	River/ Haor/ Baor/ Beel/Sea:		Length: 32 km	•Flow Less Months: January-April •Low Flow Months	•Waterlevel: SW 44- Duhuli, 44.1-Nijbari				
Lowland (Sonarai Beel)	Chikli River	Domar, Nilphamari Sadar Upazila of	Width:	•Low Flow Months (Dry Season): N/A •High Flow Months	Road Crossing (NTWL) •Discharge: N/A				
<b>Location:</b> Domar Upazila of Nilphamari District	<b>Location:</b> Nilphamari Sadar Upazila of Nilphamari District	Nilphamari District	Lowest: 30 m Highest: 50 m Average: 40 m	<ul> <li>High Flow Months (Monsoon Season):</li> <li>July-September</li> <li>River Bank Overflow</li> <li>Due to Normal Flood:</li> </ul>	•Sediment Discharge: N/A •Salinity: N/A •Water Quality: N/A •Cross-Section: N/A				
TRIBUTARY	DISTRIBUTARY	BRANCH	Nature:	Yes	C1035-DCU011.17/11				
Х	Х	Х	Meandering						

BURI TEESTA RIVER; BWDB Id: NW-86 Transboundary, Non-tidal, Seasonal River							
OFFTAKE	OUTFALL	TRAVEL PATH	DESCRIPTION	DISCHARGE	<b>BWDB STATION</b>		
Hilly Area/ River/ Haor/ Baor/ Beel:	River/ Haor/ Baor/ Beel/Sea:	Dimla, Domar,	Length: 76 km	•Flow Less Months: January-April	•Waterlevel: SW 331- Uttar Gomanti (NTWL)		
India	Teesta River	Jaldhaka Upazila of Nilphamari District;	Width:	•Low Flow Months (Dry Season): N/A	•Discharge: SW 331- Uttar Gomanti (NTQ)		
<b>Location:</b> Dimla Upazila of Nilphamari District	<b>Location:</b> Hatibandha Upazila of Lalmonirhat District	Hatibandha Upazila of Lalmonirhat District	Lowest: 20 m Highest: 108 m Average: 69 m	•High Flow Months (Monsoon Season): July- September •River Bank Overflow	•Sediment Discharge: N/A •Salinity: N/A		
TRIBUTARY	DISTRIBUTARY	BRANCH	Nature:	Due to Normal Flood:	•Water Quality: N/A •Cross-Section: N/A		
Dhum, Kumlal- Nautara	х	х	Meandering	No			
		BERONG RIVE Non-tidal,	R; BWDB Id: NW Seasonal River	V-87	1		
OFFTAKE	OUTFALL	TRAVEL PATH	DESCRIPTION	DISCHARGE	<b>BWDB STATION</b>		
Hilly Area/ River/ Haor/ Baor/ Beel:	River/ Haor/ Baor/ Beel/Sea:		Length: 9 km	•Flow Less Months: January-April	•Waterlevel: N/A •Discharge: N/A		
Lowland	Dahuk	Tetulia Upazila of	Width:	•Low Flow Months (Dry Season): N/A	•Sediment Discharge: N/A		
<b>Location:</b> Tetulia Upazila of Panchagarh District	<b>Location:</b> Tetulia Upazila of Panchagarh District, Enters India through Panchagarh	Panchagarh District	Lowest: 30 m Highest: 70 m Average: 50 m	<ul> <li>High Flow Months (Monsoon Season): July- September •River Bank Overflow Due to Normal Flood: </li> </ul>	•Salinity: N/A •Water Quality: N/A •Cross-Section: N/A		
TRIBUTARY	DISTRIBUTARY	BRANCH	Nature:	Yes			
Gobra	Х	Х	Meandering				

BELAN RIVER; BWDB Id: NW-88 Non-tidal, Seasonal River								
OFFTAKE	OUTFALL	TRAVEL PATH	DESCRIPTION	DISCHARGE	<b>BWDB STATION</b>			
Hilly Area/ River/	River/ Haor/ Baor/		Length: 20 km	•Flow Less Months: January-April	•Waterlevel: N/A •Discharge: N/A			
Haor/ Baor/ Beel: Lowland	Beel/Sea: Karatoya River	Khanshama, Dinajpur Sadar,	Width:	•Low Flow Months (Dry Season): N/A	•Sediment Discharge: N/A			
<b>Location:</b> Khanshama of Dinajpur District	<b>Location:</b> Chirirbandar of Dinajpur District	Chirirbandar of Dinajpur District	TT: 1 . 70	•High Flow Months (Monsoon Season): July- September •River Bank Overflow	•Salinity: N/A •Water Quality: N/A •Cross-Section: N/A			
TRIBUTARY	DISTRIBUTARY	BRANCH	Nature:	Due to Normal Flood:				
Х	Х	X	Meandering	Yes				
			R; BWDB Id: NV , Perennial River	V-89				
OFFTAKE	OUTFALL	TRAVEL PATH	DESCRIPTION	DISCHARGE	<b>BWDB STATION</b>			
Hilly Area/ River/ Haor/ Baor/ Beel:	River/ Haor/ Baor/ Beel/Sea:	Gurudaspur	Length: 12 km	Length: 12 km•Flow Less Months: N/AWidth: Low Flow Months•Low Flow Months (Dry Season): February-April •High Flow Months	•Waterlevel: N/A •Discharge: N/A			
Atrai River	Atrai River	Upazila of Natore District; Tarash			•Sediment Discharge: N/A •Salinity: N/A			
<b>Location:</b> Gurudaspur Upazila of Natore District	<b>Location:</b> Tarash Upazila of Sirajganj District	Upazila of Sirajganj District	Lowest: 24 m Highest: 45 m Average: 37 m	<ul> <li>(Monsoon Season): July-</li> <li>September</li> <li>•River Bank Overflow</li> <li>Due to Normal Flood:</li> </ul>	•Water Quality: N/A •Cross-Section: N/A			
TRIBUTARY	DISTRIBUTARY	BRANCH	Nature:	Yes				
Bhadai (Bogra)	Х	X	Meandering					

			; BWDB Id: NW-9 Seasonal River	0	
OFFTAKE	OUTFALL	TRAVEL PATH	DESCRIPTION	DISCHARGE	<b>BWDB STATION</b>
Hilly Area/ River/ Haor/ Baor/ Beel:	River/ Haor/ Baor/ Beel/Sea:		Length: 6 km	•Flow Less Months: January-April	•Waterlevel: N/A •Discharge: N/A
Lowland	Chawai River	Tetulia, Panchagarh	Width:	•Low Flow Months (Dry Season): N/A	•Sediment Discharge: N/A
<b>Location:</b> Tetulia Upazila of Panchagarh District	<b>Location:</b> Panchagarh Sadar Upazila of Panchagarh District	Sadar Upazila of Panchagarh DistrictLowest: 20 m•Hi (Mo Average: 30 mLowest: 20 mJuly		•High Flow Months (Monsoon Season): July-September •River Bank Overflow	•Salinity: N/A •Water Quality: N/A •Cross-Section: N/A
TRIBUTARY	DISTRIBUTARY	BRANCH	Nature:	Due to Normal Flood:	
Х	Х	Х	Meandering	No	
	B	HADAI (BOGRA) R Non-tidal,	IVER; BWDB Id: 1 Seasonal River	NW-91	
OFFTAKE	OUTFALL	TRAVEL PATH	DESCRIPTION	DISCHARGE	<b>BWDB STATION</b>
Hilly Area/ River/ Haor/ Baor/ Beel:	River/ Haor/ Baor/ Beel/Sea:	Bogra Sadar, Sherpur,	Length: 77 km	•Flow Less Months: January-April	•Waterlevel: N/A •Discharge: N/A
Karatoya (Nilphamari) River	Besani River	Nandigram Upazila of Bogra District; Singra Upazila of Natore	Width:	•Low Flow Months (Dry Season): N/A	•Sediment Discharge: N/A
<b>Location:</b> Bogra Sadar Upazila of Bogra District	<b>Location:</b> Tarash Upazila of Sirajganj District	District; Tarash Upazila of Sirajganj District	Lowest: 15 m Highest: 36 m Average: 24 m	<ul> <li>High Flow Months (Monsoon Season): July-September</li> <li>River Bank Overflow</li> </ul>	•Salinity: N/A •Water Quality: N/A •Cross-Section: N/A
TRIBUTARY	DISTRIBUTARY	BRANCH	Nature:	<b>Due to Normal Flood:</b> Yes	
Х	Х	Х	Meandering		

	BHULLI RIVER; BWDB Id: NW-92 Non-tidal, Seasonal River							
OFFTAKE	OUTFALL	TRAVEL PATH	DESCRIPTION	DISCHARGE	<b>BWDB STATION</b>			
Hilly Area/ River/ Haor/ Baor/ Beel:	River/ Haor/ Baor/ Beel/Sea:	Thakurgaon Sadar	Length: 38 km	•Flow Less Months: January-April	•Waterlevel: N/A •Discharge: N/A			
Lowland	Choto Dhepa River	of Thakurgaon District; Debiganj	Width:	•Low Flow Months (Dry Season): N/A	•Sediment Discharge: N/A			
<b>Location:</b> Thakurgaon Sadar of Thakurgaon District	<b>Location:</b> Birganj of Dinajpur District	Panchagarh District; Birganj of Dinajpur District	Upazila of hchagarh District; rganj of Dinajpur Lowest: 15 m Highest: 40 m Average: 30 m		•Salinity: N/A •Water Quality: N/A •Cross-Section: N/A			
TRIBUTARY	DISTRIBUTARY	BRANCH	Nature:	<b>Due to Normal Flood:</b> Yes				
Х	Х	Х	Meandering					
			R; BWDB Id: NW Perennial River	-93				
OFFTAKE	OUTFALL	TRAVEL PATH	DESCRIPTION	DISCHARGE	<b>BWDB STATION</b>			
Hilly Area/ River/ Haor/ Baor/ Beel:	River/ Haor/ Baor/ Beel/Sea:		Length: 11 km	•Flow Less Months: N/A	•Waterlevel: N/A •Discharge: N/A			
Lowland	Dahuk	Tetulia Upazila of	Width:	Season): February-April N	•Sediment Discharge: N/A			
<b>Location:</b> Tetulia Upazila of Panchagarh District	<b>Location:</b> Tetulia Upazila of Panchagarh District, Enters India through Panchagarh	Panchagarh District	Lowest: 10 m Highest: 30 m Average: 15 m	<ul> <li>High Flow Months (Monsoon Season): July- September •River Bank Overflow Due to Normal Flood: Yes </li> </ul>	•Salinity: N/A •Water Quality: N/A •Cross-Section: N/A			
TRIBUTARY	DISTRIBUTARY	BRANCH	Nature:	100				
Х	Х	х	Meandering					

NTWL: Non-tidal water level TDWL: Tidal water level NTQ: Non-tidal discharge

	MAHANANDA UPPER (PANCHAGARH) RIVER; BWDB Id: NW-94 Transboundary, Non-tidal, Seasonal River								
OFFTAKE	OUTFALL	TRAVEL PATH	DESCRIPTION	DISCHARGE	<b>BWDB STATION</b>				
Hilly Area/ River/ Haor/ Baor/ Beel: India	River/ Haor/ Baor/ Beel/Sea: India	Tetulia Upazila of	Length: 28 km Width:	<ul> <li>•Flow Less Months: January- April</li> <li>•Low Flow Months (Dry</li> </ul>	•Waterlevel: SW 209A- Tetulia (NTWL) •Discharge: SW 209A-				
<b>Location:</b> Tetulia Upazila of Panchagarh District	<b>Location:</b> Tetulia Upazila of Panchagarh District	Panchagarh District	Lowest: 170 m Highest: 440 m Average: 200 m	Season): N/A •High Flow Months (Monsoon Season): July-September •River Bank Overflow Due to	Tetulia (NTQ) •Sediment Discharge: N/A •Salinity: N/A •Water Quality: N/A				
TRIBUTARY	DISTRIBUTARY	BRANCH	Nature:	Normal Flood: Yes	•Cross-Section: N/A				
Tirnai (Panchagarh), Ramchandi	Х	Х	Meandering						
	MAHANA		NAWABGANJ) 1 ary, Non-tidal, Pere	RIVER; BWDB Id: NW-95 ennial River					
OFFTAKE	OUTFALL	TRAVEL PATH	DESCRIPTION	DISCHARGE	<b>BWDB STATION</b>				
Hilly Area/ River/ Haor/ Baor/ Beel:	River/ Haor/ Baor/ Beel/Sea:	Bholahat, Gomastapur,	Length: 95 km	•Flow Less Months: N/A •Low Flow Months (Dry	•Waterlevel: SW 209- Mokrampur, 211.5-				
India	Ganges (Padma) River	Nachole, Shibganj, Chapainawabganj		Season): February-April; Approx. flow: 8.35 cumec (May,	Chapainawabganj, 210- Mohanpur, 211-Godagari				
<b>Location:</b> Bholahat Upazila of Chapainawabganj District	<b>Location:</b> Godagari Upazila of Rajshahi District	Sadar Upazila of Chapainawabganj District; Godagari Upazila of Rajshahi District	Width: Lowest: 110 m Highest: 530 m Average: 460 m	211.5-Chapainawabganj) •High Flow Months (Monsoon Season): July-September; Approx. flow: 3660 cumec (September, 211.5- Chapainawabganj)	(NTWL) •Discharge: SW 211.5- Chapainawabganj (NTQ) •Sediment Discharge: N/A •Salinity: N/A •Water Quality: SW 211-				
TRIBUTARY	DISTRIBUTARY	BRANCH	Nature:	•River Bank Overflow Due to	Godagari				
Punarbhaba, Pagla	Х	х	Meandering	Normal Flood: Yes	•Cross-Section: RMMA # 1-12				

MAILA RIVER; BWDB Id: NW-96 Non-tidal, Seasonal River								
OFFTAKE	OUTFALL	TRAVEL PATH	DESCRIPTION	DISCHARGE	<b>BWDB STATION</b>			
Hilly Area/ River/ Haor/ Baor/ Beel:	River/ Haor/ Baor/ Beel/Sea:	Pirganj Upazila of	Length: 35 km	•Flow Less Months: January-April	•Waterlevel: N/A •Discharge: N/A			
Karatoya (Nilphamari) River	Karatoya (Nilphamari) River	Rangpur District; Nawabganj, Ghoraghat Upazila	Width: Lowest: 30 m	•Low Flow Months (Dry Season): N/A	•Sediment Discharge: N/A			
<b>Location:</b> Pirganj Upazila of Rangpur District	<b>Location:</b> Ghoraghat Upazila of Dinajpur District	of Dinajpur District	Highest: 65 m Average: 50 m	•High Flow Months (Monsoon Season): July- September •River Bank Overflow	•Salinity: N/A •Water Quality: N/A •Cross-Section: N/A			
TRIBUTARY	DISTRIBUTARY	BRANCH		Due to Normal Flood: Yes				
х	Х	Х						
			RIVER; BWDB ID tidal, Seasonal River	: NW-97				
OFFTAKE	OUTFALL	TRAVEL PATH	DESCRIPTION	DISCHARGE	<b>BWDB STATION</b>			
Hilly Area/ River/ Haor/ Baor/ Beel:	River/ Haor/ Baor/ Beel/Sea:	Kaliganj,	Length: 36 km	•Flow Less Months: January-April	•Waterlevel: N/A •Discharge: N/A			
India	Dharla River	Aditmari, Lalmonirhat Sadar	Width:	•Low Flow Months (Dry Season): N/A	•Sediment Discharge: N/A •Salinity: N/A •Water Quality: N/A •Cross-Section: N/A			
<b>Location:</b> Kaliganj Upazila of Lalmonirhat District	<b>Location:</b> Lalmonirhat Sadar Upazila of Lalmonirhat District	Upazila of Lalmonirhat District	Lowest: 7 m Highest: 26 m Average: 18 m	<ul> <li>High Flow Months</li> <li>(Monsoon Season): July-September</li> <li>River Bank Overflow</li> </ul>				
TRIBUTARY	DISTRIBUTARY	BRANCH	Nature:	Due to Normal Flood: Yes				
Х	Ratnai (Lalmonirhat)	X	Meandering					

MUSAKHAN RIVER; BWDB Id: NW-98 Non-tidal, Seasonal River						
OFFTAKE	OUTFALL	TRAVEL PATH	DESCRIPTION	DISCHARGE	<b>BWDB STATION</b>	
Hilly Area/ River/ Haor/ Baor/ Beel:	River/ Haor/ Baor/	Bagatipara, Natore	Length: 33 km	•Flow Less Months: January-April	•Waterlevel: SW 214- Belghoria, 214A-Baddo	
Baral Upper (Baral- Nandakuja) River	Beel/Sea: Gadai River	Sadar of Natore District; Puthia,	<b>Width:</b> Lowest: 14 m	•Low Flow Months (Dry Season): N/A	Belghoria (NTWL) •Discharge: N/A	
<b>Location:</b> Bagatipara of Natore District	<b>Location:</b> Natore Sadar of Natore District	Charghat of Rajshahi DistrictLowest: 14 m Highest: 31 m Average: 22 m•H (N Se		•High Flow Months (Monsoon Season): July- September •River Bank Overflow	•Sediment Discharge: N/A •Salinity: N/A	
TRIBUTARY	DISTRIBUTARY	BRANCH	Nature:	Due to Normal Flood:	•Water Quality: N/A •Cross-Section: N/A	
Х	Narode	Х	Meandering	Yes		
			R; BWDB Id: NW- , Seasonal River	.99		
OFFTAKE	OUTFALL	TRAVEL PATH	DESCRIPTION	DISCHARGE	<b>BWDB STATION</b>	
Hilly Area/ River/ Haor/ Baor/ Beel:	River/ Haor/ Baor/ Beel/Sea:		Length: 17 km	<ul> <li>Flow Less Months: January-April</li> <li>Low Flow Months (Dry Season): N/A</li> <li>High Flow Months (Monsoon Season): July- September</li> <li>River Bank Overflow</li> </ul>	•Waterlevel: N/A •Discharge: N/A •Sediment Discharge: N/A •Salinity: N/A	
Brahmaputra- Jamuna River	Ichamati (Bogra- Sirajganj) River	Dhunat Upazila of Bogra District;	Width:			
<b>Location:</b> Dhunat Upazila of Bogra District	<b>Location:</b> Dhunat Upazila of Bogra District	Kazipur Upazila of Sirajganj	Lowest: 30 m Highest: 60 m Average: 50 m		•Water Quality: N/A •Cross-Section: N/A	
TRIBUTARY	DISTRIBUTARY	BRANCH	Nature:	<b>Due to Normal Flood:</b> Yes		
X	Х	X	Meandering			

JAMUNA (PANCHAGARH) RIVER; BWDB Id: NW-100 Non-tidal, Seasonal River						
OFFTAKE	OUTFALL	TRAVEL PATH	DESCRIPTION	DISCHARGE	<b>BWDB STATION</b>	
Hilly Area/ River/	River/ Haor/ Baor/		Length: 8 km	•Flow Less Months: January-April	•Waterlevel: N/A •Discharge: N/A	
Haor/ Baor/ Beel: India	Beel/Sea: Kurum River	Panchagarh Sadar of	Width:	•Low Flow Months (Dry Season): N/A	•Sediment Discharge: N/A	
<b>Location:</b> Panchagarh Sadar of Panchagarh District	<b>Location:</b> Panchagarh Sadar of Panchagarh District	Panchagarh DistrictLowest: 28 m•HiHighest: 78 m(MoAverage: 48 mSep		•High Flow Months (Monsoon Season): July- September •River Bank Overflow	•Salinity: N/A •Water Quality: N/A •Cross-Section: N/A	
TRIBUTARY	DISTRIBUTARY	BRANCH	Nature:	<b>Due to Normal Flood:</b> No		
х	Х	Х	Meandering	110		
	RATNA	AI (LALMONIRHA Non-tidal,	T) RIVER; BWD Seasonal River	B Id: NW-101		
OFFTAKE	OUTFALL	TRAVEL PATH	DESCRIPTION	DISCHARGE	<b>BWDB STATION</b>	
Hilly Area/ River/ Haor/ Baor/ Beel:	River/ Haor/ Baor/ Beel/Sea:	Lalmonirhat Sadar	Length: 24 km	•Flow Less Months: January-April	•Waterlevel: N/A •Discharge: N/A	
Maldaha River	Dharla River	Upazila of Lalmonirhat	<b>W</b> /: J4L .	•Low Flow Months (Dry Season): N/A	•Sediment Discharge: N/A	
<b>Location:</b> Lalmonirhat Sadar Upazila of Lalmonirhat District	<b>Location:</b> Phulbari Upazila of Kurigram District	Laimonirnat District; Phulbari Upazila of Kurigram District	Width: Lowest: 19 m Highest: 27 m Average: 22 m	<ul> <li>High Flow Months <ul> <li>(Monsoon Season): July-</li> <li>September</li> </ul> </li> <li>River Bank Overflow <ul> <li>Due to Normal Flood:</li> <li>Yes</li> </ul> </li> </ul>	•Salinity: N/A •Water Quality: N/A •Cross-Section: N/A	
TRIBUTARY	DISTRIBUTARY	BRANCH	Nature:	100		
Х	Х	X	Meandering			

RAMCHANDI RIVER; BWDB Id: NW-102 Non-tidal, Seasonal River						
OFFTAKE	OUTFALL	TRAVEL PATH	DESCRIPTION	DISCHARGE	<b>BWDB STATION</b>	
Hilly Area/ River/ Haor/ Baor/ Beel:	River/ Haor/ Baor/ Beel/Sea:		Length: 3 km	•Flow Less Months: January-April	•Waterlevel: N/A •Discharge: N/A	
Lowland	Mahananda Upper (Panchagarh) River	Tetulia Upazila of Panchagarh District	Width: Lowest: 7 m	•Low Flow Months (Dry Season): N/A	•Sediment Discharge: N/A	
<b>Location:</b> Tetulia Upazila of Panchagarh District	<b>Location:</b> Tetulia Upazila of Panchagarh District	Highest: 11 m Average: 8 m		•High Flow Months (Monsoon Season): July- September	•Salinity: N/A •Water Quality: N/A •Cross-Section: N/A	
TRIBUTARY	DISTRIBUTARY	BRANCH	Nature:	•River Bank Overflow Due to Normal Flood:		
Х	Х	Х	Straight	Yes		
	RAKHAS	INI-TETULIA (TU Transboundary, N	LAI) RIVER; BW		- -	
OFFTAKE	OUTFALL	TRAVEL PATH	DESCRIPTION	DISCHARGE	<b>BWDB STATION</b>	
Hilly Area/ River/ Haor/ Baor/ Beel:	River/ Haor/ Baor/ Beel/Sea:	Biral, Bochaganj	Length: 67 km	•Flow Less Months: January-April •Low Flow Months (Dry	•Waterlevel: SW 340- Kazipara (NTWL)	
Lowland	India	Upazila of Dinajpur District; Pirganj	Width:	•Low Flow Months (Dry Season): N/A •High Flow Months	•Discharge: SW 340- Kazipara (NTQ) •Sediment Discharge:	
<b>Location:</b> Bochaganj Upazila of Dinajpur District	<b>Location:</b> Biral Upazila of Dinajpur District	Upazila of Thakurgaon District	Lowest: 20 m Highest: 60 m Average: 30 m	<ul> <li>(Monsoon Season): July-</li> <li>September</li> <li>•River Bank Overflow</li> <li>Due to Normal Flood:</li> </ul>	•Sediment Discharge. N/A •Salinity: N/A •Water Quality: N/A •Cross-Section: N/A	
TRIBUTARY	DISTRIBUTARY	BRANCH	Nature:	Yes	-CI055-500000. 19/A	
X	X	X	Meandering			

LENGA RIVER; BWDB Id: NW-104 Non-tidal, Seasonal River						
OFFTAKE	OUTFALL	TRAVEL PATH	DESCRIPTION	DISCHARGE	<b>BWDB STATION</b>	
Hilly Area/ River/ Haor/ Baor/ Beel:	River/ Haor/ Baor/ Beel/Sea:		Length: 38 km	•Flow Less Months: January-April	•Waterlevel: N/A •Discharge: N/A	
Lowland (Bamundanga Beel)	Ghaghot River	Sundarganj, Gaibandha Sadar of	Width: Lowest: 9 m	•Low Flow Months (Dry Season): N/A	•Sediment Discharge: N/A	
<b>Location:</b> Sundarganj of Gaibandha District	<b>Location:</b> Gaibandha Sadar of Gaibandha District	Gaibandha District Highest: 40 m Average: 25 m		•High Flow Months (Monsoon Season): July- September	•Salinity: N/A •Water Quality: N/A •Cross-Section: N/A	
TRIBUTARY	DISTRIBUTARY	BRANCH	Nature:	•River Bank Overflow Due to Normal Flood:		
X	Х	Х	Meandering	Yes		
		· · · · · · · · · · · · · · · · · · ·	BWDB Id: NW-1 Seasonal River	05		
OFFTAKE	OUTFALL	TRAVEL PATH	DESCRIPTION	DISCHARGE	<b>BWDB STATION</b>	
Hilly Area/ River/ Haor/ Baor/ Beel:	River/ Haor/ Baor/ Beel/Sea:		Length: 30 km	•Flow Less Months: January-April	•Waterlevel: N/A •Discharge: N/A	
Lowland	India	Ranisankail, Haripur Upazila of	Width:	•Low Flow Months (Dry Season): N/A •High Flow Months	•Sediment Discharge: N/A	
<b>Location:</b> Ranisankail Upazila of Thakurgaon District	<b>Location:</b> Haripur Upazila of Thakurgaon District	Thakurgaon District	Lowest: 20 m Highest: 265 m Average: 147 m	<ul> <li>High Flow Months (Monsoon Season): July- September •River Bank Overflow Due to Normal Flood: </li> </ul>	•Salinity: N/A •Water Quality: N/A •Cross-Section: N/A	
TRIBUTARY	DISTRIBUTARY	BRANCH	Nature:	Yes		
х	Х	Х	Meandering			

SHIB RIVER; BWDB Id: NW-106 Non-tidal, Seasonal River						
OFFTAKE	OUTFALL	TRAVEL PATH	DESCRIPTION	DISCHARGE	<b>BWDB STATION</b>	
Hilly Area/ River/	River/ Haor/ Baor/ Beel/Sea:	Manda, Niamatpur Upazila of Naogaon	Length: 71 km	•Flow Less Months: January-April	•Waterlevel: SW 260- Piyarpur (NTWL)	
Haor/ Baor/ Beel: Atrai River	Barnai River	District; Tanore, Bagmara,	Width:	•Low Flow Months (Dry Season): N/A	•Discharge: SW 260- Piyarpur (NTQ)	
<b>Location:</b> Manda Upazila of Naogaon District	<b>Location:</b> Paba Upazila of Rajshahi District	Mohanpur, Paba Upazila of Rajshahi Lowest: 28 m Highest: 45 m Average: 37 m		•High Flow Months (Monsoon Season): July- September	•Sediment Discharge: N/A •Salinity: N/A	
TRIBUTARY	DISTRIBUTARY	BRANCH	Nature:	•River Bank Overflow Due to Normal Flood: Yes	•Water Quality: N/A •Cross-Section: N/A	
Х	Х	Х	Meandering, Flood flow slope 3 cm/km			
	SATI-SARN	AMATI-BHATESI Non-tidal	HWARI RIVER; B , Seasonal River	WDB Id: NW-107		
OFFTAKE	OUTFALL	TRAVEL PATH	DESCRIPTION	DISCHARGE	<b>BWDB STATION</b>	
Hilly Area/ River/ Haor/ Baor/ Beel:	River/ Haor/ Baor/ Beel/Sea:	Hatibandha,	Length: 35 km	<ul> <li>Flow Less Months: January-April</li> <li>Low Flow Months (Dry Season): N/A</li> <li>High Flow Months (Monsoon Season): July-September</li> <li>River Bank Overflow</li> </ul>	•Waterlevel: N/A •Discharge: N/A •Sediment Discharge: N/A •Salinity: N/A •Water Quality: N/A •Cross-Section: N/A	
Teesta River	Teesta River	Kaliganj, Aditmari, Lalmonirhat Sadar	Width:			
<b>Location:</b> Hatibandha Upazila of Lalmonirhat District	<b>Location:</b> Lalmonirhat Sadar Upazila of Lalmonirhat District	Upazila of Lalmonirhat District	Lowest: 90 m Highest: 230 m Average: 150 m			
TRIBUTARY	DISTRIBUTARY	BRANCH	Nature:	<b>Due to Normal Flood:</b> Yes		
Х	Х	Х	Meandering			

	SHEMLAJAN RIVER; BWDB Id: NW-108 Non-tidal, Seasonal River						
OFFTAKE	OUTFALL	TRAVEL PATH	DESCRIPTION	DISCHARGE	<b>BWDB STATION</b>		
Hilly Area/ River/ Haor/ Baor/ Beel:	River/ Haor/ Baor/ Beel/Sea:		Length: 44 km	•Flow Less Months: January-April	•Waterlevel: N/A •Discharge: N/A		
India	Teesta River	Patgram, Dimla, Hatibandha Upazila	Width:	•Low Flow Months (Dry Season): N/A	•Sediment Discharge: N/A		
<b>Location:</b> Patgram Upazila of Lalmonirhat District	<b>Location:</b> Patgram Upazila of Lalmonirhat District	of Lalmonirhat District Lowest: 30 m Highest: 130 m Average: 90 m •Riv		<ul> <li>High Flow Months (Monsoon Season): July- September •River Bank Overflow </li> </ul>	•Salinity: N/A •Water Quality: N/A •Cross-Section: N/A		
TRIBUTARY	DISTRIBUTARY	BRANCH	Nature:	<b>Due to Normal Flood:</b> Yes			
Singimari	Х	Х	Meandering	105			
	SHIR	MAKHALI KHAI Non-tidal	L RIVER; BWDB I , Seasonal River	ld: NW-109			
OFFTAKE	OUTFALL	TRAVEL PATH	DESCRIPTION	DISCHARGE	<b>BWDB STATION</b>		
Hilly Area/ River/ Haor/ Baor/ Beel:	River/ Haor/ Baor/ Beel/Sea:		Length: 23 km	•Flow Less Months: January-April •Low Flow Months (Dry Season): N/A	•Waterlevel: N/A •Discharge: N/A •Sediment Discharge: N/A		
Atrai River	Atrai River	Manda, Naogaon Sadar, Raninagar,	Width:				
<b>Location:</b> Manda Upazila of Naogaon District	<b>Location:</b> Atrai Upazila of Naogaon District	Atrai Upazila of Naogaon District	Lowest: 25 m Highest: 28 m Average: 27 m	<ul> <li>High Flow Months         <ul> <li>(Monsoon Season): July-September</li> <li>River Bank Overflow</li> <li>Due to Normal Flood:</li> </ul> </li> </ul>	•Salinity: N/A •Water Quality: N/A •Cross-Section: N/A		
TRIBUTARY	DISTRIBUTARY	BRANCH	Nature:	Yes			
X	Х	Х	Meandering				

	SINGIMARI RIVER; BWDB Id: NW-110 Non-tidal, Seasonal River							
OFFTAKE	OUTFALL	TRAVEL PATH	DESCRIPTION	DISCHARGE	<b>BWDB STATION</b>			
Hilly Area/ River/ Haor/ Baor/ Beel:	River/ Haor/ Baor/ Beel/Sea:		Length: 21 km	•Flow Less Months: January-April	•Waterlevel: N/A •Discharge: N/A			
Lowland	Shemlajan River	Patgram Upazila of	Width:	•Low Flow Months (Dry Season): N/A	•Sediment Discharge: N/A			
<b>Location:</b> Patgram Upazila of Lalmonirhat District	<b>Location:</b> Patgram Upazila of Lalmonirhat District	Lalmonirhat District	Lalmonirhat District Lowest: 15 m Highest: 40 m Average: 25 m Sep •R		•Salinity: N/A •Water Quality: N/A •Cross-Section: N/A			
TRIBUTARY	DISTRIBUTARY	BRANCH	Nature:	<b>Due to Normal Flood:</b> Yes				
Х	Х	Х	Meandering	105				
			BWDB Id: NW-11 Seasonal River	1				
OFFTAKE	OUTFALL	TRAVEL PATH	DESCRIPTION	DISCHARGE	<b>BWDB STATION</b>			
Hilly Area/ River/ Haor/ Baor/ Beel:	River/ Haor/ Baor/ Beel/Sea:		Length: 11 km	•Flow Less Months: January-April •Low Flow Months (Dry Season): N/A •High Flow Months (Monsoon Season): July- September •River Bank Overflow Due to Normal Flood:	•Waterlevel: N/A •Discharge: N/A •Sediment Discharge: N/A			
Lowland	Ghoramara River	Panchagarh Sadar, Boda Upazila of	Width:					
<b>Location:</b> Panchagarh Sadar Upazila of Panchagarh District	<b>Location:</b> Boda Upazila of Panchagarh District	Panchagarh District L H	Lowest: 16 m Highest: 44 m Average: 32 m		•Salinity: N/A •Water Quality: N/A •Cross-Section: N/A			
TRIBUTARY	DISTRIBUTARY	BRANCH	Nature:	Yes				
Х	Х	Х	Meandering					

SINUA RIVER; BWDB Id: NW-112 Non-tidal, Seasonal River						
OFFTAKE	OUTFALL	TRAVEL PATH	DESCRIPTION	DISCHARGE	<b>BWDB STATION</b>	
Hilly Area/ River/	River/ Haor/ Baor/		Length: 21 km	•Flow Less Months: January-April	•Waterlevel: N/A •Discharge: N/A	
Haor/ Baor/ Beel: Lowland	<b>Beel/Sea:</b> Tangon River	Thakurgaon Sadar	Width:	•Low Flow Months (Dry Season): N/A	•Sediment Discharge: N/A	
<b>Location:</b> Thakurgaon Sadar Upazila of Thakurgaon District	<b>Location:</b> Thakurgaon Sadar Upazila of Thakurgaon District	Upazila of Thakurgaon District	Upazila of Lowest: 12 m •F		•Salinity: N/A •Water Quality: N/A •Cross-Section: N/A	
TRIBUTARY	DISTRIBUTARY	BRANCH	Nature:	<b>Due to Normal Flood:</b> Yes		
Choto Sinua	Х	Х	Meandering	105		
		· · · · · · · · · · · · · · · · · · ·	BWDB Id: NW-1 Seasonal River	13		
OFFTAKE	OUTFALL	TRAVEL PATH	DESCRIPTION	DISCHARGE	<b>BWDB STATION</b>	
Hilly Area/ River/ Haor/ Baor/ Beel:	River/ Haor/ Baor/ Beel/Sea:		Length: 21 km	•Flow Less Months: January-April •Low Flow Months (Dry Season): N/A •High Flow Months (Monsoon Season): July- September •River Bank Overflow Due to Normal Flood:	•Waterlevel: N/A •Discharge: N/A •Sediment Discharge: N/A •Salinity: N/A •Water Quality: N/A •Cross-Section: N/A	
Lowland	Tangon River	Thakurgaon Sadar Upazila of	Width:			
<b>Location:</b> Thakurgaon Sadar Upazila of Thakurgaon District	<b>Location:</b> Thakurgaon Sadar Upazila of Thakurgaon District	Upazila of Thakurgaon District	Lowest: 14 m Highest: 47 m Average: 35 m			
TRIBUTARY	DISTRIBUTARY	BRANCH	Nature:	Yes		
Х	Х	Х	Meandering			

HARABATI RIVER; BWDB Id: NW-114 Non-tidal, Seasonal River							
OFFTAKE	OUTFALL	TRAVEL PATH	DESCRIPTION	DISCHARGE	<b>BWDB STATION</b>		
Hilly Area/ River/	River/ Haor/ Baor/	Ghoraghat Upazila	Length: 42 km	•Flow Less Months: January-April	•Waterlevel: N/A •Discharge: N/A		
Haor/ Baor/ Beel: Lowland	Beel/Sea: Tulshi Ganga River	of Dinajpur District; Panchbibi,	Width:	•Low Flow Months (Dry Season): N/A	•Sediment Discharge: N/A		
<b>Location:</b> Ghoraghat Upazila of Dinajpur District	<b>Location:</b> Khetlalpur Upazila of Joypurhat District	Joypurhat Sadar, Khetlalpur Upazila of Joypurhat District	Lowest: 19 m Highest: 34 m Average: 23 m	•High Flow Months (Monsoon Season): July- September	•Salinity: N/A •Water Quality: N/A •Cross-Section: N/A		
TRIBUTARY	DISTRIBUTARY	BRANCH	Nature:	•River Bank Overflow Due to Normal Flood:			
Х	Х	X	Meandering	Yes			
	HU	RA SAGOR RIVE Non-tidal, Se	R; BWDB Id: NW easonal River	/-115			
OFFTAKE	OUTFALL	TRAVEL PATH	DESCRIPTION	DISCHARGE	<b>BWDB STATION</b>		
Hilly Area/ River/ Haor/ Baor/ Beel:	River/ Haor/ Baor/ Beel/Sea:	Sirajganj Sadar, Kamarkhanda,	Length: 55 km	•Flow Less Months: January-April	•Waterlevel: SW 151- Baghabari (NTWL)		
Brahmaputra-Jamuna River	Brahmaputra-Jamuna River	Belkuchi, Shahjadpur Upazila	Width:	•Low Flow Months (Dry Season): N/A •High Flow Months	•Discharge: SW 151- Baghabari (NTQ) •Sediment		
<b>Location:</b> Sirajganj Sadar Upazila of Sirajganj District	<b>Location:</b> Bera Upazila of Pabna District	of Sirajganj District; Low Santhia, Bera High	Lowest: 40 m Highest: 90 m Average: 70 m	<ul> <li>•High Flow Months</li> <li>(Monsoon Season): July-</li> <li>September</li> <li>•River Bank Overflow</li> <li>Due to Normal Flood:</li> </ul>	•Sediment Discharge: N/A •Salinity: N/A •Water Quality: N/A •Cross-Section: N/A		
TRIBUTARY	DISTRIBUTARY	BRANCH	Nature:	Yes	-C1055-5ccu011. 1V/A		
Bangali, Gohala, Atrai, Ichamati (Pabna)	Х	Х	Meandering, Flood flow slope 4 cm/km				

# 2.2 Rivers of North Central Region

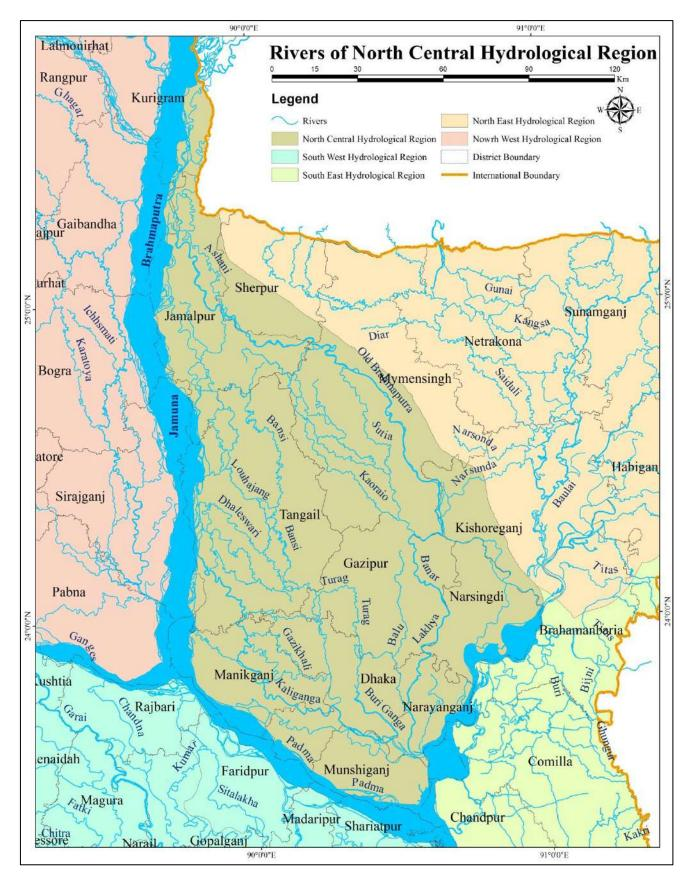


Figure 2.2 Rivers of North Central Region

<b>BWDB Id</b>	River	Page Number
NC-1.	Aiman-Akhila	84
NC-2.	Aiman-Mobari	84
NC-3.	Arial Khan (Narsingdi)	85
NC-4.	Ichamati (Manikganj)	85
NC-5.	Ichamati (Serajdikhan)	86
NC-6.	Ilishmari	86
NC-7.	Alongjani	87
NC-8.	Katakhali	87
NC-9.	Kaliganga (Manikganj)	88
NC-10.	Khiro (Trishal)	88
NC-11.	Khiro (Bhaluka)	89
NC-12.	Gangdubi	89
NC-13.	Gazikhali	90
NC-14.	Goallar Khal	90
NC-15.	Chatal	91
NC-16.	Chapai	91
NC-17.	Chilai	92
NC-18.	Joypara Khal	92
NC-19.	Jharkata	93
NC-20.	Jinjiram*	93
NC-21.	Jhinai	94
NC-22.	Tungi Khal	94
NC-23.	Tanki Khal	95
NC-24.	Taltala Khal	95
NC-25.	Turag	96
NC-26.	Tulashikhali Khal	96
NC-27.	Dhaleswari	97
NC-28.	Nagda Khal	98
NC-29.	Nangla	98
NC-30.	Naljuri Khal	99
NC-31.	Nangli	99
NC-32.	Padma	100
NC-33.	Pagaria-Shila	101
NC-34.	Paruli Khal	101
NC-35.	Paharia	102
NC-36.	Old Dhaleswari	102

# **Index of Rivers of North Central Region**

\*Transboundary River

BWDB Id	River	Page Number
NC-37.	Old Brahmaputra	103
NC-38.	Pungli	104
NC-39.	Bangshi	104
NC-40.	Bangshi (Savar)	105
NC-41.	Brahmaputra (Narsingdi-Munshiganj)	105
NC-42.	Baksatra	106
NC-43.	Bajja-Medhua	106
NC-44.	Banar Upper	107
NC-45.	Banar Lower	107
NC-46.	Balu	108
NC-47.	Buriganga	109
NC-48.	Bairan	110
NC-49.	Boshkhalir Khal	110
NC-50.	Mora Jinjiram	111
NC-51.	Mahari	111
NC-52.	Menikhali	112
NC-53.	Labundha	112
NC-54.	Louhajang	113
NC-55.	Sitalakhya	113
NC-56.	Saldha	114
NC-57.	Suti	114
NC-58.	Sutia	115
NC-59.	Sonakhali Khal	115
NC-60.	Hai	116
NC-61.	Haridoya	116

\*Transboundary River

AIMAN-AKHILA RIVER; BWDB Id: NC-1 Non-tidal, Seasonal River						
OFFTAKE	OUTFALL	TRAVEL PATH	DESCRIPTION	DISCHARGE	<b>BWDB STATION</b>	
Hilly Area/ River/ Haor/ Baor/ Beel:	River/ Haor/ Baor/ Beel/Sea:	Jamalpur Sadar Upazila of Jamalpur	Length: 61 km	•Flow Less Months: January-April	•Waterlevel: N/A •Discharge: N/A	
Old Brahmaputra River	Khiro (Trishal) River	District; Fulbaria, Muktagachha, Trishal,	Width:	•Low Flow Months (Dry Season): N/A	•Sediment Discharge: N/A	
<b>Location:</b> Jamalpur Sadar Upazila of Jamalpur District	<b>Location:</b> Fulbaria Upazila of Mymensingh District	Muktagachna, Trisnal, Mymensingh Sadar Upazila of Mymensingh District Muktagachna, Trisnal, Lowest: 10 m Highest: 91 m Average: 52 m		<ul> <li>High Flow Months</li> <li>(Monsoon Season): July-</li> <li>September</li> <li>River Bank Overflow</li> </ul>	•Salinity: N/A •Water Quality: N/A •Cross-Section: N/A	
TRIBUTARY	DISTRIBUTARY	BRANCH	<b>Nature:</b> Meandering; Flood	<b>Due to Normal Flood:</b> No		
Х	Aiman-Mobari	Х	flow slope 6 cm/km			
		AIMAN-MOBARI R Non-tidal,	RIVER; BWDB Id Seasonal River	l: NC-2		
OFFTAKE	OUTFALL	TRAVEL PATH	DESCRIPTION	DISCHARGE	<b>BWDB STATION</b>	
Hilly Area/ River/ Haor/ Baor/ Beel:	River/ Haor/ Baor/ Beel/Sea:		Length: 23 km	•Flow Less Months: January-April	•Waterlevel: N/A •Discharge: N/A	
Aiman-Akhila River	Banar Upper River	Jamalpur Sadar Upazila of Jamalpur	XX72 J4L -	•Low Flow Months (Dry Season): N/A	•Sediment Discharge: N/A	
<b>Location:</b> Muktagachha Upazila of Mymensingh District	<b>Location:</b> Muktagachha Upazila of Mymensingh District	Opacha of standaparDistrict; MuktagachhaUpazila ofMymensingh DistrictWidth:Lowest: 22 mHighest: 112 mAverage: 59 m	<ul> <li>High Flow Months (Monsoon Season): July- September •River Bank Overflow Due to Normal Flood: </li> </ul>	•Salinity: N/A •Water Quality: N/A •Cross-Section: N/A		
TRIBUTARY	DISTRIBUTARY	BRANCH	Nature:	Yes		
Х	Х	Х	Meandering			

ARIAL KHAN (NARSINGDI) RIVER; BWDB Id: NC-3 Tidal, Perennial River						
OFFTAKE	OUTFALL	TRAVEL PATH	DESCRIPTION	DISCHARGE	<b>BWDB STATION</b>	
Hilly Area/ River/ Haor/ Baor/ Beel:	River/ Haor/ Baor/ Beel/Sea:	Katiadi, Kuliar Char Upazila of	Length: 19 km	•Flow Less Months: N/A •Low Flow Months (Dry	•Waterlevel: N/A •Discharge: N/A	
Old Brahmaputra River	Meghna Upper River	Kishoreganj; Monohardi, Raipura,	Lowest: 21 m	Season): February-April •High Flow Months (Monsoon Season): July- September •River Bank Overflow Due to Normal Flood: No •Highest tidal range 0.40 m	•Sediment Discharge: N/A •Salinity: N/A •Water Quality: N/A •Cross-Section: N/A	
<b>Location:</b> Katiadi Upazila of Kishoreganj District	<b>Location:</b> Narsingdi Sadar Upazila of Narsingdi District	Shibpur, Narsingdi Sadar Upazila of Narsingdi				
TRIBUTARY	DISTRIBUTARY	BRANCH	Nature:			
x	Х	Х	Meandering			
	ICH	AMATI (MANIKGA Non-tidal,	NJ) RIVER; BWI Perennial River	DB Id: NC-4		
OFFTAKE	OUTFALL	TRAVEL PATH	DESCRIPTION	DISCHARGE	<b>BWDB STATION</b>	
Hilly Area/ River/ Haor/ Baor/ Beel:	River/ Haor/ Baor/	Daulatpur, Ghior, Harirampur, Manikganj	Length: 129 km	•Flow Less Months: N/A •Low Flow Months (Dry	•Waterlevel: N/A •Discharge: N/A	
Brahmaputra- Jamuna River	Beel/Sea: Padma River	Sadar, Shivalaya Upazila of Manikganj;	Width:	Season): February-April •High Flow Months	•Sediment Discharge: N/A	
<b>Location:</b> Daulatpur Upazila of Manikganj District	<b>Location:</b> Lohajang Upazila of Munshiganj District	Keraniganj, Nawabganj Upazila of Dhaka; Lohajang, Serajdikhan, Sreenagar Upazila of Munshiganj	Lowest: 25 m Highest: 117 m Average: 72 m	(Monsoon Season): July- September •River Bank Overflow Due to Normal Flood: Yes	•Salinity: N/A •Water Quality: N/A •Cross-Section: N/A	
TRIBUTARY	DISTRIBUTARY	BRANCH	Nature:			
Joypara Khal, Ilishmari	Ichamati (Serajdikhan)	х	Meandering, Flood flow slope 3 cm/km			

ICHAMATI (SERAJDIKHAN) RIVER; BWDB Id: NC-5 Tidal, Perennial River						
OFFTAKE	OUTFALL	TRAVEL PATH	DESCRIPTION	DISCHARGE	<b>BWDB STATION</b>	
Hilly Area/ River/ Haor/ Baor/ Beel: Ichamati	<b>River/ Haor/ Baor/</b> <b>Beel/Sea:</b> Dhaleswari River	Munshiganj Sadar, Serajdikhan, Tongibari Upazila of	Length: 36 km Width:	•Flow Less Months: N/A •Low Flow Months (Dry Season): February-April	•Waterlevel: N/A •Discharge: N/A •Sediment Discharge:	
(Manikganj) River Location: Serajdikhan Upazila of Munshiganj District	<b>Location:</b> Narayanganj Sadar Upazila of Narayanganj District	Munshiganj District; Narayanganj Sadar Upazila of Narayanganj District	Lowest: 31 m Highest: 340 m Average: 152 m	<ul> <li>High Flow Months (Monsoon Season): July- September •River Bank Overflow Due to Normal Flood: Yes </li> </ul>	N/A •Salinity: N/A •Water Quality: N/A •Cross-Section: N/A	
TRIBUTARY	DISTRIBUTARY	BRANCH	Nature:	•Highest tidal range 0.50 m		
Taltala Khal	Х	Х	Meandering			
			VER; BWDB Id	l: NC-6		
OFFTAKE	OUTFALL	TRAVEL PATH	DESCRIPTION	DISCHARGE	<b>BWDB STATION</b>	
Hilly Area/ River/ Haor/ Baor/ Beel:	River/ Haor/ Baor/ Beel/Sea:		Length: 11 km	•Flow Less Months: January-April	•Waterlevel: N/A •Discharge: N/A	
Padma River	Ichamati (Manikganj) River	Dohar, Nawabganj Upazila of Dhaka	Width: Lowest: 20 m Highest: 152 m Average: 75 m	•Low Flow Months (Dry Season): N/A	•Sediment Discharge: N/A	
<b>Location:</b> Dohar Upazila of Dhaka District	<b>Location:</b> Nawabganj Upazila of Dhaka District	District		•High Flow Months (Monsoon Season): July- September	•Salinity: N/A •Water Quality: N/A •Cross-Section: N/A	
TRIBUTARY	DISTRIBUTARY	BRANCH	Nature:	•River Bank Overflow Due to Normal Flood: No		
X	Х	Х	Meandering	Due to Mormai Flood, NO		

ALONGJANI RIVER; BWDB Id: NC-7 Non-tidal, Seasonal River						
OFFTAKE	OUTFALL	TRAVEL PATH	DESCRIPTION	DISCHARGE	<b>BWDB STATION</b>	
Hilly Area/ River/ Haor/ Baor/ Beel:	River/ Haor/ Baor/ Beel/Sea:	Delduar, Nagarpur, Mirzapur, Tangail	Length: 33 km	•Flow Less Months: January-April	•Waterlevel: N/A •Discharge: N/A	
Dhaleswari River	Louhajang River	Sadar Upazila of	Width:	•Low Flow Months (Dry Season): N/A	N/A •Salinity: N/A	
<b>Location:</b> Tangail Sadar Upazila of Tangail District	<b>Location:</b> Delduar Upazila of Tangail District	Tangail District; Dhamrai Upazila of Dhaka district	Highest: 81 m	•High Flow Months (Monsoon Season): July-		
TRIBUTARY	DISTRIBUTARY	BRANCH	Nature:	•River Bank Overflow		
х	х	Х	Meandering, Flood flow slope 12 cm/km	<b>Due to Normal Flood:</b> Yes		
			IVER; BWDB Id: ] I, Perennial River	NC-8		
OFFTAKE	OUTFALL	TRAVEL PATH	DESCRIPTION	DISCHARGE	<b>BWDB STATION</b>	
Hilly Area/ River/ Haor/ Baor/ Beel:	River/ Haor/ Baor/ Beel/Sea:	Munshiganj Sadar,	Length: 31 km	•Flow Less Months: N/A	•Waterlevel: N/A •Discharge: N/A	
Meghna (Upper) River	Padma River	Tongibari Upazila of Munshiganj	Width:	•Low Flow Months (Dry Season): January-April	•Sediment Discharge: N/A	
<b>Location:</b> Matlab Uttar Upazila of Chandpur District	<b>Location:</b> Munshiganj Sadar Upazila of Munshiganj District	District; Matlab Uttar Upazila of Chandpur District	Lowest: 44 m Highest: 267 m Average: 98 m	<ul> <li>High Flow Months (Monsoon Season): July- September</li> <li>River Bank Overflow</li> </ul>	•Salinity: N/A •Water Quality: N/A •Cross-Section: N/A	
TRIBUTARY	DISTRIBUTARY	BRANCH	Nature:	<b>Due to Normal Flood:</b> Yes		
Х	Х	Х	Meandering	100		

KALIGANGA (MANIKGANJ) RIVER; BWDB Id: NC-9 Non-tidal, Seasonal River						
OFFTAKE	OUTFALL	TRAVEL PATH	DESCRIPTION	DISCHARGE	<b>BWDB STATION</b>	
Hilly Area/ River/ Haor/ Baor/ Beel:	River/ Haor/ Baor/ Beel/Sea:	Ghior, Manikganj Sadar, Singair,	Length: 78 km	•Flow Less Months: January-April	•Waterlevel: SW 137A- Taraghat (NTWL)	
Dhaleswari River	Dhaleswari River	Saturia Upazila of Manikganj District;	Width:	•Low Flow Months (Dry Season): N/A	•Discharge: SW 137A- Taraghat (NTQ) •Sediment Discharge: SW 137A-Taraghat •Salinity: N/A •Water Quality: N/A •Cross-Section: RMKG # 1-10	
<b>Location:</b> Saturia Upazila of Manikganj District	<b>Location:</b> Keraniganj Upazila of Dhaka District	Nawabganj, Nawabganj, Keraniganj Upazila of Dhaka District	Highest: 338 m	<ul> <li>High Flow Months</li> <li>(Monsoon Season): July-September</li> <li>River Bank Overflow</li> <li>Due to Normal Flood: Yes</li> </ul>		
TRIBUTARY	DISTRIBUTARY	BRANCH	<b>Nature:</b> Meandering, Flood flow slope 6 cm/km			
Old Dhaleswari, Gangdubi	X	Х				
	ŀ	•	L) <b>RIVER; BWDI</b> dal, Seasonal River	B Id: NC-10		
OFFTAKE	OUTFALL	TRAVEL PATH	DESCRIPTION	DISCHARGE	<b>BWDB STATION</b>	
Hilly Area/ River/	<b>River/ Haor/</b>		Length: 45 km	•Flow Less Months:	•Waterlevel: N/A •Discharge: N/A •Sediment Discharge: N/A	
Haor/ Baor/ Beel: Banar Upper River	Baor/ Beel/Sea: Sutia River	Fulbaria, Gaffargaon, Trishal	Width:	January-April •Low Flow Months (Dry Season): N/A •High Flow Months (Monsoon Season): July- September •River Bank Overflow		
<b>Location:</b> Fulbaria Upazila of Mymensingh District	<b>Location:</b> Gaffargaon Upazila of Mymensingh District	Upazila of Mymensingh District	Lowest: 36 m Highest: 84 m Average: 54 m		•Salinity: N/A •Water Quality: N/A •Cross-Section: N/A	
TRIBUTARY	DISTRIBUTARY	BRANCH	Nature:	Due to Normal Flood:		
Mahari, Aiman- Akhila	Х	Х	Meandering, Flood flow slope 5 cm/km	Yes		

KHIRO (BHALUKA) RIVER; BWDB Id: NC-11 Non-tidal, Perennial River					
OFFTAKE	OUTFALL	TRAVEL PATH	DESCRIPTION	DISCHARGE	<b>BWDB STATION</b>
Hilly Area/ River/	River/ Haor/ Baor/	Bhaluka, Gaffargaon	Length: 46 km	•Flow Less Months: N/A •Low Flow Months (Dry	•Waterlevel: N/A •Discharge: N/A
Haor/ Baor/ Beel: Lowland	Beel/Sea: Banar Lower River	Upazila of Mymensingh District;	Width:	Season): February-April	•Sediment Discharge: N/A •Salinity: N/A •Water Quality: N/A •Cross-Section: N/A
<b>Location:</b> Bhaluka Upazila of Mymensingh District	<b>Location:</b> Sreepur Upazila of Gazipur District	Kapasia, Sreepur Upazila of Gazipur District	Lowest: 42 m Highest: 66 m Average: 53 m	Sellenner	
TRIBUTARY	DISTRIBUTARY	BRANCH	<b>Nature:</b> Meandering,	No	
Baksatra, Bajja- Medhua	X	Х	Flood flow slope 0.125 cm/km		
		GANGDUBI RIV Non-tidal,	ER; BWDB Id: 1 Seasonal River	NC-12	
OFFTAKE	OUTFALL	TRAVEL PATH	DESCRIPTION	DISCHARGE	<b>BWDB STATION</b>
Hilly Area/ River/ Haor/ Baor/ Beel:	River/ Haor/ Baor/ Beel/Sea:		Length: 28 km	•Flow Less Months: February-April	•Waterlevel: N/A •Discharge: N/A
Old Dhaleswari River	Kaliganga (Manikganj) River	Ghior, Shivalaya, Manikganj Sadar	<b>Width:</b> Lowest: 24 m Highest: 59 m Average: 45 m	•Low Flow Months (Dry Season): N/A	•Sediment Discharge: N/A
<b>Location:</b> Ghior Upazila of Manikganj District	<b>Location:</b> Manikganj Sadar Upazila of Manikganj District	Upazila of Manikganj District		September; •River Bank Overflow	•Salinity: N/A •Water Quality: N/A •Cross-Section: N/A
TRIBUTARY	DISTRIBUTARY	BRANCH	Nature:	<b>Due to Normal Flood:</b> No	
X	X	Х	Meandering		

GAZIKHALI RIVER; BWDB Id: NC-13 Non-tidal, Seasonal River						
OFFTAKE	OUTFALL	TRAVEL PATH	DESCRIPTION	DISCHARGE	<b>BWDB STATION</b>	
Hilly Area/ River/ Haor/ Baor/ Beel:	River/ Haor/ Baor/ Beel/Sea:	Saturia, Singair, Manikganj Sadar	Length: 48 km	•Flow Less Months: January-April	•Waterlevel: SW 304- Gazikhali (NTWL)	
Dhaleswari River	Dhaleswari River	Upazila of	Width:	•Low Flow Months (Dry Season): N/A	•Discharge: N/A •Sediment Discharge: N/A •Salinity: N/A •Water Quality: N/A •Cross-Section: N/A	
<b>Location:</b> Saturia Upazila of Manikganj District	<b>Location:</b> Singair Upazila of Manikganj District	Manikganj District; Dhamrai, Savar Upazila of Dhaka District	Lowest: 36 m Highest: 81 m Average: 52 m Nature: Meandering, Flood flow slope 5 cm/km	•High Flow Months (Monsoon Season): July- September •River Bank Overflow		
TRIBUTARY	DISTRIBUTARY	BRANCH		<b>Due to Normal Flood:</b> Yes		
Х	Х	Х				
	G	GOALLAR KHAL Non-tida	RIVER; BWDB I	d: NC-14		
OFFTAKE	OUTFALL	TRAVEL PATH	DESCRIPTION	DISCHARGE	<b>BWDB STATION</b>	
Hilly Area/ River/ Haor/ Baor/ Beel:	River/ Haor/ Baor/ Beel/Sea:	Mirzapur, Sakhipur	Length: 24 km	•Flow Less Months: January-April	•Waterlevel: N/A •Discharge: N/A	
Lowland	Turag River	Upazila of Tangail District; Kaliakair	Width: Lowest: 24 m Highest: 47 m Average: 34 m	•Low Flow Months (Dry Season): N/A •High Flow Months	•Sediment Discharge: N/A •Salinity: N/A	
<b>Location:</b> Mirzapur Upazila of Tangail District	<b>Location:</b> Kaliakair Upazila of Gazipur District	Upazila of Gazipur District		(Monsoon Season): June- September •River Bank Overflow	•Water Quality: N/A •Cross-Section: N/A	
TRIBUTARY	DISTRIBUTARY	BRANCH	Nature:	<b>Due to Normal Flood:</b> Yes		
Х	Х	Х	Meandering			

CHATAL RIVER; BWDB Id: NC-15 Non-tidal, Seasonal River							
OFFTAKE	OUTFALL	TRAVEL PATH	DESCRIPTION	DISCHARGE	<b>BWDB STATION</b>		
Hilly Area/ River/ Haor/ Baor/ Beel: Brahmaputra-Jamuna River	<b>River/ Haor/ Baor/</b> <b>Beel/Sea:</b> Jhinai River	Islampur, Melandaha, Madarganj	Length: 34 km Width: Lowest: 37 m	•Flow Less Months: January-April •Low Flow Months (Dry Season): N/A	•Waterlevel: N/A •Discharge: N/A •Sediment Discharge: N/A		
<b>Location:</b> Islampur Upazila of Jamalpur District	<b>Location:</b> Madarganj Upazila of Jamalpur District	Upazila of Jamalpur District	Highest: 133 m Average: 82 m	•High Flow Months (Monsoon Season): July- September	•Salinity: N/A •Water Quality: N/A •Cross-Section: N/A		
TRIBUTARY	DISTRIBUTARY	BRANCH	Nature: Meandering, Flood flow slope 1 cm/km	•River Bank Overflow Due to Normal Flood: Yes			
Х	X	Х					
	CHAPAI RIVER; BWDB Id: NC-16 Non-tidal, Seasonal River						
OFFTAKE	OUTFALL	TRAVEL PATH	DESCRIPTION	DISCHARGE	<b>BWDB STATION</b>		
Hilly Area/ River/ Haor/ Baor/ Beel: Jhinai River	River/ Haor/ Baor/ Beel/Sea: Hai River	Kalihati Upazila of Tangail District	Length: 11 km Width:	•Flow Less Months: January-April •Low Flow Months (Dry Season): N/A	•Waterlevel: N/A •Discharge: N/A •Sediment Discharge: N/A		
<b>Location:</b> Kalihati Upazila of Tangail District	<b>Location:</b> Kalihati Upazila of Tangail District		Lowest: 22 m Highest: 42 m Average: 32 m	<ul> <li>High Flow Months (Monsoon Season): July- September •River Bank Overflow </li> </ul>	•Salinity: N/A •Water Quality: N/A •Cross-Section: N/A		
TRIBUTARY	DISTRIBUTARY	BRANCH	Nature:	<b>Due to Normal Flood:</b> Yes			
X	X	X	Meandering				

CHILAI RIVER; BWDB Id: NC-17 Non-tidal, Seasonal River						
OFFTAKE	OUTFALL	TRAVEL PATH	DESCRIPTION	DISCHARGE	<b>BWDB STATION</b>	
Hilly Area/ River/ Haor/ Baor/ Beel: Lowland	<b>River/ Haor/ Baor/</b> Beel/Sea: Balu River	Sreepur, Gazipur	Length: 23 km Width:	•Flow Less Months: January-April •Low Flow Months (Dry Season): N/A	•Waterlevel: N/A •Discharge: N/A •Sediment Discharge: N/A	
<b>Location:</b> Sreepur Upazila of Gazipur District	<b>Location:</b> Gazipur Sadar Upazila of Gazipur District	Sadar Upazila of Gazipur District	pazila of CDistrict Lowest: 16 m Highest: 29 m Average: 23 m	•High Flow Months (Monsoon Season): July- September •River Bank Overflow	•Salinity: N/A •Water Quality: N/A •Cross-Section: N/A	
TRIBUTARY	DISTRIBUTARY	BRANCH	Nature:	Due to Normal Flood: Yes		
Х	Х	Х	Meandering			
JOYPARA KHAL RIVER; BWDB Id: NC-18 Non-tidal, Seasonal River						
OFFTAKE	OUTFALL	TRAVEL PATH	DESCRIPTION	DISCHARGE	<b>BWDB STATION</b>	
Hilly Area/ River/	River/ Haor/ Baor/ Beel/Sea:		Length: 14 km	•Flow Less Months: January-April	•Waterlevel: N/A •Discharge: N/A	
Haor/ Baor/ Beel: Padma River	Ichamati (Manikganj) River	Dohar, Nawabganj Upazila of Dhaka	Width: Lowest: 31 m Highest: 56 m Average: 38 m•Low Flow Months (Dry Season): N/A •High Flow Months (Monsoon Season): July- September •River Bank Overflow Due to Normal Flood: Yes	•Sediment Discharge: N/A •Salinity: N/A		
<b>Location:</b> Dohar Upazila of Dhaka District	<b>Location:</b> Nawabganj Upazila of Dhaka District	District		September •River Bank Overflow	•Water Quality: N/A •Cross-Section: N/A	
TRIBUTARY	DISTRIBUTARY	BRANCH	Nature:			
X	X	X	Meandering			

	JHARKATA RIVER; BWDB Id: NC-19 Non-tidal, Perennial River								
OFFTAKE	OUTFALL	TRAVEL PATH	DESCRIPTION	DISCHARGE	<b>BWDB STATION</b>				
Hilly Area/ River/ Haor/ Baor/ Beel: Jhinai River	<b>River/ Haor/</b> <b>Baor/ Beel/Sea:</b> Brahmaputra- Jamuna River	Sarishabari Upazila	Length: 20 km Width:	•Flow Less Months: N/A •Low Flow Months (Dry Season): February-April •High Flow Months	•Waterlevel: SW 48- Jagannathganj, 134A- Baushi Bridge (NTWL) •Discharge: N/A				
<b>Location:</b> Sarishabari Upazila of Jamalpur District	<b>Location:</b> Sarishabari Upazila of Jamalpur District	of Jamalpur District	Highest: 235 m Average: 132 mSeptember •River Bank Overflow Due to Normal Flood: YesBRANCHNature:	•River Bank Overflow Due to Normal Flood:	•Sediment Discharge: N/A •Salinity: N/A •Water Quality: N/A •Cross-Section: N/A				
TRIBUTARY	DISTRIBUTARY	BRANCH		105	Cross-Section. IV/A				
x	Х	Х	Meandering, Flood flow slope 2 cm/km						
			VER; BWDB Id: , Non-tidal, Perennial						
OFFTAKE	OUTFALL	TRAVEL PATH	DESCRIPTION	DISCHARGE	<b>BWDB STATION</b>				
Hilly Area/ River/ Haor/ Baor/ Beel:	<b>River/ Haor/</b> <b>Baor/ Beel/Sea:</b> Old Brahmaputra	Char Rajibpur, Raomari Upazila of	Length: 55 km	•Flow Less Months: N/A •Low Flow Months (Dry Season): February-April	•Waterlevel: SW 223- Gowalkanda (NTWL) •Discharge: N/A				
India	River	Kurigram District; Phulchhari Upazila of	Width:	•High Flow Months	•Sediment Discharge:				
<b>Location:</b> Raomari Upazila of Kurigram District	<b>Location:</b> Dewanganj Upazila of Jamalpur District	Gaibandha District; Dewanganj Upazila of Jamalpur District	Lowest: 87 m Highest: 143 m Average: 107 m	<ul> <li>(Monsoon Season): July-September</li> <li>•River Bank Overflow</li> <li>Due to Normal Flood:</li> </ul>	N/A •Salinity: N/A •Water Quality: N/A •Cross-Section: N/A				
TRIBUTARY	DISTRIBUTARY	BRANCH	Nature:	Yes					
x	Mora Jinjiram	х	Meandering						

JHINAI RIVER; BWDB Id: NC-21 Non-tidal, Seasonal River								
OFFTAKE	OUTFALL	TRAVEL PATH	DESCRIPTION	DISCHARGE	<b>BWDB STATION</b>			
Hilly Area/ River/ Haor/ Baor/ Beel: Old Brahmaputra River	<b>River/ Haor/</b> <b>Baor/ Beel/Sea:</b> Bangshi River	Islampur, Jamalpur Sadar, Melandaha Upazila of Jamalpur	Length: 133 km Width:	•Flow Less Months: January-April •Low Flow Months (Dry Season): N/A	•Waterlevel: SW 134B- Offtake of Jhinai, 134A- Baushi Bridge, 134- Jukerchar (NTWL)			
<b>Location:</b> Melandaha Upazila of Jamalpur District	<b>Location:</b> Kalihati Upazila of Tangail District	District; Bhuyapur, Ghatail, Kalihati, Dhanbari Upazila of Tangail District	Lowest: 35 m Highest: 107 m Average: 76 m	•High Flow Months (Monsoon Season): July-September •River Bank Overflow	•Discharge: SW 134- Jukerchar, 134A-Baushi Bridge (NTQ) •Sediment Discharge: N/A			
TRIBUTARY	DISTRIBUTARY	BRANCH	<b>Nature:</b> Meandering, Flood	<b>Due to Normal Flood:</b> Yes	•Salinity: N/A •Water Quality: N/A			
Chatal	Jharkata, Chapai	Bairan	flow slope 7 cm/km		•Cross-Section: N/A			
			RIVER; BWDB Id al, Seasonal River	: NC-22				
OFFTAKE	OUTFALL	TRAVEL PATH	DESCRIPTION	DISCHARGE	<b>BWDB STATION</b>			
Hilly Area/ River/ Haor/ Baor/ Beel:	River/ Haor/ Baor/ Beel/Sea:	Savar Upazila of Dhaka District; Dakshinkhan, Turag,	Length: 15 km	•Flow Less Months: January-April •Low Flow Months	•Waterlevel: SW 299- Tongi (TDWL) •Discharge: SW 299-Tongi			
Turag River Location: Savar Upazila of Dhaka District	Balu River Location: Uttar Khan Thana of Dhaka City	Uttar Khan, Uttara Thana of Dhaka City; Gazipur Sadar Upazila of Gazipur District	<b>Width:</b> Lowest: 31 m Highest: 70 m Average: 55 m	(Dry Season): N/A •High Flow Months (Monsoon Season): July-September •River Bank Overflow	(TDQ) •Sediment Discharge: N/A •Salinity: N/A •Water Quality: SW 299- Tongi			
TRIBUTARY	DISTRIBUTARY	BRANCH	Nature:	<b>Due to Normal Flood:</b> Yes	•Cross-Section: N/A			
x	Х	Х	Meandering	•Highest tidal range 0.30 m				

TANKI KHAL RIVER; BWDB Id: NC-23 Non-tidal, Seasonal River							
OFFTAKE	OUTFALL	TRAVEL PATH	DESCRIPTION	DISCHARGE	<b>BWDB STATION</b>		
Hilly Area/ River/ Haor/ Baor/ Beel:	River/ Haor/ Baor/ Beel/Sea:		Length: 7 km	•Flow Less Months: January-April	•Waterlevel: N/A •Discharge: N/A		
Lowland	Bangshi River	Sakhipur Upazila of	Width:	•Low Flow Months (Dry Season): N/A	•Sediment Discharge: N/A		
<b>Location:</b> Sakhipur Upazila of Tangail District	<b>Location:</b> Sakhipur Upazila of Tangail District	Tangail District	Lowest: 32 m Highest: 64 m Average: 43 m	•High Flow Months (Monsoon Season): July- September	•Salinity: N/A •Water Quality: N/A •Cross-Section: N/A		
TRIBUTARY	DISTRIBUTARY	BRANCH	Nature:	•River Bank Overflow Due			
X	Х	Х	Meandering	to Normal Flood: Yes			
	]	TALTALA KHAL Non-tida	RIVER; BWDB	Id: NC-24			
OFFTAKE	OUTFALL	TRAVEL PATH	DESCRIPTION	DISCHARGE	<b>BWDB STATION</b>		
Hilly Area/ River/ Haor/ Baor/ Beel:	River/ Haor/ Baor/ Beel/Sea:	Labeiran Tanaihari	Length: 13 km	•Flow Less Months: N/A •Low Flow Months (Dry	•Waterlevel: N/A •Discharge: N/A		
Padma River	Ichamati (Serajdikhan) River	Lohajang, Tongibari Upazila of Munshigani Districti	Width:	Season): February-April •High Flow Months	•Sediment Discharge: N/A		
<b>Location:</b> Lohajang Upazila of Munshiganj District	<b>Location:</b> Narayanganj Sadar Upazila of Narayanganj District	Munshiganj District; Narayanganj Sadar Upazila of Narayanganj District	Lowest: 75 m Highest: 111 m Average: 90 m	<ul> <li>(Monsoon Season): July-September</li> <li>•River Bank Overflow Due to Normal Flood: Yes</li> </ul>	•Salinity: N/A •Water Quality: N/A •Cross-Section: N/A		
TRIBUTARY	DISTRIBUTARY	BRANCH	Nature:				
x	х	Х	Meandering				

TURAG RIVER; BWDB Id: NC-25 Non-tidal, Perennial River								
OFFTAKE	OUTFALL	TRAVEL PATH	DESCRIPTION	DISCHARGE	<b>BWDB STATION</b>			
Hilly Area/ River/ Haor/ Baor/ Beel: Bangshi River	<b>River/ Haor/</b> <b>Baor/ Beel/Sea:</b> Buriganga River	Kaliakair, Gazipur Sadar Upazila of Gazipur District;	Length: 62 km Width:	•Flow Less Months: N/A •Low Flow Months	•Waterlevel: SW 301- Kaliakair (NTWL), 302- Mirpur (TDWL)			
<b>Location:</b> Kaliakair Upazila of Gazipur District	<b>Location:</b> Savar Upazila of Dhaka District	Savar Upazila of Dhaka District; Turag Thana of Dhaka City	Lowest: 48 m Highest: 111 m Average: 82 m	<ul> <li>(Dry Season): February- April</li> <li>•High Flow Months</li> <li>(Monsoon Season):</li> </ul>	•Discharge: SW 301- Kaliakair (NTQ), 302- Mirpur (TDQ) •Sediment Discharge: N/A			
TRIBUTARY	DISTRIBUTARY	BRANCH	Nature:	July-September •River Bank Overflow	•Salinity: N/A •Water Quality: N/A			
Bangshi (Savar), Salda, Labundha, Goallar Khal	Tungi Khal, Buriganga	Х	Nature: Meandering, Flood flow slope 2 cm/km	Due to Normal Flood:	•Cross-Section: RMTUR # 1-12			
	Τ	J <b>LASHIKHALI KH</b> Tidal	[AL RIVER; BW] , Seasonal River	DB Id: NC-26				
OFFTAKE	OUTFALL	TRAVEL PATH	DESCRIPTION	DISCHARGE	<b>BWDB STATION</b>			
Hilly Area/ River/ Haor/ Baor/ Beel:	River/ Haor/ Baor/ Beel/Sea:	Serajdikhan Upazila	Length: 5 km	•Flow Less Months: January-April •Low Flow Months	•Waterlevel: N/A •Discharge: N/A •Sediment Discharge: N/A			
Ichamati (Manikganj) River	Ichamati (Manikganj) River	of Munshiganj District; Nawabganj	Width:	(Dry Season): N/A •High Flow Months	•Salinity: N/A •Water Quality: N/A			
<b>Location:</b> Serajdikhan Upazila of Munshiganj District	<b>Location:</b> Serajdikhan Upazila of Munshiganj District	Upazila of Dhaka District	Lowest: 26 m Highest: 82 m Average: 46 m	<ul> <li>(Monsoon Season):</li> <li>July-September</li> <li>•River Bank Overflow</li> <li>Due to Normal Flood:</li> </ul>	•Cross-Section: N/A			
TRIBUTARY	DISTRIBUTARY	BRANCH	Nature:	Yes				
x	х	х	Meandering					

DHALESWARI RIVER; BWDB Id: NC-27 Tidal, Perennial River								
OFFTAKE	OUTFALL	TRAVEL PATH	DESCRIPTION	DISCHARGE	<b>BWDB STATION</b>			
Hilly Area/ River/ Haor/ Baor/ Beel:	River/ Haor/ Baor/ Beel/Sea:	Kalihati, Tangail Sadar, Delduar of	Length: 292 km	•Flow Less Months: N/A •Low Flow Months (Dry	•Waterlevel: SW 68A- Elashin, 68-Tilli, 68.5-Jagir (Dhaleswari			
Brahmaputra- Jamuna River	Meghna (Upper) River	Tangail District; Saturia, Singair, Manikganj Sadar of Manikganj District;		Season): February-April •High Flow Months (Monsoon Season): July-	Bridge), 303-Brangail (NTWL), 69-Savar, 70-Kolatia,			
<b>Location:</b> Kalihati Upazila of Tangail District	<b>Location:</b> Gazaria Upazila of Munshiganj District	Dhamrai, Keraniganj of Dhaka District; Bandar, Narayanganj Sadar of Narayanganj District; Munshiganj Sadar, Gazaria of Munshiganj District	Width: Lowest: 50 m Highest: 248 m Average: 144 m	<ul> <li>•River Bank Overflow Due to Normal Flood: Yes</li> <li>•Highest tidal range 0.50 m</li> </ul>	<ul> <li>70-Kolatla,</li> <li>71A-Rikabi Bazar,</li> <li>71-Kolagachia (TDWL)</li> <li>•Discharge: SW 68.5-Jagir (Dhaleswari Bridge) (NTQ)</li> <li>•Sediment Discharge: N/A</li> <li>•Salinity: N/A</li> </ul>			
TRIBUTARY	DISTRIBUTARY	BRANCH						
Bangshi, Buriganga, Sitalakhya, Ichamati (Serajdikhan)	Pungli, Alongjani, Louhajang, Bangshi (Savar)	Kaliganga (Manikganj), Gazikhali	Nature: Meandering, Flood flow slope 4 cm/km	Meandering, Flood flow slope		•Water Quality: SW 69- Savar, 70-Kolatia •Cross-Section: RMD # 1-23		

NAGDA KHAL RIVER; BWDB Id: NC-28 Non-tidal, Seasonal River								
OFFTAKE	OUTFALL	TRAVEL PATH	DESCRIPTION	DISCHARGE	<b>BWDB STATION</b>			
Hilly Area/ River/ Haor/ Baor/ Beel:	River/ Haor/ Baor/ Beel/Sea:	Palash Upazila of Narsingdi District;	Length: 21 kmJanuary-April•Disch•Low Flow Months (Dry•Sedin		•Waterlevel: N/A •Discharge: N/A •Sediment Discharge:			
Sitalakhya River	Balu River	Gazipur Sadar,	Width:	Season): N/A •High Flow Months	N/A •Salinity: N/A			
<b>Location:</b> Palash Upazila of Narsingdi District	<b>Location:</b> Gazipur Sadar Upazila of Gazipur District	Kaliganj Upazila of Gazipur District	Aliganj Upazila of Gazipur DistrictLowest: 25 m Highest: 52 m Average: 36 m• H (M Set	(Monsoon Season): July- September •River Bank Overflow	•Water Quality: N/A •Cross-Section: N/A			
TRIBUTARY	DISTRIBUTARY	BRANCH	Nature:	Noturo	: Due to Normal Flood: No			
X	X	X	Meandering	110				
		NANGLA RIVE Non-tidal,	R; BWDB Id: N Seasonal River	C-29				
OFFTAKE	OUTFALL	TRAVEL PATH	DESCRIPTION	DISCHARGE	<b>BWDB STATION</b>			
Hilly Area/ River/ Haor/ Baor/ Beel:	River/ Haor/ Baor/ Beel/Sea:		Length: 38 km	•Flow Less Months: January-April	•Waterlevel: N/A •Discharge: N/A			
Lowland	Hai River	Ghatail, Kalihati Upazila of Tangail	Width:	•Low Flow Months (Dry Season): N/A	•Sediment Discharge: N/A			
<b>Location:</b> Ghatail Upazila of Tangail District	<b>Location:</b> Kalihati Upazila of Tangail District	Upazila of Tangail District	Lowest: 41 m Highest: 69 m Average: 51 m	•High Flow Months (Monsoon Season): July- September •River Bank Overflow	•Salinity: N/A •Water Quality: N/A •Cross-Section: N/A			
TRIBUTARY	DISTRIBUTARY	BRANCH	Nature:	Due to Normal Flood:				
X	X	Х	Meandering	Yes				

NALJURI KHAL RIVER; BWDB Id: NC-30 Non-tidal, Seasonal River							
OFFTAKE	OUTFALL	TRAVEL PATH	DESCRIPTION	DISCHARGE	<b>BWDB STATION</b>		
Hilly Area/ River/ Haor/ Baor/ Beel:	River/ Haor/ Baor/ Beel/Sea:	Kapasia, Kaliganj	Length: 5 km	•Flow Less Months: January-April •Low Flow Months (Dry	•Waterlevel: N/A •Discharge: N/A •Sediment Discharge:		
Lowland	Nagda Khal Location:	Upazila of Gazipur	Width: Lowest: 32 m	Season): N/A	N/A		
Kapasia Upazila of Gazipur District	Kaliganj Upazila of Gazipur District	District	Highest: 82 m Average: 51 m	•High Flow Months (Monsoon Season): July- September	•Salinity: N/A •Water Quality: N/A •Cross-Section: N/A		
TRIBUTARY	DISTRIBUTARY	BRANCH	Nature:	River Bank Overflow			
Х	Х	X	Meandering				
			ER; BWDB Id: N al, Seasonal River	NC-31			
OFFTAKE	OUTFALL	TRAVEL PATH	DESCRIPTION	DISCHARGE	<b>BWDB STATION</b>		
Hilly Area/ River/	River/ Haor/ Baor/		Length: 37 km	•Flow Less Months: January-April	•Waterlevel: N/A •Discharge: N/A		
Haor/ Baor/ Beel: Bangshi River	Beel/Sea: Bangshi River	Sakhipur, Basail, Mirzapur Upazila	Width: Lowest: 35 m	•Low Flow Months (Dry Season): N/A	•Sediment Discharge: N/A		
<b>Location:</b> Sakhipur Upazila of Tangail District	<b>Location:</b> Mirzapur Upazila of Tangail District	of Tangail District	Highest: 139 m Average: 74 m	<ul> <li>High Flow Months (Monsoon Season): July- September •River Bank Overflow </li> </ul>	•Salinity: N/A •Water Quality: N/A •Cross-Section: N/A		
TRIBUTARY	DISTRIBUTARY	BRANCH	Nature:	<b>Due to Normal Flood:</b> Yes			
Pungli, Hai	Х	Х	Meandering, Flood flow slope 6 cm/km				

PADMA RIVER; BWDB Id: NC-32 Non-tidal, Perennial River									
OFFTAKE	OUTFALL	TRAVEL PATH	DESCRIPTION	DISCHARGE	<b>BWDB STATION</b>				
Hilly Area/ River/ Haor/ Baor/ Beel: Ganga River	<b>River/ Haor/</b> <b>Baor/ Beel/Sea:</b> Meghna (Upper) River	Goalandaghat Upazila of Rajbari District; Harirampur Upazila of Manikganj District; Charbhadrasan, Faridpur Sadar, Sadarpur Upazila of Faridpur District;	Length: 121 km	•Flow Less Months: N/A •Low Flow Months (Dry Season): February- April; Approx. Flow: 3040 cumec (February, SW	•Waterlevel: SW 92-Goalanda, 91.9R-Goalanda Transit, 91.9L-Baruria Transit, 92.3L-Charshalda, 93-Kushumhati, 93.4L-Bhaggokul, 93.5L-Mawa,				
<b>Location:</b> Goalandaghat Upazila of Rajbari District	<b>Location:</b> Chandpur Sadar Upazila of Chandpur District	Dohar Upazila of Dhaka District; Lohajang, Tongibari Upazila of Munshiganj district; Bhederganj, Naria, Zajira Upazila of Shariatpur District; Chandpur Sadar Upazila of Chandpur District; Shibchar Upazila of Madaripur District	<b>Width:</b> Lowest: 3 km Highest: 20 km Average: 10 km	<ul> <li>91.9L-Baruria Transit)</li> <li>•High Flow Months (Monsoon Season): July-September; Approx. Flow: 141934.8 cumec (September, SW 91.9L-Baruria Transit)</li> <li>•River Bank Overflow Due to Normal Flood: Yes</li> </ul>	<ul> <li>93.5R-Bateswar,</li> <li>93.6L-Wari,</li> <li>94-Tarpasha,</li> <li>95-Sureswar (TDWL)</li> <li><b>Discharge:</b></li> <li>SW 91.9L-Baruria Transit,</li> <li>91.9R-Goalanda Transit</li> <li>(NTQ),</li> <li>93.5L-Mawa (TDQ)</li> <li><b>Sediment Discharge:</b></li> <li>SW 93.5L-Mawa</li> <li><b>Salinity:</b></li> </ul>				
TRIBUTARY	DISTRIBUTARY	BRANCH			SW 93.5L-Mawa •Water Quality:				
Ichamati (Manikganj), Katakhali	Taltala Khal, Joypara Khal, Ilishmari	Х	Nature: Braided		SW 93.5L-Mawa •Cross-Section: RMG # 1-18				

PAGARIA-SHILA RIVER; BWDB Id: NC-33 Non-tidal, Seasonal River								
OFFTAKE	OUTFALL	TRAVEL PATH	DESCRIPTION	DISCHARGE	<b>BWDB STATION</b>			
Hilly Area/ River/ Haor/ Baor/ Beel: Sutia River	<b>River/ Haor/ Baor/</b> Beel/Sea: Sutia River	Mymensingh Sadar, Trishal, Gaffargaon	Length: 95 km Width:	•Flow Less Months: January-April •Low Flow Months (Dry Season): N/A	•Waterlevel: N/A •Discharge: N/A •Sediment Discharge: N/A			
<b>Location:</b> Mymensingh Sadar Upazila of Mymensingh District	<b>Location:</b> Gaffargaon Upazila of Mymensingh District	Upazila of Mymensingh District	Lowest: 25 m Highest: 61 m Average: 41 m	•High Flow Months (Monsoon Season): July- September •River Bank Overflow	•Salinity: N/A •Water Quality: N/A •Cross-Section: N/A			
TRIBUTARY	DISTRIBUTARY	BRANCH	Nature: Due to Normal Flood:					
Х	Х	Х	Meandering	Yes				
	]	PARULI KHAL R Non-tida	IVER; BWDB I	ld: NC-34				
OFFTAKE	OUTFALL	TRAVEL PATH	DESCRIPTION	DISCHARGE	<b>BWDB STATION</b>			
Hilly Area/ River/ Haor/ Baor/ Beel:	River/ Haor/ Baor/ Beel/Sea:		Length: 23 km	•Flow Less Months: January-April	•Waterlevel: N/A •Discharge: N/A			
Lowland	Balu River	Sreenur Unazila of	Width:	•Low Flow Months (Dry Season): N/A	•Sediment Discharge: N/A			
<b>Location:</b> Sreepur Upazila of Gazipur District	<b>Location:</b> Sreepur Upazila of Gazipur District	Sreepur Upazila of Gazipur District	Lowest: 41 m Highest: 72 m Average: 52 m	<ul> <li>High Flow Months (Monsoon Season): July- September •River Bank Overflow Due to Normal Flood: </li> </ul>	•Salinity: N/A •Water Quality: N/A •Cross-Section: N/A			
TRIBUTARY	DISTRIBUTARY	BRANCH	Nature:	No				
Х	X	X	Meandering					

PAHARIA RIVER; BWDB Id: NC-35 Tidal, Perennial River							
OFFTAKE	OUTFALL	TRAVEL PATH	DESCRIPTION	DISCHARGE	<b>BWDB STATION</b>		
Hilly Area/ River/ Haor/ Baor/ Beel:	River/ Haor/ Baor/ Beel/Sea: Arial Khan	Belabo, Shibpur,	Length: 28 km	•Flow Less Months: N/A •Low Flow Months (Dry	•Waterlevel: N/A •Discharge: N/A •Sediment Discharge:		
Lowland	(Narsingdi) River	Raipura, Narsingdi	Width:	Season): February-April	N/A		
<b>Location:</b> Belabo Upazila of Narsingdi District	<b>Location:</b> Narsingdi Sadar Upazila of Narsingdi District	Sadar Upazila of Narsingdi District	Lowest: 27 m Highest: 129 m Average: 57 m	Highest: 129 m Average: 57 m	<ul> <li>High Flow Months (Monsoon Season): July- September •River Bank Overflow Due to Normal Flood: </li> </ul>	•Salinity: N/A •Water Quality: N/A •Cross-Section: N/A	
TRIBUTARY	DISTRIBUTARY	BRANCH	Nature:	No			
X	Х	X	Meandering				
	OLI	D DHALESWAR Non-tida	I RIVER; BWDB I, Seasonal River	Id: NC-36			
OFFTAKE	OUTFALL	TRAVEL PATH	DESCRIPTION	DISCHARGE	<b>BWDB STATION</b>		
Hilly Area/ River/ Haor/ Baor/ Beel:	River/ Haor/ Baor/ Beel/Sea:	Chauhali Upazila of Sirajganj	Length: 63 km	•Flow Less Months: January-April	•Waterlevel: SW 98- Ghior, 343.5- Bhuyapur		
Brahmaputra-Jamuna River	Kaliganga (Manikganj) River	District; Nagarpur Upazila of Tangail	Width:	•Low Flow Months (Dry Season): N/A	(NTWL) •Discharge: N/A		
<b>Location:</b> Chauhali Upazila of Sirajganj District	<b>Location:</b> Ghior Upazila of Manikganj District	District; Daulatpur, Ghior Upazila of Manikganj District	Lowest: 33 m Highest: 122 m Average: 76 m	<ul> <li>High Flow Months (Monsoon Season): July- September</li> <li>River Bank Overflow</li> </ul>	•Sediment Discharge: N/A •Salinity: N/A •Water Quality: N/A		
TRIBUTARY	DISTRIBUTARY	BRANCH	Nature:	<b>Due to Normal Flood:</b> Yes	•Cross-Section: N/A		
x	Gangdubi	Х	Meandering				

	OLD BRAHMAPUTRA RIVER; BWDB Id: NC-37 Tidal, Seasonal River								
OFFTAKE	OUTFALL	TRAVEL PATH	DESCRIPTION	DISCHARGE	<b>BWDB STATION</b>				
Hilly Area/ River/ Haor/ Baor/ Beel:	River/ Haor/ Boor/ Bool: River/ Haor/ Baor/ Beel/Sea:	Phulchhari Upazila of Gaibandha District; Dewanganj, Baksiganj, Islampur, Melandaha, Jamalpur Sadar Upazila	Length: 283 km	<ul> <li>Flow Less Months: January-April</li> <li>Low Flow Months (Dry Season): N/A</li> </ul>	•Waterlevel: SW 225-Jamalpur, 224-Offtake of Bangshi, 226-Offtake of Shirkhali, 227-Offtake of Sutia,				
Brahmaputra- Jamuna River	Meghna (Upper) River	of Jamalpur District; Sherpur Sadar Upazila of Sherpur District; Mymensingh Sadar,		•High Flow Months (Monsoon Season): July-September	228-Mymensingh, 228.5-Mymensingh (NTWL), 229-Tok, 230-Motkhola,				
<b>Location:</b> Phulchhari Upazila of Gaibandha District	<b>Location:</b> Bhairab Upazila of Kishoreganj District		Width: 200 m (Mymensingh)	<ul> <li>•River Bank Overflow Due to Normal Flood: No</li> <li>•Highest tidal range 0.76 m</li> </ul>	<ul> <li>230-Motkhola,</li> <li>230.1-Bhairab Bazar Railway Bridge (TDWL)</li> <li>•Discharge: SW 228.5-Mymensingh,</li> <li>230.1-Bhairab Bazar Railway Bridge (NTQ)</li> </ul>				
TRIBUTARY	DISTRIBUTARY	BRANCH			•Sediment Discharge: N/A				
Jinjiram, Mora Jinjiram	Jhinai, Sitalakhya, Sutia, Banar Lower, Arial Khan (Narsingdi), Banar Upper, Aiman-Akhila	Х	<b>Nature:</b> Meandering, flood flow slope 6 cm/km		•Salinity: N/A •Water Quality: N/A •Cross-Section: N/A				

PUNGLI RIVER; BWDB Id: NC-38 Non-tidal, Seasonal River								
OFFTAKE	OUTFALL	TRAVEL PATH	DESCRIPTION	DISCHARGE	<b>BWDB STATION</b>			
Hilly Area/ River/ Haor/ Baor/ Beel: Dhaleswari River	<b>River/ Haor/ Baor/</b> <b>Beel/Sea:</b> Nangli River	Basail, Tangail Sadar, Kalihati	Length: 39 km Width: Lowest: 112 m	•Flow Less Months: January-April •Low Flow Months (Dry Season): N/A	•Waterlevel: N/A •Discharge: N/A •Sediment Discharge: N/A •Salinity: N/A			
<b>Location:</b> Kalihati Upazila of Tangail District	<b>Location:</b> Basail Upazila of Tangail District	Upazila of Tangail District	Highest: 153 m Average: 130 m	•High Flow Months (Monsoon Season): July-September	•Water Quality: N/A •Cross-Section: PU # 1-10, BHI # 18-20			
TRIBUTARY	DISTRIBUTARY	BRANCH	<b>Nature:</b> Meandering, Flood	•River Bank Overflow Due to				
х	Х	Х	flow slope 10 cm/km	Normal Flood: Yes				
			IVER; BWDB Id: I idal, Seasonal River	NC-39				
OFFTAKE	OUTFALL	TRAVEL PATH	DESCRIPTION	DISCHARGE	<b>BWDB STATION</b>			
Hilly Area/ River/ Haor/	River/ Haor/ Baor/	Jamalpur Sadar	Length: 239 km	•Flow Less Months:	•Waterlevel: SW 12- Modhumur 12 Konvolioni 14			
Banar Upper River	Beel/Sea: Dhaleswari River	Upazila of Jamalpur District; Dhanbari, Madhupur, Ghatail, Basail, Mirzapur	Width:	<ul> <li>January-April</li> <li>Low Flow Months</li> <li>(Dry Season): N/A</li> <li>High Flow Months</li> </ul>	Madhupur, 13-Kawaljani, 14- Mirzapur (Bangshi Bridge) (NTWL), 14.5-Noyarhat (TDWL)			
<b>Location:</b> Jamalpur Sadar Upazila of Jamalpur District	<b>Location:</b> Dhamrai Upazila of Dhaka District	Upazila of Tangail District; Dhamrai Upazila of Dhaka District	Lowest: 35 m Highest: 80 m Average: 49 m	(Monsoon Season): July-September •River Bank Overflow Due to	•Discharge: SW 14-Mirzapur (Bangshi Bridge) (NTQ), 14.5-Noyarhat (TDQ) •Sediment Discharge: N/A			
TRIBUTARY	DISTRIBUTARY	BRANCH	Nature:	Normal Flood: Yes	•Salinity: N/A •Water Quality: N/A			
Jhinai, Louhajang, Tanki Khal, Hai	Turag, Boshkhalir Khal	Nangli	Meandering, Flood flow slope 5 cm/km		•Cross-Section: RMBHI # 1- 26			

	BANGSHI (SAVAR) RIVER; BWDB Id: NC-40 Non-tidal, Perennial River									
OFFTAKE	OUTFALL	TRAVEL PATH	DESCRIPTION	DISCHARGE	<b>BWDB STATION</b>					
Hilly Area/ River/ Haor/ Baor/ Beel:	River/ Haor/ Baor/ Beel/Sea:		Length: 13 km	•Flow Less Months: N/A •Low Flow Months (Dry	•Waterlevel: N/A •Discharge: N/A					
Dhaleswari River	Turag River	Savar Upazila of	Width:	Season): February-April •High Flow Months	•Sediment Discharge: N/A					
<b>Location:</b> Savar Upazila of Dhaka District	<b>Location:</b> Savar Upazila of Dhaka District	Dhaka District	Lowest: 38 m Highest: 124 m Average: 73 m	(Monsoon Season): July- September •River Bank Overflow	•Salinity: N/A •Water Quality: N/A •Cross-Section: N/A					
TRIBUTARY	DISTRIBUTARY	BRANCH	Nature:	<b>Due to Normal Flood:</b> No						
Х	х	х	Meandering, Flood flow slope 1 cm/km							
	BRAHMAPUTH	•	UNSHIGANJ) RI Seasonal River	VER; BWDB Id: NC-41						
OFFTAKE	OUTFALL	TRAVEL PATH	DESCRIPTION	DISCHARGE	<b>BWDB STATION</b>					
Hilly Area/ River/	River/ Haor/ Baor/ Beel/Sea:	Palash, Narsingdi Sadar Upazila of	Length: 65 km	•Flow Less Months: January-April	•Waterlevel: N/A •Discharge: N/A					
Haor/ Baor/ Beel: Haridoya River	Meghna (Upper) River	Narsingdi District; Araihazar, Bandar,	Width:	•Low Flow Months (Dry Season): N/A	•Sediment Discharge: N/A					
<b>Location:</b> Palash Upazila of Narsingdi District	<b>Location:</b> Gazaria Upazila of Munshiganj District	Sonargaon Upazila of Narayanganj District; Gazaria Upazila of Munshiganj District	Lowest: 30 m Highest: 100 m Average: 60 m	<ul> <li>High Flow Months (Monsoon Season): July- September •River Bank Overflow Due to Normal Flood: No </li> </ul>	•Salinity: N/A •Water Quality: N/A •Cross-Section: N/A					
TRIBUTARY	DISTRIBUTARY	BRANCH	Nature:							
Sonakhali Khal, Menikhali	Х	Х	Meandering							

BAKSATRA RIVER; BWDB Id: NC-42 Non-tidal, Seasonal River								
OFFTAKE	OUTFALL	TRAVEL PATH	DESCRIPTION	DISCHARGE	<b>BWDB STATION</b>			
Hilly Area/ River/ Haor/ Baor/ Beel:	River/ Haor/ Baor/ Beel/Sea:		Length: 21 km	•Flow Less Months: January-April	•Waterlevel: N/A •Discharge: N/A			
Lowland	Khiro (Bhaluka) River	Fulbaria, Trishal, Bhaluka Upazila of	Width:	•Low Flow Months (Dry Season): N/A	•Sediment Discharge: N/A			
<b>Location:</b> Fulbaria Upazila of Mymensingh District	<b>Location:</b> Bhaluka Upazila of Mymensingh District	Mymensingh District	Lowest: 30 m Highest: 70 m Average: 47 m	<ul> <li>High Flow Months (Monsoon Season): July- September •River Bank Overflow Due to Normal Flood: No </li> </ul>	•Salinity: N/A •Water Quality: N/A •Cross-Section: N/A			
TRIBUTARY	DISTRIBUTARY	BRANCH	Nature:					
Х	Х	Х	Meandering					
	Ι	BAJJA-MEDHUA Non-tid	RIVER; BWDH al, Seasonal River	3 Id: NC-43				
OFFTAKE	OUTFALL	TRAVEL PATH	DESCRIPTION	DISCHARGE	<b>BWDB STATION</b>			
Hilly Area/ River/	River/ Haor/ Baor/ Beel/Sea:		Length: 48 km	•Flow Less Months: January-April	•Waterlevel: N/A •Discharge: N/A			
Haor/ Baor/ Beel: Banar Upper River	Khiro (Bhaluka) River	Muktagachha, Fulbaria, Trishal, Phaluka Upazila of	Width:	•Low Flow Months (Dry Season): N/A	•Sediment Discharge: N/A			
<b>Location:</b> Fulbaria Upazila of Mymensingh District	<b>Location:</b> Bhaluka Upazila of Mymensingh District	Bhaluka Upazila of Mymensingh District	Lowest: 31 m Highest: 70 m Average: 47 m	<ul> <li>High Flow Months</li> <li>(Monsoon Season): July-September</li> <li>River Bank Overflow</li> </ul>	•Salinity: N/A •Water Quality: N/A •Cross-Section: N/A			
TRIBUTARY	DISTRIBUTARY	BRANCH	Nature:	<b>Due to Normal Flood:</b> Yes				
х	Х	Х	Meandering					

BANAR UPPER RIVER; BWDB Id: NC-44 Non-tidal, Seasonal River									
OFFTAKE	OUTFALL	TRAVEL PATH	DESCRIPTION	DISCHARGE	<b>BWDB STATION</b>				
Hilly Area/ River/ Haor/ Baor/ Beel:	River/ Haor/ Baor/ Beel/Sea:	Jamalpur Sadar Upazila of	Length: 96 km	•Flow Less Months: January-April	•Waterlevel: SW 8- Bashuri (NTWL), 9-				
Old Brahmaputra River	Khiro (Trishal) River	Jamalpur District; Muktagachha,	Width:	•Low Flow Months (Dry Season): N/A	Kawraid (TDWL) •Discharge: N/A				
<b>Location:</b> Jamalpur Sadar Upazila of Jamalpur District	<b>Location:</b> Trishal Upazila of Mymensingh District	Fulbaria, Trishal Upazila of Mymensingh District	Lowest: 21 m Highest: 66 m Average: 43 m	<ul> <li>High Flow Months (Monsoon Season): July- September •River Bank Overflow </li> </ul>	•Sediment Discharge: N/A •Salinity: N/A •Water Quality: N/A				
TRIBUTARY	DISTRIBUTARY	BRANCH	Nature:	<b>Due to Normal Flood:</b> No	•Cross-Section: N/A				
Aiman-Mobari	Bangshi, Khiro (Trishal), Bajja-Medhua	Х	Meandering, Flood flow slope 2 cm/km						
	BA		IVER; BWDB Id: erennial River	NC-45					
OFFTAKE	OUTFALL	TRAVEL PATH	DESCRIPTION	DISCHARGE	<b>BWDB STATION</b>				
Hilly Area/ River/ Haor/ Baor/ Beel:	River/ Haor/ Baor/ Beel/Sea:	Gaffargaon	Length: 45 km	•Flow Less Months: N/A	•Waterlevel: SW 9.5- Trimohini				
Old Brahmaputra River	Sitalakhya River	Upazila of Mymensingh	Width:	•Low Flow Months (Dry Season): February-April	•Discharge: N/A •Sediment Discharge:				
<b>Location:</b> Gaffargaon Upazila of Mymensingh District	<b>Location:</b> Kapasia Upazila of Gazipur District	District; Kapasia, Sreepur Upazila of Gazipur District	Lowest: 90 m Highest: 290 m Average: 181 m	<ul> <li>High Flow Months</li> <li>(Monsoon Season): July-September</li> <li>River Bank Overflow</li> <li>Due to Normal Flood:</li> </ul>	N/A •Salinity: N/A •Water Quality: N/A •Cross-Section: N/A				
TRIBUTARY	DISTRIBUTARY	BRANCH	Nature:	No					
Sutia, Khiro (Bhaluka)	х	Х	Meandering, Flood flow slope 3 cm/km	•Highest tidal range 0.73 m					

	BALU RIVER; BWDB Id: NC-46 Tidal, Perennial River										
OFFTAKE	OUTFALL	TRAVEL PATH	DESCRIPTION	DISCHARGE	<b>BWDB STATION</b>						
Hilly Area/ River/ Haor/	River/ Haor/ Baor/	Sreepur, Gazipur	Length: 44 km	<ul><li>Flow Less Months: N/A</li><li>Low Flow Months (Dry</li></ul>	•Waterlevel: SW 7-Pubail, 7.5-Demra (TDWL)						
<b>Baor/ Beel:</b> Suti River	<b>Beel/Sea:</b> Sitalakhya River	Sadar, Kaliganj Upazila of Gazipur District; Khilkhet, Uttar Khan Badda	W/2 J41.	Season): February-April •High Flow Months (Monsoon Season): July-	•Discharge: SW 7.5- Demra (TDQ) •Sediment Discharge:						
<b>Location:</b> Sreepur Upazila of Gazipur District	<b>Location:</b> Rupganj Upazila of Narayanganj District	Uttar Khan, Badda, Khilgaon, Demra Thana of Dhaka City; Rupganj Upazila of Narayanganj District	Lowest: 34 m Highest: 164 m Average: 79 m	•River Bank Overflow Due to Normal Flood: Yes	•Salinity: N/A •Water Quality: SW 7- Pubail, 7.5-Demra						
TRIBUTARY	DISTRIBUTARY	BRANCH		•Highest tidal range 0.6 m	•Cross-Section: N/A						
Tungi Khal, Nagda Khal, Chilai	Х	Х	<b>Nature:</b> Meandering, Flood Flow Slope 3 cm/km		Cross-Section: IV/A						

	BURIGANGA RIVER; BWDB Id: NC-47 Tidal, Perennial River										
OFFTAKE	OUTFALL	TRAVEL PATH	DESCRIPTION	DISCHARGE	<b>BWDB STATION</b>						
Hilly Area/ River/ Haor/ Baor/ Beel:	River/ Haor/ Baor/ Beel/Sea:	Savar, Keraniganj Upazila of Dhaka	Length: 29 km	•Flow Less Months: N/A •Low Flow Months (Dry Season): February-April	•Waterlevel: SW 42- Dhaka (Mil Barack), 43-Hariharpara (TDWL) •Discharge: SW 42-						
Turag River	Dhaleswari River	District; Kamringir Char, Shyampur Thana of Dhaka City;	Width:	•High Flow Months (Monsoon Season): July- September	Dhaka (Mil Barack) (TDQ) <ul> <li>Sediment Discharge:</li> </ul>						
<b>Location:</b> Savar Upazila of Dhaka District	<b>Location:</b> Keraniganj Upazila of Dhaka District	Narayanganj Sadar Upazila of Narayanganj District	Lowest: 89 m Highest: 538 m Average: 302 m	• <b>River Bank Overflow</b> <b>Due to Normal Flood:</b> Yes • <b>H</b> ighest tidal range 0.75	N/A •Salinity: N/A •Water Quality: SW 42- Dhaka (Mil Barack),						
TRIBUTARY	DISTRIBUTARY	BRANCH	<b>NT</b> (	m	43-Hariharpara						
X	X	х	Nature: Meandering, Flood flow Slope 1 cm/km		•Cross-Section: RMBGA # 1-8						

BAIRAN RIVER; BWDB Id: NC-48 Non-tidal, Seasonal River								
OFFTAKE	OUTFALL	TRAVEL PATH	DESCRIPTION	DISCHARGE	<b>BWDB STATION</b>			
Hilly Area/ River/	River/ Haor/ Baor/		Length: 36 km	•Flow Less Months: January-April	•Waterlevel: N/A •Discharge: N/A			
Haor/ Baor/ Beel: Jhinai River	<b>Beel/Sea:</b> Jhinai River	Dhanbari, Madhupur,	Width:	•Low Flow Months (Dry	•Sediment Discharge:			
<b>Location:</b> Dhanbari Upazila of Tangail District	<b>Location:</b> Gopalpur Upazila of Tangail District	Gopalpur Upazila of Tangail District	Lowest: 30 m Highest: 83 m Average: 47 m	Season): N/A •High Flow Months (Monsoon Season): July- September	N/A •Salinity: N/A •Water Quality: N/A •Cross-Section: N/A			
TRIBUTARY	DISTRIBUTARY	BRANCH	Nature:	•River Bank Overflow Due to Normal Flood:				
х	Х	х	Meandering, Flood flow slope 6 cm/km					
	BO	OSHKHALIR KH Non-tie	AL RIVER; BWI dal, Seasonal River	<b>DB Id: NC-49</b>				
OFFTAKE	OUTFALL	TRAVEL PATH	DESCRIPTION	DISCHARGE	<b>BWDB STATION</b>			
Hilly Area/ River/	River/ Haor/ Baor/		Length: 12 km	•Flow Less Months: January-April	•Waterlevel: N/A •Discharge: N/A			
Haor/ Baor/ Beel: Bangshi River	Beel/Sea: Louhajang River	Mirzapur Upazila		•Low Flow Months (Dry Season): N/A	•Sediment Discharge: N/A			
<b>Location:</b> Mirzapur Upazila of Tangail District	<b>Location:</b> Mirzapur Upazila of Tangail District	of Tangail District; Dhamrai Upazila of Dhaka District	Width: Lowest: 16 m Highest: 39 m Average: 26 m	<ul> <li>High Flow Months (Monsoon Season): July- September •River Bank Overflow Due to Normal Flood: </li> </ul>	•Salinity: N/A •Water Quality: N/A •Cross-Section: N/A			
TRIBUTARY	DISTRIBUTARY	BRANCH	Nature:	Yes				
Х	Х	Х	Meandering, Flood flow slope 3 cm/km					

	MC	ORA JINJIRAM R Non-tidal,	IVER; BWDB Id Seasonal River	1: NC-50	
OFFTAKE	OUTFALL	TRAVEL PATH	DESCRIPTION	DISCHARGE	<b>BWDB STATION</b>
Hilly Area/ River/ Haor/ Baor/ Beel: Jinjiram River	River/ Haor/ Baor/ Beel/Sea: Old Brahmaputra River		Length: 27 km Width:	•Flow Less Months: January-April •Low Flow Months (Dry Season): N/A	•Waterlevel: N/A •Discharge: N/A •Sediment Discharge: N/A
<b>Location:</b> Dewanganj Upazila of Jamalpur District	<b>Location:</b> Baksiganj Upazila of Jamalpur District	Baksıganj Upazıla of Jamalpur District	Baksiganj UpazilaLowest: 33 m•Hf Jamalpur DistrictHighest: 121 m(MAverage: 71 mSeg•R	<ul> <li>•High Flow Months (Monsoon Season): July- September </li> <li>•River Bank Overflow Due to Normal Flood: Yes</li></ul>	•Salinity: N/A •Water Quality: N/A •Cross-Section: N/A
TRIBUTARY	DISTRIBUTARY	BRANCH	Nature:	- Due to Normai Flood, Tes	
Х	х	х	Meandering		
		MAHARI RIVEI Non-tidal,	R; BWDB Id: NO Seasonal River	C-51	
OFFTAKE	OUTFALL	TRAVEL PATH	DESCRIPTION	DISCHARGE	<b>BWDB STATION</b>
Hilly Area/ River/ Haor/ Baor/ Beel:	<b>River/ Haor/ Baor/</b> <b>Beel/Sea:</b> Khiro (Trishal)	Mymensingh Sadar,	Length: 37 km	•Flow Less Months: January-April •Low Flow Months (Dry	•Waterlevel: N/A •Discharge: N/A •Sediment Discharge:
Sutia River	River	Fulbaria, Trishal Upazila of	Width:	Season): N/A •High Flow Months	N/A •Salinity: N/A
<b>Location:</b> Mymensingh Sadar Upazila of Mymensingh District	<b>Location:</b> Trishal Upazila of Mymensingh District	Mymensingh District	Lowest: 33 m Highest: 114 m Average: 60 m	<ul> <li>(Monsoon Season): July-September</li> <li>•River Bank Overflow</li> <li>Due to Normal Flood: No</li> </ul>	•Water Quality: N/A •Cross-Section: N/A
TRIBUTARY	DISTRIBUTARY	BRANCH	Nature:		
Х	Х	X	Meandering		

		MENIKHALI RIVI Tidal, Se	ER; BWDB Id: ] asonal River	NC-52	_
OFFTAKE	OUTFALL	TRAVEL PATH	DESCRIPTION	DISCHARGE	<b>BWDB STATION</b>
Hilly Area/ River/ Haor/ Baor/ Beel:	<b>River/ Haor/ Baor/</b> <b>Beel/Sea:</b> Brahmaputra			•Flow Less Months: January-April •Low Flow Months (Dry	•Waterlevel: N/A •Discharge: N/A •Sediment Discharge:
Meghna (Upper) River	(Narsingdi- Munshiganj) River	Sonargaon Upazila of Narayanganj District		Season): N/A •High Flow Months	N/A •Salinity: N/A
<b>Location:</b> Sonargaon Upazila of Narayanganj District	<b>Location:</b> Sonargaon Upazila of Narayanganj District	Narayanganj District		Highest: 56 m Average: 42 m <b>•River</b> <b>Due to</b>	(Monsoon Season): July- September •River Bank Overflow Due to Normal Flood: Yes
TRIBUTARY	DISTRIBUTARY	BRANCH	Nature:	res	
Х	Х	Х	Straight		
		LABUNDHA RIVE Non-tidal, F	ER; BWDB Id: N Perennial River	NC-53	
OFFTAKE	OUTFALL	TRAVEL PATH	DESCRIPTION	DISCHARGE	<b>BWDB STATION</b>
Hilly Area/ River/ Haor/ Baor/ Beel:	River/ Haor/ Baor/ Beel/Sea:		Length: 23 km	•Flow Less Months: N/A	•Waterlevel: N/A •Discharge: N/A
Lowland	Turag River	Sreepur, Gazipur	Width:	•Low Flow Months (Dry Season): February-April	•Sediment Discharge: N/A
<b>Location:</b> Sreepur Upazila of Gazipur District	<b>Location:</b> Gazipur Sadar Upazila of Gazipur District	Sadar Upazila of Gazipur District	Lowest: 28 m Highest: 43 m Average: 35 m	•High Flow Months (Monsoon Season): July- September •River Bank Overflow•Salinity: N/A •Water Quality •Cross-Section	•Salinity: N/A •Water Quality: N/A •Cross-Section: N/A
TRIBUTARY	DISTRIBUTARY	BRANCH	Nature:	<b>Due to Normal Flood:</b> Yes	
Х	X	Х	Meandering		

NTWL: Non-tidal water level TDWL: Tidal water level NTQ: Non-tidal discharge

	LOUHAJANG RIVER; BWDB Id: NC-54 Non-tidal, Seasonal River									
OFFTAKE	OUTFALL	TRAVEL PATH	DESCRIPTION	DISCHARGE	<b>BWDB STATION</b>					
Hilly Area/ River/ Haor/ Baor/ Beel: Dhaleswari River	<b>River/ Haor/ Baor/</b> <b>Beel/Sea:</b> Bangshi River	Tangail Sadar, Basail, Delduar, Mirzapur Upazila of Tangail	Length: 85 km Width:	•Flow Less Months: January-April •Low Flow Months	•Waterlevel: SW 186- Jugini (NTWL) •Discharge: N/A					
<b>Location:</b> Tangail Sadar Upazila of Tangail	<b>Location:</b> Kaliakair Upazila of Gazipur	District; Kaliakair Upazila of Gazipur District	Lowest: 33 m Highest: 116 m Average: 78 m	(Dry Season): N/A •High Flow Months (Monsoon Season): July-September	•Sediment Discharge: N/A •Salinity: N/A •Water Quality: N/A					
TRIBUTARY	DISTRIBUTARY	BRANCH	Nature:	•River Bank	•Cross-Section: N/A					
Alongjani, Boshkhalir Khal	Х	х	Meandering, Flood flow slope 4 cm/km	<b>Overflow Due to</b> <b>Normal Flood:</b> Yes						
	SITALAKHYA RIVER; BWDB Id: NC-55 Tidal, Perennial River									
OFFTAKE	OUTFALL	TRAVEL PATH	DESCRIPTION	DISCHARGE	<b>BWDB STATION</b>					
Hilly Area/ River/ Haor/ Baor/ Beel: Old Brahmaputra River	<b>River/ Haor/ Baor/</b> <b>Beel/Sea:</b> Dhaleswari River	Monohardi, Palash, Shibpur Upazila of Narsingdi; Kapasia, Kaliganj Upazila of	Length: 108 km	•Flow Less Months: N/A •Low Flow Months (Dry Season):	•Waterlevel: SW 177- Lakhpur, 178-Ghorashal, 180-Narayanganj (TDWL), 179-Demra (NTWL)					
<b>Location:</b> Monohardi Upazila of Narsingdi	<b>Location:</b> Bandar Upazila of Narayanganj	Gazipur; Demra Thana of Dhaka City; Narayanganj Sadar, Bandar, Rupganj, Sonargaon Upazila of Narayanganj	Width: Lowest: 151 m Highest: 392 m Average: 228 m	(Dry Season): February-April •High Flow Months (Monsoon Season): July-September •River Bank Overflow Due to	<ul> <li>•Discharge: SW 179- Demra (NTQ)</li> <li>•Sediment Discharge: N/A</li> <li>•Salinity: N/A</li> <li>•Water Quality: SW 177-</li> </ul>					
TRIBUTARY	DISTRIBUTARY	BRANCH	Nature:	Normal Flood: No •Highest tidal range	Lakhpur, 179-Demra, 180- Narayanganj					
Balu, Banar Lower	Nagda Khal	X	Meandering, Flood flow slope 2 cm/km	0.60 m	•Cross-Section: RML # 1- 19					

			ER; BWDB Id al, Perennial River		
OFFTAKE	OUTFALL	TRAVEL PATH	DESCRIPTIO N	DISCHARGE	<b>BWDB STATION</b>
Hilly Area/ River/	River/ Haor/	Bhaluka Upazila of	Length: 37 km	•Flow Less Months: N/A •Low Flow Months (Dry	•Waterlevel: N/A •Discharge: N/A
Haor/ Baor/ Beel: Lowland	Baor/ Beel/Sea: Turag River	Mymensingh District; Sakhipur Upazila of	XX70 1 / 1	Season): February-April	•Sediment Discharge:
<b>Location:</b> Bhaluka Upazila of Mymensingh District	<b>Location:</b> Gazipur Sadar Upazila of Gazipur District	Tangail District; Sreepur, Kaliakair, Gazipur Sadar Upazila of Gazipur District	Width: Lowest: 25 m Highest: 57 m Average: 43 m	<ul> <li>High Flow Months (Monsoon Season): July- September •River Bank Overflow Due to Normal Flood: Yes </li> </ul>	N/A •Salinity: N/A •Water Quality: N/A •Cross-Section: N/A
TRIBUTARY	DISTRIBUTARY	BRANCH	Nature:		
Х	Х	Х	Meandering		
			R; BWDB Id: N al, Seasonal River	NC-57	
OFFTAKE	OUTFALL	TRAVEL PATH	DESCRIPTIO N	DISCHARGE	<b>BWDB STATION</b>
Hilly Area/ River/	River/ Haor/		Length: 19 km	•Flow Less Months: January- April	•Waterlevel: N/A •Discharge: N/A
Haor/ Baor/ Beel: Lowland	Baor/ Beel/Sea: Balu River	Kapasia, Kaliganj,	Width:	•Low Flow Months (Dry Season): N/A	•Sediment Discharge: N/A
<b>Location:</b> Kapasia Upazila of Gazipur District	<b>Location:</b> Sreepur Upazila of Gazipur District	Sreepur Upazila of Gazipur District	Width: Lowest: 35 m Highest: 63 m Average: 49 m	<ul> <li>High Flow Months</li> <li>(Monsoon Season): July-</li> <li>September</li> <li>River Bank Overflow Due</li> </ul>	•Salinity: N/A •Water Quality: N/A •Cross-Section: N/A
TRIBUTARY	DISTRIBUTARY	BRANCH	Nature:	to Normal Flood: No	
Х	Х	Х	Meandering		

NTWL: Non-tidal water level TDWL: Tidal water level NTQ: Non-tidal discharge

SUTIA RIVER; BWDB Id: NC-58 Tidal, Seasonal River								
OFFTAKE	OUTFALL	TRAVEL PATH	DESCRIPTION	DISCHARGE	<b>BWDB STATION</b>			
Hilly Area/ River/ Haor/ Baor/ Beel:	River/ Haor/ Baor/ Beel/Sea:	Muktagachha, Mymensingh Sadar, Trichel, Cofferencer	Length: 98 km	•Flow Less Months: January-April •Low Flow Months (Dry	•Waterlevel: N/A •Discharge: N/A •Sediment			
Old Brahmaputra River	Banar Lower River	Trishal, Gaffargaon, Bhaluka Upazila of	Width:	Season): N/A •High Flow Months	Discharge: N/A •Salinity: N/A			
<b>Location:</b> Mymensingh Sadar Upazila of Mymensingh District	<b>Location:</b> Sreepur Upazila of Gazipur District	Mymensingh District; Sreepur Upazila of Gazipur District	Lowest: 30 m Highest: 96 m Average: 61 m	<ul> <li>(Monsoon Season): July-</li> <li>September</li> <li>•River Bank Overflow</li> <li>Due to Normal Flood: No</li> </ul>	•Water Quality: N/A •Cross-Section: N/A			
TRIBUTARY	DISTRIBUTARY	BRANCH	Nature:	•Highest tidal range 0.15 m				
Х	Mahari	Pagaria-Shila	Meandering					
	SON	AKHALI KHAL F Non-tidal, S	RIVER; BWDB I Seasonal River	d: NC-59				
OFFTAKE	OUTFALL	TRAVEL PATH	DESCRIPTION	DISCHARGE	<b>BWDB STATION</b>			
Hilly Area/ River/	River/ Haor/ Baor/ Beel/Sea:		Length: 13 km	•Flow Less Months: January-April	•Waterlevel: N/A •Discharge: N/A			
Haor/ Baor/ Beel: Lowland	Brahmaputra (Narsingdi- Munshiganj) River	Narsingdi Sadar Upazila of Narsingdi District; Araihazar,	Width:	•Low Flow Months (Dry Season): N/A •High Flow Months	•Sediment Discharge: N/A •Salinity: N/A			
<b>Location:</b> Narsingdi Sadar Upazila of Narsingdi District	<b>Location:</b> Araihazar Upazila of Narayanganj District	Rupganj Upazila of Narayanganj District	Lowest: 25 m Highest: 44 m Average: 35 m	(Monsoon Season): July- September •River Bank Overflow Due to Normal Flood: No	•Water Quality: N/A •Cross-Section: N/A			
TRIBUTARY	DISTRIBUTARY	BRANCH	Nature:					
Х	Х	Х	Meandering					

HAI RIVER; BWDB Id: NC-60 Non-tidal, Seasonal River									
OFFTAKE	OUTFALL	TRAVEL PATH	DESCRIPTION	DISCHARGE	<b>BWDB STATION</b>				
Hilly Area/ River/ Haor/ Baor/ Beel:	River/ Haor/ Baor/ Beel/Sea:		Length: 7 km	•Flow Less Months: January-April	•Waterlevel: N/A •Discharge: N/A				
Nangla River	Nangli River	Kalihati, Sakhipur Basail	Width	•Low Flow Months (Dry Season): N/A	•Sediment Discharge: N/A				
<b>Location:</b> Kalihati Upazila of Tangail District	<b>Location:</b> Basail Upazila of Tangail District	Upazila of Tangail District	Upazila of Tangail District Average: 26 m	•High Flow Months (Monsoon Season): July- September •River Bank Overflow	•Salinity: N/A •Water Quality: N/A •Cross-Section: N/A				
TRIBUTARY	DISTRIBUTARY	BRANCH	Nature:	Due to Normal Flood: Yes					
Nangla, Chapai	Х	X	Meandering						
			VER; BWDB Id: N Seasonal River	NC-61					
OFFTAKE	OUTFALL	TRAVEL PATH	DESCRIPTION	DISCHARGE	<b>BWDB STATION</b>				
Hilly Area/ River/ Haor/ Baor/ Beel:	River/ Haor/ Baor/ Beel/Sea:	Shihmur Dolooh	Length: 38 km	•Flow Less Months: January-April	•Waterlevel: N/A •Discharge: N/A				
Lowland	Meghna (Upper) River	Shibpur, Palash, Narsingdi Sadar Upazila of	Width: Lowest: 36 m	•Low Flow Months (Dry Season): N/A	•Sediment Discharge: N/A				
<b>Location:</b> Shibpur Upazila of Narsingdi District	<b>Location:</b> Narsingdi Sadar Upazila of Narsingdi District	Narsingdi District	Highest: 82 m Average: 61 m	•High Flow Months (Monsoon Season): July- September	•Salinity: N/A •Water Quality: N/A •Cross-Section: N/A				
TRIBUTARY	DISTRIBUTARY	BRANCH	Naturo	•River Bank Overflow					
Х	Brahmaputra (Narsingdi- Munshiganj)	Х	Nature: Meandering	<b>Due to Normal Flood:</b> No					

# 2.3 Rivers of North East Region

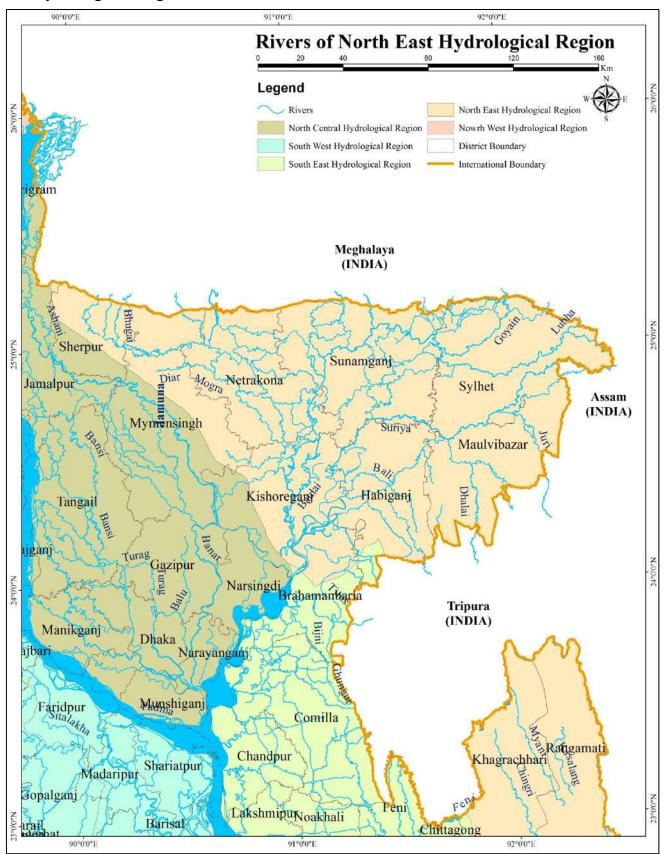


Figure 2.3 Rivers of North East Region

<b>BWDB Id</b>	River	Page Number
NE-1.	Atrakhali	122
NE-2.	Abua (Nandia Gang)	122
NE-3.	Amri Khal	123
NE-4.	Isdhar Khal-Barbhanga	123
NE-5.	Updakhali	124
NE-6.	Umiyam*	124
NE-7.	Karnajhora	125
NE-8.	Kharno-Balja*	125
NE-9.	Koris	126
NE-10.	Kacha Matia	126
NE-11.	Kapna	127
NE-12.	Kamarkhal	127
NE-13.	Kamarkhali	128
NE-14.	Kaldahar-Kanyakul	128
NE-15.	Kalni	129
NE-16.	Kalapani Jhora	129
NE-17.	Kushiyara*	130
NE-18.	Korangi	131
NE-19.	Khazenchi	131
NE-20.	Khasimara	132
NE-21.	Khepa	132
NE-22.	Khowai*	133
NE-23.	Gumai	133
NE-24.	Ghagtia	134
NE-25.	Ghanura-Bagala (Bukha)	134
NE-26.	Ghora Utra	135
NE-27.	Chamti	135
NE-28.	Chitalkhali*	136
NE-29.	Chela	136
NE-30.	Jaflong-Dauki	137
NE-31.	Jalia Chara (Bholaganj)	137
NE-32.	Jalukhali (Chalti)*	138
NE-33.	Juri*	138
NE-34.	Dauka	139
NE-35.	Dhala*	139
NE-36.	Dudhda	140

## **Index of Rivers of North East Region**

\*Transboundary River

<b>BWDB Id</b>	River	Page Number
NE-37.	Dolta	140
NE-38.	Dhanu	141
NE-39.	Dhalai-Bishnai	141
NE-40.	Dhalai (Maulvibazar)*	142
NE-41.	Nokla-Sundrakasi	142
NE-42.	Narasunda	143
NE-43.	Naljur	143
NE-44.	Noya Gang (Khasiamara)*	144
NE-45.	Naya Gang (Jaintiapur)	144
NE-46.	Netai*	145
NE-47.	Patnai Paikartala	145
NE-48.	Pabijuri-Kusi Gang-Kusiya	146
NE-49.	Piyain (Sylhet-Sunamganj)*	146
NE-50.	Piyain (Sunamganj-Netrakona)	147
NE-51.	Old Surma	147
NE-52.	Pora Khal-Khaiya	148
NE-53.	Botor Khal	148
NE-54.	Bar Gang	149
NE-55.	Baulai (Balua)	149
NE-56.	Bathail	150
NE-57.	Baloi	150
NE-58.	Bijna-Guinggajuri	151
NE-59.	Bibiana	151
NE-60.	Bekra	152
NE-61.	Betair	152
NE-62.	Bedori Khal	153
NE-63.	Bhabna-Bashia-Bahia Gang	153
NE-64.	Bhogai Kangsho*	154
NE-65.	Magra	155
NE-66.	Manu*	155
NE-67.	Mora Surma	156
NE-68.	Moharoshi	156
NE-69.	Mohasingh	157
NE-70.	Malijhi	157
NE-71.	Mirgi	158
NE-72.	Jadukata-Rakti*	158
NE-73.	Lungla*	159
NE-74.	Lain	159
NE-75.	Lauranjani	160

\*Transboundary River

BWDB Id	River	Page Number
NE-76.	Lubha	160
NE-77.	Saiduli-Baruni	161
NE-78.	Satar Khali	161
NE-79.	Sari Gowain*	162
NE-80.	Sinai	162
NE-81.	Singua	163
NE-82.	Sutang*	163
NE-83.	Surma	164
NE-84.	Sonai-Bordal*	165
NE-85.	Someswari*	165
NE-86.	Someswari (Dharmapasha)	166
NE-87.	Someswari (Sreebardi-Jhenaigati)	166

\*Transboundary River

ATRAKHALI RIVER; BWDB Id: NE-1 Non-tidal, Seasonal River							
OFFTAKE	OUTFALL	TRAVEL PATH	DESCRIPTION	DISCHARGE	<b>BWDB STATION</b>		
Hilly Area/ River/ Haor/ Baor/ Beel:	River/ Haor/ Baor/ Beel/Sea:	D	Length: 20 km	•Flow Less Months: January-April	•Waterlevel: N/A •Discharge: N/A		
Someswari River	Updakhali River	Durgapur, Kalmakanda	Width:	•Low Flow Months (Dry Season): N/A	•Sediment Discharge: N/A		
<b>Location:</b> Durgapur Upazila of Netrakona District	<b>Location:</b> Kalmakanda Upazila of Netrakona District	Upazila ofLowest: 21 m•ENetrakona DistrictHighest: 121 m(MAverage: 51 mSe	•High Flow Months (Monsoon Season): July- September •River Bank Overflow	•Salinity: N/A •Water Quality: N/A •Cross-Section: N/A			
TRIBUTARY	DISTRIBUTARY	BRANCH	Nature:	Due to Normal Flood:			
Kalapani Jhora	Х	Х	Meandering	Yes			
	A		GANG) RIVER; BV tidal, Perennial River	VDB Id: NE-2	1		
OFFTAKE	OUTFALL	TRAVEL PATH	DESCRIPTION	DISCHARGE	<b>BWDB STATION</b>		
Hilly Area/ River/ Haor/ Baor/ Beel:	River/ Haor/ Baor/ Beel/Sea:		Length: 22 km	•Flow Less Months: N/A •Low Flow Months (Dry	•Waterlevel: N/A •Discharge: N/A		
Jadukata-Rakti River	Baulai (Balua) River	Bishwambarpur, Jamalganj, Tabirpur Upazila	Width:	Season): February-April •High Flow Months	•Sediment Discharge: N/A		
<b>Location:</b> Bishwambarpur Upazila of Sunamganj District	<b>Location:</b> Tahirpur Upazila of Sunamganj District	Tahirpur Upazila of Sunamganj District	Lowest: 65 m Highest: 120 m Average: 84 m	<ul> <li>(Monsoon Season): July-September</li> <li>•River Bank Overflow</li> <li>Due to Normal Flood: Yes</li> </ul>	•Salinity: N/A •Water Quality: N/A •Cross-Section: N/A		
TRIBUTARY	DISTRIBUTARY	BRANCH	Nature:	100			
X	X	Х	Meandering; Flood flow slope 3 cm/km				

AMRI KHAL RIVER; BWDB Id: NE-3 Non-tidal, Seasonal River						
OFFTAKE	OUTFALL	TRAVEL PATH	DESCRIPTION	DISCHARGE	<b>BWDB STATION</b>	
Hilly Area/ River/ Haor/ Baor/ Beel:	River/ Haor/		Length: 11 km	•Flow Less Months: January-April	•Waterlevel: N/A •Discharge: N/A •Sediment Discharge: N/A •Salinity: N/A •Water Quality: N/A •Cross-Section: N/A	
India (Khasia- Jainta Hill)	Baor/ Beel/Sea: Lubha River	Kanaighat Upazila of Sylhet	Width:	•Low Flow Months (Dry Season): N/A •High Flow Months		
<b>Location:</b> Kanaighat Upazila of Sylhet District	<b>Location:</b> Kanaighat Upazila of Sylhet District	District	Lowest: 23 m Highest: 82 m Average: 41 m	<ul> <li>(Monsoon Season): July-September</li> <li>•River Bank Overflow</li> <li>Due to Normal Flood: No</li> </ul>		
TRIBUTARY	DISTRIBUTARY	BRANCH	Nature:			
Х	Nokla-Sundrakasi	x	Meandering			
	ISDI		RBHANGA RIVE 1-tidal, Seasonal Rive	R; BWDB Id: NE-4		
OFFTAKE	OUTFALL	TRAVEL PATH	DESCRIPTION	DISCHARGE	<b>BWDB STATION</b>	
Hilly Area/ River/ Haor/ Baor/ Beel:	River/ Haor/ Baor/ Beel/Sea:		Length: 45 km	•Flow Less Months: January-April	•Waterlevel: N/A •Discharge: N/A	
Surma River	Kushiyara River	Golapganj, Dakshin Surma,	Width:	•Low Flow Months (Dry Season): N/A •High Flow Months	•Sediment Discharge: N/A •Salinity: N/A •Water Quality: N/A	
<b>Location:</b> Golapganj Upazila of Sylhet District	<b>Location:</b> Balaganj Upazila of Sylhet District	Balaganj Upazila of Sylhet District	Lowest: 16 m Highest: 63 m Average: 42 m	<ul> <li>(Monsoon Season): July-</li> <li>September</li> <li>•River Bank Overflow</li> <li>Due to Normal Flood: Yes</li> </ul>	•Cross-Section: N/A	
TRIBUTARY	DISTRIBUTARY	BRANCH	Nature:	Due to Mormai Flood. 105		
Х	X	X	Meandering			

UPDAKHALI RIVER; BWDB Id: NE-5 Non-tidal, Perennial River							
OFFTAKE	OUTFALL	TRAVEL PATH	DESCRIPTION	DISCHARGE	<b>BWDB STATION</b>		
Hilly Area/ River/ Haor/ Baor/ Beel:	r/ Beel· Beel/Sea: Kalmakanda Upazila		Length: 51 km	•Flow Less Months: N/A •Low Flow Months (Dry	•Waterlevel: N/A •Discharge: N/A •Sediment Discharge:		
India	(Dharmapasha) River	of Netrakona District; Dharmapasha	Width:	Season): February-April •High Flow Months	N/A •Salinity: N/A		
<b>Location:</b> Kalmakanda Upazila of Netrakona District	<b>Location:</b> Dharmapasha Upazila of Sunamganj District	Upazila of Sunamganj District Average: 92 m		<ul> <li>(Monsoon Season): July-</li> <li>September</li> <li>•River Bank Overflow</li> </ul>	•Water Quality: N/A •Cross-Section: N/A		
TRIBUTARY	DISTRIBUTARY	BRANCH	Nature:	Due to Normal Flood:			
Atrakhali, Kharno- Balja, Gumai	Х	Х	Meandering	Yes			
		UMIYAM RIVER Transboundary, Non-					
OFFTAKE	OUTFALL	TRAVEL PATH	DESCRIPTION	DISCHARGE	<b>BWDB STATION</b>		
Hilly Area/ River/ Haor/ Baor/ Beel: India (Khasia-Jainta	River/ Haor/ Baor/ Beel/Sea:	Dowarabazar,	Length: 5 km	•Flow Less Months: N/A •Low Flow Months (Dry	•Waterlevel: N/A •Discharge: N/A •Sediment Discharge:		
Hill)	Jalia Chara (Bholaganj) River	Chhatak Upazila of	Width:	Season): February-April •High Flow Months	N/A •Salinity: N/A		
<b>Location:</b> Dowarabazar Upazila of Sunamganj District	<b>Location:</b> Chhatak Upazila of Sunamganj District	Sunamganj District	Lowest: 15 m Highest: 70 m Average: 35 m	<ul> <li>(Monsoon Season): July-</li> <li>September</li> <li>•River Bank Overflow</li> </ul>	•Water Quality: N/A •Cross-Section: N/A		
TRIBUTARY	DISTRIBUTARY	BRANCH	Nature:	<b>Due to Normal Flood:</b> Yes			
X	X	X	Meandering				

KARNAJHORA RIVER; BWDB Id: NE-7 Non-tidal, Perennial River						
OFFTAKE	OUTFALL	TRAVEL PATH	DESCRIPTION	DISCHARGE	<b>BWDB STATION</b>	
Hilly Area/ River/ Haor/ Baor/ Beel:	aor/ River/Haor/ Baor/ Beel/Sea: Baksigani Unazila Length: 23 km		•Flow Less Months: N/A •Low Flow Months (Dry Season): February-April	•Waterlevel: N/A •Discharge: N/A •Sediment Discharge: N/A		
India	Mirgi River	of Jamalpur District; Sreebardi	Width:	•High Flow Months	•Salinity: N/A •Water Quality: N/A •Cross-Section: N/A	
<b>Location:</b> Baksiganj Upazila of Jamalpur District	<b>Location:</b> Sreebardi Upazila of Sherpur District	Upazila of Sherpur District	Lowest: 11 m Highest: 58 m Average: 42 m (Monsoon Season): July- September •River Bank Overflow Due to Normal Flood:	September •River Bank Overflow		
TRIBUTARY	Distributary	BRANCH	Nature:			
Х	Х	Х	Meandering			
			LJA RIVER; BW -tidal, Seasonal Rive			
OFFTAKE	OUTFALL	TRAVEL PATH	DESCRIPTION	DISCHARGE	<b>BWDB STATION</b>	
Hilly Area/ River/ Haor/ Baor/ Beel:	River/ Haor/ Baor/ Beel/Sea:		Length: 21 km	•Flow Less Months: January-April •Low Flow Months (Dry	•Waterlevel: SW 263.1- Kalmakanda (NTWL) •Discharge: N/A	
India	Updakhali River	Upazila of Netrakona District	Width:	Season): N/A •High Flow Months	•Sediment Discharge: N/A •Salinity: N/A	
<b>Location:</b> Kalmakanda	<b>Location:</b> Kalmakanda		Lowest. Io m	(Monsoon Season): July- September	•Water Quality: N/A •Cross-Section: N/A	
Upazila of Netrakona District	Upazila of Netrakona District		Highest: 29 m Average: 23 m	•River Bank Overflow Due to Normal Flood:		
TRIBUTARY	DISTRIBUTARY	BRANCH	Nature:	No		
X	Х	X	Meandering			

KORIS RIVER; BWDB Id: NE-9 Non-tidal, Perennial River						
OFFTAKE	OUTFALL	TRAVEL PATH	DESCRIPTION	DISCHARGE	<b>BWDB STATION</b>	
Hilly Area/ River/ Haor/ Baor/ Beel:	River/ Haor/ Baor/ Beel/Sea:		Length: 7 km	•Flow Less Months: N/A	•Waterlevel: N/A •Discharge: N/A •Sediment Discharge: N/A •Salinity: N/A	
Pabijuri-Kusi Gang-Kusiya River	Pora Khal-Khaiya River	Jaintiapur, Kanaighat Upazila	Width: Lowest: 16 m	•Low Flow Months (Dry Season): February-April		
<b>Location:</b> Jaintiapur Upazila of Sylhet District	<b>Location:</b> Kanaighat Upazila of Sylhet District	of Sylhet District		Highest: 46 m Average: 28 m	•High Flow Months (Monsoon Season): July- September •River Bank Overflow	•Water Quality: N/A •Cross-Section: N/A
TRIBUTARY	DISTRIBUTARY	BRANCH	<b>Nature:</b> Meandering	<b>Due to Normal Flood:</b> Yes		
X	Х	Х				
	]	KACHA MATIA Non-tid	RIVER; BWDB al, Seasonal River	Id: NE-10		
OFFTAKE	OUTFALL	TRAVEL PATH	DESCRIPTION	DISCHARGE	<b>BWDB STATION</b>	
Hilly Area/ River/ Haor/ Baor/ Beel:	River/ Haor/ Baor/ Beel/Sea:	Ishwarganj,	Length: 50 km	•Flow Less Months: January-April •Low Flow Months (Dry	•Waterlevel: N/A •Discharge: N/A •Sediment Discharge: N/A	
Soai River	Bathail River	Gauripur, Nandail Upazila of	Width:	Season): N/A •High Flow Months	•Salinity: N/A •Water Quality: N/A	
<b>Location:</b> Ishwarganj Upazila of Mymensingh District	<b>Location:</b> Nandail Upazila of Mymensingh District	Mymensingh District	Lowest: 53 m Highest: 165 m Average: 117 m	<ul> <li>(Monsoon Season): July-</li> <li>September</li> <li>•River Bank Overflow</li> <li>Due to Normal Flood:</li> </ul>	•Cross-Section: N/A	
TRIBUTARY	DISTRIBUTARY	BRANCH	Nature:	No		
X	Х	Х	Meandering			

KAPNA RIVER; BWDB Id: NE-11 Non-tidal, Perennial River						
OFFTAKE	OUTFALL	TRAVEL PATH	DESCRIPTION	DISCHARGE	<b>BWDB STATION</b>	
Hilly Area/ River/ Haor/ Baor/ Beel:	River/ Haor/ Baor/ Beel/Sea:	Golapganj,	Length: 27 km	•Flow Less Months: N/A •Low Flow Months (Dry	•Low Flow Months (Dry •Discharge: N/A	•Discharge: N/A
Pabijuri-Kusi Gang- Kusiya River	Sari Gowain River	Jaintiapur, Gowainghat	Width:	Season): February-April •High Flow Months	•Sediment Discharge: N/A	
<b>Location:</b> Golapganj Upazila of Sylhet District	<b>Location:</b> Gowainghat Upazila of Sylhet District	Upazila of Sylhet District	Highest: 97 m Average: 78 m	Highest: 97 m Average: 78 m	•River Bank Overflow Due to Normal Flood:	•Salinity: N/A •Water Quality: N/A •Cross-Section: N/A
TRIBUTARY	DISTRIBUTARY	BRANCH	Nature:	No		
Bekra, Pora Khal- Khaiya	Х	X	Meandering			
	ŀ	KAMARKHAL RI Non-tidal,	IVER; BWDB Id , Seasonal River	: NE-12		
OFFTAKE	OUTFALL	TRAVEL PATH	DESCRIPTION	DISCHARGE	<b>BWDB STATION</b>	
Hilly Area/ River/	River/ Haor/ Baor/	Chhatak,	Length: 22 km	•Flow Less Months: January-April	•Waterlevel: N/A •Discharge: N/A	
Haor/ Baor/ Beel: Khazenchi River	Beel/Sea: Naljur River	River Upazila of ion: thpur a of Upazila of Sunamganj District; Jagannathpur Upazila of Sunamganj District;	Width:	•Low Flow Months (Dry Season): N/A	•Sediment Discharge: N/A	
<b>Location:</b> Chhatak Upazila of Sunamganj District	<b>Location:</b> Jagannathpur Upazila of Sunamganj District		Jagannathpur Upazila of	Lowest: 15 m Highest: 33 m Average: 27 m	•High Flow Months (Monsoon Season): July- September; •River Bank Overflow	•Salinity: N/A •Water Quality: N/A •Cross-Section: N/A
TRIBUTARY	DISTRIBUTARY	BRANCH	Nature: Meandering	Due to Normal Flood:		
X	х	Х		No		

KAMARKHALI RIVER; BWDB Id: NE-13 Non-tidal, Perennial River									
OFFTAKE	OUTFALL	TRAVEL PATH	DESCRIPTION	DISCHARGE	<b>BWDB STATION</b>				
Hilly Area/ River/ Haor/ Baor/ Beel:	River/ Haor/ Baor/ Beel/Sea:	<b></b>	Length: 35 km	•Flow Less Months: N/A •Low Flow Months (Dry Season): February-April	•Waterlevel: N/A •Discharge: N/A •Sediment Discharge:				
Mohasingh River	Kalni River	Dakshin Sunamganj, Jagannathpur, Derai	Width:	•High Flow Months	N/A				
<b>Location:</b> Dakshin Sunamganj Upazila of Sunamganj District	<b>Location:</b> Derai Upazila of Sunamganj District	Upazila of Sunamganj District	Lowest: 45 m Highest: 72 m	(Monsoon Season): July- September •River Bank Overflow Due to Normal Flood: Yes	•Salinity: N/A •Water Quality: N/A •Cross-Section: N/A				
TRIBUTARY	DISTRIBUTARY	BRANCH	Nature: Meandering	105					
x	X	Х	Wieandernig						
	KA	LDAHAR-KANYA Non-ti	KUL RIVER; BV	WDB Id: NE-14					
OFFTAKE	OUTFALL	TRAVEL PATH	DESCRIPTION	DISCHARGE	<b>BWDB STATION</b>				
Hilly Area/ River/ Haor/ Baor/ Beel:	<b>River/ Haor/</b> <b>Baor/ Beel/Sea:</b> Piyain		Length: 18 km	•Flow Less Months: January-April •Low Flow Months (Dry	•Waterlevel: N/A •Discharge: N/A •Sediment Discharge:				
Baulai (Balua) River	(Sunamganj- Netrakona) River	Jamalganj, Derai Upazila of	Width:	Season): N/A •High Flow Months	N/A •Salinity: N/A				
<b>Location:</b> Jamalganj Upazila of Sunamganj District	<b>Location:</b> Derai Upazila of Sunamganj District	Sunamganj District	Lowest: 23 m Highest: 138 m Average: 62 m	<ul> <li>(Monsoon Season): July-September</li> <li>•River Bank Overflow</li> <li>Due to Normal Flood:</li> </ul>	•Water Quality: N/A •Cross-Section: N/A				
TRIBUTARY	DISTRIBUTARY	BRANCH	Nature:	Yes					
Dolta	X	X	Meandering						

KALNI RIVER; BWDB Id: NE-15 Non-tidal, Perennial River									
OFFTAKE	OUTFALL	TRAVEL PATH	DESCRIPTION	DISCHARGE	<b>BWDB STATION</b>				
Hilly Area/ River/ Haor/ Baor/ Beel:	River/ Haor/ Baor/ Beel/Sea:	Derai, Sulla	Length: 32 km	•Flow Less Months: N/A •Low Flow Months (Dry Season): February-April	•Waterlevel: SW 269.5- Derai (NTWL) •Discharge: N/A				
Old Surma River	Chamti River	Upazila of Sunamganj	Width:	•High Flow Months	•Sediment Discharge: N/A				
<b>Location:</b> Derai Upazila of Sunamganj District	<b>Location:</b> Sulla Upazila of Sunamganj District	District	Lowest: 43 m Highest: 70 m Average: 57 m	<ul> <li>(Monsoon Season): July-</li> <li>September</li> <li>•River Bank Overflow</li> <li>Due to Normal Flood: No</li> </ul>	•Salinity: N/A •Water Quality: N/A •Cross-Section: N/A				
TRIBUTARY	DISTRIBUTARY	BRANCH	Nature:						
Kamarkhali	Х	Х	Meandering						
			IORA RIVER; BV n-tidal, Perennial Riv						
OFFTAKE	OUTFALL	TRAVEL PATH	DESCRIPTION	DISCHARGE	<b>BWDB STATION</b>				
Hilly Area/ River/ Haor/ Baor/ Beel:	River/ Haor/ Baor/ Beel/Sea:	Kalmakanda,	Length: 9 km	•Flow Less Months: N/A •Low Flow Months (Dry	•Waterlevel: N/A •Discharge: N/A				
India	Atrakhali River	Durgapur Upazila of	Width:	Season): February-April •High Flow Months	•Sediment Discharge: N/A •Salinity: N/A				
<b>Location:</b> Kalmakanda Upazila of Netrakona District	<b>Location:</b> Durgapur Upazila of Netrakona District	Netrakona District	Lowest: 20 m Highest: 45 m Average: 29 m	hest: 45 m September	•Water Quality: N/A •Cross-Section: N/A				
TRIBUTARY	DISTRIBUTARY	BRANCH	Nature:	-					
X	X	X	Meandering						

	KUSHIYARA RIVER; BWDB Id: NE-17 Transboundary, Tidal, Perennial River									
OFFTAKE	OUTFALL	TRAVEL PATH	DESCRIPTION	DISCHARGE	<b>BWDB STATION</b>					
Hilly Area/ River/ Haor/ Baor/ Beel: Barak (India)	<b>River/ Haor/</b> <b>Baor/ Beel/Sea:</b> Meghna (Upper) River	Zakiganj, Beani Bazar, Golapganj, Fenchuganj, Balaganj Upazila of Sylhet District; Rajnagar	<b>Length:</b> 288 km	•Flow Less Months: N/A •Low Flow Months (Dry Season): February-April; Approx. Flow: 25.02 cumec (March, SW 173-	•Waterlevel: SW 172.5-Amalshid, 172-Amalshid, 173-Shaowla (NTWL), 174-Fenchuganj, 175-Monumukh,					
River	Kiver	Upazila of Maulvibazar District; Nabiganj,		Shaowla)	175.5-Sherpur, 270-Markuli,					
<b>Location:</b> Zakiganj Upazila of Sylhet District	<b>Location:</b> Austagram Upazila of Kishoreganj District	Baniachong, Ajmiriganj, Lakhai Upazila of Habiganj District; Jagannathpur. Derai, Sulla Upazila of Sunamganj District; Itna, Mithamain, Austagram Upazila of Kishoreganj District	<b>Width:</b> Lowest: 196 m Highest: 347 m Average: 268 m	<ul> <li>High Flow Months (Monsoon Season): July- September; Approx. Flow: 2960 cumec (August, SW 173- Shaowla)</li> <li>River Bank Overflow Due to Normal Flood: Yes</li> </ul>	<ul> <li>271-Ajmiriganj,</li> <li>272-Madna (TDWL)</li> <li>•Discharge: SW 173-Shaowla,</li> <li>175.5-Sherpur (NTQ)</li> <li>•Sediment Discharge: N/A</li> <li>•Salinity: N/A</li> </ul>					
TRIBUTARY	DISTRIBUTARY	BRANCH	Nature:	•Highest tidal range 30 cm	•Water Quality: N/A					
Juri, Naljur, Manu, Isdhar Khal-Barbhanga	Sonai-Bordal	Bijna-Guinggajuri, Bibiana	Meandering, Flood flow slope 6 cm/km		•Cross-Section: RMKUS # 1-16					

	KORANGI RIVER; BWDB Id: NE-18 Non-tidal, Perennial River									
OFFTAKE	OUTFALL	TRAVEL PATH	DESCRIPTION	DISCHARGE	<b>BWDB STATION</b>					
Hilly Area/ River/ Haor/	River/ Haor/ Baor/ Beel/Sea:	Baniachong,	Length: 58 km	•Flow Less Months: N/A •Low Flow Months (Dry Season): February-April	•Waterlevel: SW 138- Sofiabad (NTWL) •Discharge: SW 138-					
<b>Baor/ Beel:</b> Hilly Region	Bijna-Guinggajuri River	Habiganj Sadar, Bahubal,	Width:	•High Flow Months	Sofiabad (NTQ)					
<b>Location:</b> Chunarughat Upazila of Habiganj District	<b>Location:</b> Baniachong Upazila of Habiganj District	Chunarughat Upazila of Habiganj District	Width: Lowest: 21 m Highest: 73 m Average: 35 m	(Monsoon Season): July- September •River Bank Overflow Due to Normal Flood: Yes	•Sediment Discharge: N/A •Salinity: N/A •Water Quality: N/A •Cross-Section: N/A					
TRIBUTARY	DISTRIBUTARY	BRANCH	Nature:							
X	Х	X	Meandering							
			HI RIVER; BWDI n-tidal, Seasonal Rive							
OFFTAKE	OUTFALL	TRAVEL PATH	DESCRIPTION	DISCHARGE	<b>BWDB STATION</b>					
Hilly Area/ River/ Haor/	River/ Haor/ Baor/ Beel/Sea:	Chhatak Upazila of Sunamganj	Length: 27 km	•Flow Less Months: January-April	•Waterlevel: SW 308- Khazenchigaon (NTWL)					
Baor/ Beel: Surma River	Dauka River	District; Bishwanath,	Width:	•Low Flow Months (Dry Season): N/A	•Discharge: N/A •Sediment Discharge: N/A •Salinity: N/A •Water Quality: N/A •Cross-Section: N/A					
<b>Location:</b> Bishwanath Upazila of Sylhet District	<b>Location:</b> Chhatak Upazila of Sunamganj District	Sylhet Sadar Upazila of Sylhet District	Highest: 76 m Average: 33 m • <b>Rive</b>	<ul> <li>High Flow Months (Monsoon Season): July- September •River Bank Overflow Due to Normal Flood: No </li> </ul>						
TRIBUTARY	DISTRIBUTARY	BRANCH	Nature:	Due to Horman Flood, NO						
х	Kamarkhal	Х	Meandering							

KHASIMARA RIVER; BWDB Id: NE-20 Non-tidal, Seasonal River								
OFFTAKE	OUTFALL	TRAVEL PATH	DESCRIPTION	DISCHARGE	<b>BWDB STATION</b>			
Hilly Area/ River/ Haor/ Baor/ Beel:	River/ Haor/ Baor/ Beel/Sea:	Dowarabazar	Length: 13 km	•Flow Less Months: January-April •Low Flow Months (Dry	•Waterlevel: SW 3337- Urargaon (NTWL) •Discharge: SW 3337-			
India	Surma River	Upazila of	Width:	Season): N/A	Urargaon (NTQ)			
<b>Location:</b> Dowarabazar Upazila of Sunamganj District	<b>Location:</b> Dowarabazar Upazila of Sunamganj District	Sunamganj District	Lowest: 48 m Highest: 147 m Average: 91 m	<ul> <li>High Flow Months (Monsoon Season): July- September •River Bank Overflow Due to Normal Flood: Yes </li> </ul>	•Sediment Discharge: N/A •Salinity: N/A •Water Quality: N/A •Cross-Section: N/A			
TRIBUTARY	DISTRIBUTARY	BRANCH	Nature:					
Х	Х	Х	Meandering					
			IVER; BWDB Ic tidal, Seasonal Riv					
OFFTAKE	OUTFALL	TRAVEL PATH	DESCRIPTION	DISCHARGE	<b>BWDB STATION</b>			
Hilly Area/ River/ Haor/ Baor/ Beel: Pora Khal-Khaiya	<b>River/ Haor/ Baor/</b> <b>Beel/Sea:</b> Pabijuri-Kusi Gang-	Coursinghot	Length: 11 km	•Flow Less Months: January-April •Low Flow Months (Dry	•Waterlevel: N/A •Discharge: N/A •Sediment Discharge: N/A			
River	Kusiya River	Gowainghat, Jaintiapur Upazila of Sylhet	Width:	Season): N/A •High Flow Months	•Salinity: N/A •Water Quality: N/A			
<b>Location:</b> Gowainghat Upazila of Sylhet District	<b>Location:</b> Jaintiapur Upazila of Sylhet District	District	Lowest: 15 m Highest: 45 m Average: 24 m	<ul> <li>(Monsoon Season): July-September</li> <li>•River Bank Overflow Due to Normal Flood: Yes</li> </ul>	•Cross-Section: N/A			
TRIBUTARY	DISTRIBUTARY	BRANCH	Nature:					
Х	X	Х	Meandering					

	KHOWAI RIVER; BWDB Id: NE-22 Transboundary, Non-tidal, Perennial River									
OFFTAKE	OUTFALL	TRAVEL PATH	DESCRIPTION	DISCHARGE	<b>BWDB STATION</b>					
Hilly Area/ River/ Haor/ Baor/ Beel: India	<b>River/ Haor/</b> <b>Baor/ Beel/Sea:</b> Kushiyara River	Chunarughat, Bahubal, Baniachong, Habiganj Sadar,	Length: 91 km Width:	•Flow Less Months: N/A •Low Flow Months (Dry Season): February-April; Approx. Flow: 0.82 cumec	•Waterlevel: SW 157-Ballah, 158-Chunarughat, 158.1- Sayestaganj, 159-Habiganj (NTWL)					
<b>Location:</b> Chunarughat of Habiganj District	<b>Location:</b> Austagram of Kishoreganj District	Lakhai of Habiganj District; Austagram of Kishoreganj District	Lowest: 83 m Highest: 133 m Average: 106 m	(March, SW 158.1-Sayestaganj) •High Flow Months (Monsoon Season): July-September; Approx. Flow: 1076 cumec	•Discharge: SW 158.1- Sayestaganj (NTQ) •Sediment Discharge: SW 158.1-Sayestaganj					
TRIBUTARY	DISTRIBUTARY	BRANCH	<b>Nature:</b> Meandering, Flood flow slope 22	(July, SW 158.1-Sayestaganj) •River Bank Overflow Due to	•Salinity: N/A •Water Quality: N/A					
x	х	х	cm/km	Normal Flood: Yes	•Cross-Section: RMKH #1-12					
			AI RIVER; BWDB I Non-tidal, Seasonal Riv							
OFFTAKE	OUTFALL	TRAVEL PATH	DESCRIPTION	DISCHARGE	<b>BWDB STATION</b>					
Hilly Area/ River/ Haor/ Baor/ Beel:	River/ Haor/ Baor/ Beel/Sea:	Netrakona Sadar,	Length: 44 km	•Flow Less Months: January- April •Low Flow Months (Dry	•Waterlevel: N/A •Discharge: N/A •Sediment Discharge: N/A					
Someswari River	Updakhali River	Barhatta, Kalmakanda of	Width:	Season): N/A	•Salinity: N/A					
<b>Location:</b> Netrakona Sadar of Netrakona District	<b>Location:</b> Dharmapasha of Sunamganj District	Netrakona District; Dharmapasha of Sunamganj District	Lowest: 10 m Highest: 47 m Average: 20 m	<ul> <li>High Flow Months (Monsoon Season): July-September</li> <li>River Bank Overflow Due to Normal Flood: Yes</li> </ul>	•Water Quality: N/A •Cross-Section: N/A					
TRIBUTARY	DISTRIBUTARY	BRANCH	Nature: Meandering,							
Х	Atrakhali	Х	Flood flow slope 3 cm/km							

	GHAGTIA RIVER; BWDB Id: NE-24 Non-tidal, Seasonal River									
OFFTAKE	OUTFALL	TRAVEL PATH	DESCRIPTION	DISCHARGE	<b>BWDB STATION</b>					
Hilly Area/ River/ Haor/ Baor/ Beel: India	<b>River/ Haor/ Baor/</b> <b>Beel/Sea:</b> Bhogai Kangsho River	Haluaghat,	Length: 56 km Width:	•Flow Less Months: January-April •Low Flow Months (Dry Season): N/A	•Waterlevel: N/A •Discharge: N/A •Sediment Discharge: N/A					
<b>Location:</b> Haluaghat Upazila of Mymensingh District	Location: Dhobaura Upazila of Mymensingh District	Dhobaura Upazila of Mymensingh District	Lowest: 13 m Highest: 34 m Average: 21 m	•High Flow Months (Monsoon Season): July-September •River Bank Overflow	•Salinity: N/A •Water Quality: N/A •Cross-Section: N/A					
TRIBUTARY	DISTRIBUTARY	BRANCH	Nature:	<b>Due to Normal Flood:</b> Yes						
Satar Khali	X	Х	Meandering, Flood flow slope 4 cm/km							
	GHANU	•	JKHA) RIVER; BW l, Seasonal River	DB Id: NE-25						
OFFTAKE	OUTFALL	TRAVEL PATH	DESCRIPTION	DISCHARGE	<b>BWDB STATION</b>					
Hilly Area/ River/ Haor/ Baor/ Beel: Surma River	<b>River/ Haor/ Baor/</b> <b>Beel/Sea:</b> Mohasingh River	Chhatak, Dakshin	Length: 33 km Width:	•Flow Less Months: January-April •Low Flow Months	•Waterlevel: N/A •Discharge: N/A •Sediment Discharge:					
<b>Location:</b> Chhatak Upazila of Sunamganj District	<b>Location:</b> Dakshin Sunamganj Upazila of Sunamganj District	Sunamganj Upazila of Sunamganj District	Lowest: 42 m Highest: 90 m Average: 61 m	(Dry Season): N/A •High Flow Months (Monsoon Season): July-September •River Bank Overflow	N/A •Salinity: N/A •Water Quality: N/A •Cross-Section: N/A					
TRIBUTARY	DISTRIBUTARY	BRANCH	Nature:	Due to Normal Flood:						
Botor Khal	х	Х	Meandering, Flood flow slope 6 cm/km	Yes						

GHORA UTRA RIVER; BWDB Id: NE-26 Tidal, Seasonal River									
OFFTAKE	OUTFALL	TRAVEL PATH	DESCRIPTION	DISCHARGE	<b>BWDB STATION</b>				
Hilly Area/ River/ Haor/ Baor/ Beel: Dhanu River	<b>River/ Haor/</b> <b>Baor/ Beel/Sea:</b> Meghna (Upper) River	Nikli, Austagram, Bajitpur Upazila of	Length: 33 km Width: Lowest: 291 m	<ul> <li>Flow Less Months: January-April</li> <li>Low Flow Months (Dry Season): N/A</li> <li>High Flow Months</li> </ul>	•Waterlevel: SW 74- Dilapur (TDWL) •Discharge: N/A •Sediment Discharge: N/A				
<b>Location:</b> Nikli Upazila of Kishoreganj District	<b>Location:</b> Bajitpur Upazila of Kishoreganj District	Kishoreganj District	Lowest: 291 m Highest: 664 m Average: 439 m	<ul> <li>(Monsoon Season): July-September</li> <li>•River Bank Overflow Due to Normal Flood: Yes</li> </ul>	•Salinity: N/A •Water Quality: N/A •Cross-Section: N/A				
TRIBUTARY	DISTRIBUTARY	BRANCH	Nature:	•Highest tidal range 50 cm					
Singua	Х	Х	Meandering, Flood flow slope 0.2 cm/km						
			I RIVER; BWDB Ic on-tidal, Seasonal Rive						
OFFTAKE	OUTFALL	TRAVEL PATH	DESCRIPTION	DISCHARGE	<b>BWDB STATION</b>				
Hilly Area/ River/ Haor/ Baor/ Beel: Kalni River	<b>River/ Haor/</b> <b>Baor/ Beel/Sea:</b> Mora Surma River	Derai, Sulla Upazila of Sunamganj District;	Length: 59 km Width:	•Flow Less Months: January-April •Low Flow Months (Dry Season): N/A	•Waterlevel: SW 269.5- Derai (NTWL) •Discharge: N/A •Sediment Discharge:				
Location: Derai Upazila of Sunamganj District	<b>Location:</b> Itna Upazila of Kishoreganj District	Itna Upazila of Kishoreganj District	Lowest: 43 m Highest: 135 m Average: 72 m	<ul> <li>High Flow Months</li> <li>(Monsoon Season): July-</li> <li>September</li> <li>River Bank Overflow Due</li> <li>to Normal Flood: No</li> </ul>	N/A •Salinity: N/A •Water Quality: N/A •Cross-Section: N/A				
TRIBUTARY	DISTRIBUTARY	BRANCH	Nature:						
Kalni, Betair	Х	Х	Meandering						

CHITALKHALI RIVER; BWDB Id: NE-28 Transboundary, Non-tidal, Seasonal River									
OFFTAKE	OUTFALL	TRAVEL PATH	DESCRIPTION	DISCHARGE	<b>BWDB STATION</b>				
Hilly Area/ River/	River/ Haor/ Baor/		Length: 5225 km	•Flow Less Months: January-April	•Waterlevel: SW 53- Bathkuchi (NTWL)				
Haor/ Baor/ Beel: India	Beel/Sea: Malijhi River	Nalitabari Upazila	Width:	•Low Flow Months (Dry	•Discharge: SW 53- Bathkuchi (NTQ)				
<b>Location:</b> Nalitabari Upazila of Sherpur District	<b>Location:</b> Nalitabari Upazila of Sherpur District	of Sherpur District		,	•Sediment Discharge: N/A •Salinity: N/A				
TRIBUTARY	DISTRIBUTARY	BRANCH	Nature:	•River Bank Overflow	•Water Quality: N/A •Cross-Section: N/A				
Dudhda	Х	X	Meandering	<b>Due to Normal Flood:</b> Yes					
	CHELA RIVER; BWDB Id: NE-29 Non-tidal, Perennial River								
OFFTAKE	OUTFALL	TRAVEL PATH	DESCRIPTION	DISCHARGE	<b>BWDB STATION</b>				
Hilly Area/ River/ Haor/ Baor/ Beel:	<b>River/ Haor/ Baor/</b> <b>Beel/Sea:</b> Piyain (Sylhet-		Length: 10 km	•Flow Less Months: N/A •Low Flow Months (Dry Season): February-April	•Waterlevel: N/A •Discharge: N/A •Sediment Discharge:				
India	Sunamganj) River	Dowarabazar, Chhatak Upazila of	Width:	•High Flow Months (Monsoon Season): July-	N/A •Salinity: N/A				
<b>Location:</b> Dowarabazar Upazila of Sunamganj District	<b>Location:</b> Chhatak Upazila of Sunamganj District	Sunamganj District	Lowest: 26 m Highest: 483 m Average: 189 m	September •River Bank Overflow Due to Normal Flood: Yes	•Water Quality: N/A •Cross-Section: N/A				
TRIBUTARY	DISTRIBUTARY	BRANCH	Nature:						
Х	Х	х	Meandering						

	JAFLONG-DAUKI RIVER; BWDB Id: NE-30 Non-tidal, Perennial River								
OFFTAKE	OUTFALL	TRAVEL PATH	DESCRIPTION	DISCHARGE	<b>BWDB STATION</b>				
Hilly Area/ River/ Haor/	River/ Haor/ Baor/ Beel/Sea:		Length: 12 km	•Flow Less Months: N/A •Low Flow Months (Dry Season):	•Waterlevel: SW 233A- Jaflong (Spill) (NTWL)				
<b>Baor/ Beel:</b> India	Sari Gowain River	Gowainghat Upazila of Sylhet	Width:	February-April; Approx. Flow: 6.21 cumec	•Discharge: SW 233A- Jaflong (Spill) (NTQ)				
<b>Location:</b> Gowainghat Upazila of Sylhet District	<b>Location:</b> Gowainghat Upazila of Sylhet District	District	Lowest: 131 m Highest: 563 m Average: 285 m	<ul> <li>(February, SW 233A-Jaflong (Spill))</li> <li>•High Flow Months (Monsoon Season): July-September;</li> <li>Approx. Flow: 1335.48 cumec</li> </ul>	•Sediment Discharge: N/A •Salinity: N/A •Water Quality: N/A •Cross-Section: N/A				
TRIBUTARY	DISTRIBUTARY	BRANCH		(August, SW 233A-Jaflong (Spill)) •River Bank Overflow Due to Normal Flood: Yes					
Х	X	Х	Meandering						
	JA		IOLAGANJ) RIV Ion-tidal, Seasonal F	/ER; BWDB Id: NE-31 River					
OFFTAKE	OUTFALL	TRAVEL PATH	DESCRIPTION	DISCHARGE	<b>BWDB STATION</b>				
Hilly Area/ River/ Haor/	River/ Haor/ Baor/ Beel/Sea:	Companiganj	Length: 10 km	•Flow Less Months: January-April •Low Flow Months (Dry Season):	•Waterlevel: N/A •Discharge: N/A •Sediment Discharge: N/A •Salinity: N/A •Water Quality: N/A •Cross-Section: N/A				
Baor/ Beel: India	Piyain (Sylhet- Sunamganj) River	Upazila of Sylhet District; Chhatak	Width:	N/A •High Flow Months (Monsoon					
<b>Location:</b> Companiganj Upazila of Sylhet District	<b>Location:</b> Chhatak Upazila of Sunamganj District	Upazila of Sunamganj District	Lowest: 26 m Highest: 483 m Average: 189 m	Season): July-September •River Bank Overflow Due to Normal Flood: Yes					
TRIBUTARY	DISTRIBUTARY	BRANCH	Nature:						
Umiyam	Х	Х	Meandering						

JALUKHALI (CHALTI) RIVER; BWDB Id: NE-32 Transboundary, Tidal, Seasonal River									
OFFTAKE	OUTFALL	TRAVEL PATH	DESCRIPTION	DISCHARGE	<b>BWDB STATION</b>				
Hilly Area/ River/ Haor/ Baor/ Beel:	River/ Haor/ Baor/ Beel/Sea:	Bishwambarpur,	Length: 14 km	•Flow Less Months: January-April	•Waterlevel: SW 333A- Durula, 333-Muslimpur				
India	Surma River	Sunamganj Sadar	Width:	•Low Flow Months (Dry Season): N/A	(NTWL) •Discharge: SW 333A-Durula,				
<b>Location:</b> Bishwambarpur Upazila of Sunamganj District	<b>Location:</b> Sunamganj Sadar Upazila of Sunamganj District	Upazila of Sunamganj District	Lowest: 67 m Highest: 385 m Average: 201 m	•High Flow Months (Monsoon Season): July-September •River Bank Overflow	•Sediment Discharge: N/A •Salinity: N/A •Water Quality: N/A				
TRIBUTARY	DISTRIBUTARY	BRANCH	Nature:	Due to Normal Flood:	•Cross-Section: N/A				
Х	Х	Х	Meandering	Yes					
			VER; BWDB Id: N ary, Non-tidal, Perenn						
OFFTAKE	OUTFALL	TRAVEL PATH	DESCRIPTION	DISCHARGE	<b>BWDB STATION</b>				
Hilly Area/ River/ Haor/ Baor/ Beel:	River/ Haor/ Baor/ Beel/Sea:	Juri, Barlekha Upazila of	Length: 73 km	•Flow Less Months: N/A	•Waterlevel: SW 135A-Juri (Continala Bridge), 135-Juri				
India	Kushiyara River	Maulvibazar District;	Width:	•Low Flow Months (Dry Season): February-	Branch (Shilghat) (NTWL) •Discharge: SW 135A-Juri				
<b>Location:</b> Juri Upazila of Maulvibazar District	<b>Location:</b> Fenchuganj Upazila of Sylhet District	Fenchuganj Upazila of Sylhet District	Lowest: 33 m Highest: 89 m Average: 53 m	April •High Flow Months (Monsoon Season): July-September	(Continala Bridge), 135-Juri Branch (Shilghat) (NTQ) •Sediment Discharge: N/A •Salinity: N/A				
TRIBUTARY	DISTRIBUTARY	BRANCH	Nature:	•River Bank Overflow Due to Normal Flood:	•Water Quality: N/A •Cross-Section: N/A				
X	Х	Х	Meandering, Flood flow slope 8 cm/km	Yes	·Cruss-Section: IN/A				

DAUKA RIVER; BWDB Id: NE-34 Non-tidal, Seasonal River								
OFFTAKE	OUTFALL	TRAVEL PATH	DESCRIPTION	DISCHARGE	<b>BWDB STATION</b>			
Hilly Area/ River/ Haor/ Baor/ Beel:	River/ Haor/ Baor/ Beel/Sea:	Chhatak,	Length: 33 km	•Flow Less Months: January-April	•Waterlevel: N/A •Discharge: N/A			
Botor Khal River	Kamarkhal River	Jagannathpur, Dakshin	Width:	•Low Flow Months (Dry Season): N/A	•Sediment Discharge: N/A			
<b>Location:</b> Chhatak Upazila of Sunamganj District	<b>Location:</b> Dakshin Sunamganj Upazila of Sunamganj District	Sunamganj Upazila of Sunamganj District	Lowest: 29 m Highest: 113 m Average: 60 m	•High Flow Months (Monsoon Season): July- September •River Bank Overflow	•Salinity: N/A •Water Quality: N/A •Cross-Section: N/A			
TRIBUTARY	DISTRIBUTARY	BRANCH	Nature:	Due to Normal Flood:				
Khazenchi	Naljur	Х	Meandering	Yes				
			VER; BWDB Id: N ry, Non-tidal, Seasona					
OFFTAKE	OUTFALL	TRAVEL PATH	DESCRIPTION	DISCHARGE	<b>BWDB STATION</b>			
Hilly Area/ River/ Haor/ Baor/ Beel:	River/ Haor/ Baor/ Beel/Sea:		Length: 13 km	•Flow Less Months: January-April	•Waterlevel: SW 332- Islampur (NTWL)			
India	Piyain (Sylhet- Sunamganj) River	Companiganj Upazila of Sylhet	Width:	•Low Flow Months (Dry Season): N/A	•Discharge: SW 332- Islampur (NTQ)			
<b>Location:</b> Companiganj Upazila of Sylhet District	<b>Location:</b> Companiganj Upazila of Sylhet District	District	Lowest: 54 m Highest: 292 m Average: 158 m	<ul> <li>High Flow Months (Monsoon Season): July- September •River Bank Overflow Due to Normal Flood: No </li> </ul>	•Sediment Discharge: N/A •Salinity: SW 332- Islampur •Water Quality: N/A			
TRIBUTARY	DISTRIBUTARY	BRANCH	Nature:	Due to Horman Flood. NO	•Cross-Section: N/A			
X	Х	Х	Meandering, Flood flow slope 4 cm/km					

DUDHDA RIVER; BWDB Id: NE-36 Non-tidal, Seasonal River									
OFFTAKE	OUTFALL	TRAVEL PATH	DESCRIPTION	DISCHARGE	<b>BWDB STATION</b>				
Hilly Area/ River/ Haor/ Baor/ Beel:	River/ Haor/ Baor/ Beel/Sea:		Length: 22 km	•Flow Less Months: January-April	•Waterlevel: N/A •Discharge: N/A				
India	Chitalkhali River	Nalitabari Upazila	Width:	•Low Flow Months (Dry	•Sediment Discharge: N/A				
<b>Location:</b> Nalitabari Upazila of Sherpur District	<b>Location:</b> Nalitabari Upazila of Sherpur District	of Sherpur District	Lowest: 12 m Highest: 22 m Average: 17 m	: 22 m •High Flow Months	•Salinity: N/A •Water Quality: N/A •Cross-Section: N/A				
TRIBUTARY	DISTRIBUTARY	BRANCH	Nature:	•River Bank Overflow Due					
Х	Х	Х	Meandering	to Normal Flood: No					
			RIVER; BWDB Ic		1				
OFFTAKE	OUTFALL	TRAVEL PATH	DESCRIPTION	DISCHARGE	<b>BWDB STATION</b>				
Hilly Area/ River/	River/ Haor/ Baor/ Beel/Sea:		Length: 18 km	•Flow Less Months: January-April	•Waterlevel: N/A •Discharge: N/A				
Haor/ Baor/ Beel: Surma River	Kaldahar- Kanyakul River	Jamalganj Upazila	Width:	•Low Flow Months (Dry Season): N/A	•Sediment Discharge: N/A •Salinity: N/A				
<b>Location:</b> Jamalganj Upazila of Sunamganj District	Location: Jamalganj Upazila of Sunamganj District	of Sunamganj District	Lowest: 18 m Highest: 90 m Average: 53 m	<ul> <li>High Flow Months (Monsoon Season): July- September </li> <li>River Bank Overflow Due</li> </ul>	•Water Quality: N/A •Cross-Section: N/A				
TRIBUTARY	DISTRIBUTARY	BRANCH	Nature:	to Normal Flood: No					
X	Х	Х	Meandering						

	DHANU RIVER; BWDB Id: NE-38 Tidal, Perennial River									
OFFTAKE	OUTFALL	TRAVEL PATH	DESCRIPTION	DISCHARGE	<b>BWDB STATION</b>					
Hilly Area/ River/ Haor/ Baor/ Beel: Baulai (Balua) River	<b>River/ Haor/ Baor/</b> <b>Beel/Sea:</b> Ghora Utra River	Jamalganj of Sunamganj District; Mohanganj.	Length: 90 km Width:	•Flow Less Months: N/A •Low Flow Months (Dry	•Waterlevel: SW 311.4- Chamraghat (NTWL), 72-Khaliajuri, 73-Itna (TDWL)					
<b>Location:</b> Jamalganj of Sunamganj District	<b>Location:</b> Nikli of Kishoreganj District	Khaliajuri of Netrakona District; Itna, Karimganj, Mithamain, Nikli of Kishoreganj District	Lowest: 123 m Highest: 325 m Average: 228 m	Season): February-April •High Flow Months (Monsoon Season): July- September •River Bank Overflow	•Discharge: N/A •Sediment Discharge: N/A •Salinity: N/A					
TRIBUTARY	DISTRIBUTARY	BRANCH		<b>Due to Normal Flood:</b> Yes	•Water Quality: N/A •Cross-Section: RMSN					
Piyain (Sunamganj- Netrakona), Mora Surma, Magra, Narasunda	х	Х	Nature: Meandering	•Highest tidal range 20 cm.	# 1-19					
	DH	ALAI-BISHNAI R Non-tidal,	IVER; BWDB Id: Seasonal River	NE-39						
OFFTAKE	OUTFALL	TRAVEL PATH	DESCRIPTION	DISCHARGE	<b>BWDB STATION</b>					
Hilly Area/ River/ Haor/ Baor/ Beel:	River/ Haor/ Baor/ Beel/Sea:	Netrakona Sadar,	Length: 30 km	•Flow Less Months: January-April	•Waterlevel: N/A •Discharge: N/A					
Bhogai Kangsho River	Baloi River	Barhatta, Mohanganj, Atpara	Width: Lowest: 36 m	•Low Flow Months (Dry Season): N/A	•Sediment Discharge: N/A					
<b>Location:</b> Netrakona Sadar of Netrakona District	<b>Location:</b> Atpara of Netrakona District	Upazila of Netrakona District	Highest: 100 m Average: 67 m	•High Flow Months (Monsoon Season): July- September	•Salinity: N/A •Water Quality: N/A •Cross-Section: N/A					
TRIBUTARY	DISTRIBUTARY	BRANCH	Nature:	•River Bank Overflow Due to Normal Flood:						
X	х	x	Meandering, Flood flow slope 3 cm/km	Yes						

	DHALAI (MAULVIBAZAR) RIVER; BWDB Id: NE-40 Transboundary, Non-tidal, Seasonal River								
OFFTAKE	OUTFALL	TRAVEL PATH	DESCRIPTION	DISCHARGE	<b>BWDB STATION</b>				
Hilly Area/ River/ Haor/ Baor/ Beel:	River/ Haor/ Baor/ Beel/Sea:	Kamalganj, Maulvibazar	Length: 13 km	•Flow Less Months: January-April	•Waterlevel: SW 67- Kamalganj (NTWL)				
India	Manu River	Sadar, Rajnagar	Width:	•Low Flow Months (Dry Season): N/A	•Discharge: SW 67- Kamalganj (NTQ)				
<b>Location:</b> Kamalganj of Maulvibazar District	<b>Location:</b> Rajnagar of Maulvibazar District	Upazila of MaulvibazarLowest: 36 m Highest: 77 m Average: 56 m•High Flow Months (Monsoon Season): July-	Highest: 77 m	•High Flow Months	•Sediment Discharge: N/A •Salinity: N/A				
TRIBUTARY	DISTRIBUTARY	BRANCH	Nature:	•River Bank Overflow	•Water Quality: N/A •Cross-Section: N/A				
х	Х	х	Meandering, Flood flow slope 24 cm/km	<b>Due to Normal Flood:</b> Yes	•Cross-Section: N/A				
	NC		KASI RIVER; BWI tidal, Seasonal River	DB Id: NE-41	1				
OFFTAKE	OUTFALL	TRAVEL PATH	DESCRIPTION	DISCHARGE	<b>BWDB STATION</b>				
Hilly Area/ River/ Haor/ Baor/ Beel:	River/ Haor/ Baor/ Beel/Sea:	T	Length: 24 km	•Flow Less Months: January-April	•Waterlevel: N/A •Discharge: N/A				
Amri Khal River	Pabijuri-Kusi Gang- Kusiya River	Jaintiapur, Kanaighat Upazila of Sylbot	Width:	•Low Flow Months (Dry Season): N/A	•Sediment Discharge: N/A				
<b>Location:</b> Kanaighat Upazila of Sylhet District	<b>Location:</b> Kanaighat Upazila of Sylhet District	Upazila of Sylhet District	Lowest: 30 m Highest: 105 m Average: 50 m	•High Flow Months (Monsoon Season): July- September	•Salinity: N/A •Water Quality: N/A •Cross-Section: N/A				
TRIBUTARY	DISTRIBUTARY	BRANCH	Nature:	•River Bank Overflow Due to Normal Flood:					
Х	Lain	х	Meandering, Flood flow slope 6 cm/km	Yes					

NARASUNDA RIVER; BWDB Id: NE-42 Non-tidal, Seasonal River								
OFFTAKE	OUTFALL	TRAVEL PATH	DESCRIPTION	DISCHARGE	<b>BWDB STATION</b>			
Hilly Area/ River/ Haor/ Baor/ Beel:	River/ Haor/ Baor/ Beel/Sea:	Pakundia, Hossainpur,	Length: 57 km	•Flow Less Months: January-April	•Waterlevel: N/A •Discharge: N/A			
Old Brahmaputra River	Dhanu River	Kishoreganj Sadar, Karimganj, Tarail,	Width: Lowest: 31 m	•Low Flow Months (Dry Season): N/A	•Sediment Discharge: N/A			
<b>Location:</b> Pakundia Upazila of Kishoreganj District	<b>Location:</b> Itna Upazila of Kishoreganj District	Itna Upazila of Kishoreganj District	Highest: 31 m Highest: 159 m Average: 80 m	•High Flow Months (Monsoon Season): July- September •River Bank Overflow	•Salinity: N/A •Water Quality: N/A •Cross-Section: N/A			
TRIBUTARY	DISTRIBUTARY	BRANCH	Nature:	Due to Normal Flood:				
Bathail, Saiduli- Baruni	Х	Х	Meandering	Yes				
			ER; BWDB Id: N I, Seasonal River	NE-43				
OFFTAKE	OUTFALL	TRAVEL PATH	DESCRIPTION	DISCHARGE	<b>BWDB STATION</b>			
Hilly Area/ River/ Haor/ Baor/ Beel:	River/ Haor/ Baor/ Beel/Sea:	Chhatak,	Length: 40 km	•Flow Less Months: January-April	•Waterlevel: N/A •Discharge: N/A			
Dauka River	Kushiyara River	Jagannathpur, Derai, Sulla	Width:	•Low Flow Months (Dry Season): N/A	•Sediment Discharge: N/A			
<b>Location:</b> Chhatak Upazila of	<b>Location:</b> Sulla Upazila of	Upazila of Sunamganj District	Lowest: 37 m Highest: 145 m Average: 96 m	•High Flow Months (Monsoon Season): July-	•Salinity: N/A •Water Quality: N/A			
Sunamganj District	Sunamganj District		Average. 70 III	September	•Cross-Section: N/A			
TRIBUTARY	DISTRIBUTARY	BRANCH	Nature:	•River Bank Overflow Due to Normal Flood:				
Bhabna-Bashia-Bahia Gang, Kamarkhal	Х	Х	Nature: Meandering	Yes				

	NOYA GANG (KHASIAMARA) RIVER; BWDB Id: NE-44 Transboundary, Non-tidal, Seasonal River								
OFFTAKE	OUTFALL	TRAVEL PATH	DESCRIPTION	DISCHARGE	<b>BWDB STATION</b>				
Hilly Area/ River/ Haor/ Baor/ Beel: India	<b>River/ Haor/ Baor/</b> <b>Beel/Sea:</b> Surma River	Dowarabazar Upazila of	Length: 20 km Width:	•Flow Less Months: January-April •Low Flow Months (Dry Season): N/A	•Waterlevel: N/A •Discharge: N/A •Sediment Discharge: N/A				
<b>Location:</b> Dowarabazar Upazila of Sunamganj District	<b>Location:</b> Dowarabazar Upazila of Sunamganj District	Sunamganj District	Nature:	Lowest: 26 mHighest: 83 mAverage: 38 m•High Flow Months(Monsoon Season): JSeptember	•High Flow Months (Monsoon Season): July-	•Salinity: N/A •Water Quality: N/A •Cross-Section: N/A			
TRIBUTARY	DISTRIBUTARY	BRANCH		<b>Due to Normal Flood:</b> Yes					
x	Х	х	flow slope 0.4 cm/km	105					
	NAYA	× .	APUR) RIVER; BV dal, Seasonal River	VDB Id: NE-45					
OFFTAKE	OUTFALL	TRAVEL PATH	DESCRIPTION	DISCHARGE	<b>BWDB STATION</b>				
Hilly Area/ River/	River/ Haor/ Baor/		Length: 16 km	•Flow Less Months: January-April	•Waterlevel: N/A •Discharge: N/A				
Haor/ Baor/ Beel: India	Beel/Sea: Sari Gowain River	Jaintiapur Upazila of Sylhet	Width:	•Low Flow Months (Dry	•Sediment Discharge: N/A				
<b>Location:</b> Jaintiapur Upazila of Sylhet District	<b>Location:</b> Jaintiapur Upazila of Sylhet District	District	Lowest: 31 m Highest: 75 m Average: 50 m	Season): N/A •High Flow Months (Monsoon Season): July- September	•Salinity: N/A •Water Quality: N/A •Cross-Section: N/A				
TRIBUTARY	DISTRIBUTARY	BRANCH	Nature:	•River Bank Overflow					
Bar Gang	х	Х	Meandering	<b>Due to Normal Flood:</b> Yes					

NETAI RIVER; BWDB Id: NE-46 Transboundary, Non-tidal, Seasonal River								
OFFTAKE	OUTFALL	TRAVEL PATH	DESCRIPTION	DISCHARGE	<b>BWDB STATION</b>			
Hilly Area/ River/ Haor/ Baor/ Beel: India	<b>River/ Haor/</b> <b>Baor/ Beel/Sea:</b> Bhogai Kangsho River	Dhobaura Upazila of Mymensingh District; Durgapur	Length: 36 km Width:	•Flow Less Months: January-April •Low Flow Months (Dry Season): N/A	•Waterlevel: SW 314- Gosigaon (NTWL) •Discharge: SW 314- Gosigaon (NTQ)			
<b>Location:</b> Dhobaura of Mymensingh District	<b>Location:</b> Durgapur of Netrakona District	Upazila of Netrakona District	Lowest: 29 m Highest: 149 m Average: 74 m	•High Flow Months (Monsoon Season): July- September •River Bank Overflow	•Sediment Discharge: N/A •Salinity: N/A			
TRIBUTARY	DISTRIBUTARY	BRANCH	Nature:	•River Bank Overflow Due to Normal Flood:	•Water Quality: N/A •Cross-Section: N/A			
Х	Satar Khali	Bedori Khal	Meandering	Yes				
	PA		ALA RIVER; BWI dal, Seasonal River	DB Id: NE-47				
OFFTAKE	OUTFALL	TRAVEL PATH	DESCRIPTION	DISCHARGE	<b>BWDB STATION</b>			
Hilly Area/ River/ Haor/ Baor/ Beel: Jadukata-Rakti River	<b>River/ Haor/</b> <b>Baor/ Beel/Sea:</b> Baulai (Balua) River	Tahirpur, Dharmapasha,	Length: 40 km Width: Lowest: 18 m Highest: 370 m Average: 129 m	•Flow Less Months: January-April •Low Flow Months (Dry Season): N/A	•Waterlevel: N/A •Discharge: N/A •Sediment Discharge: N/A			
<b>Location:</b> Tahirpur Upazila of Sunamganj District	<b>Location:</b> Jamalganj Upazila of Sunamganj District	Jamalganj Upazila of Sunamganj District		<ul> <li>High Flow Months (Monsoon Season): July-September •River Bank Overflow </li> </ul>	•Salinity: N/A •Water Quality: N/A •Cross-Section: N/A			
TRIBUTARY	DISTRIBUTARY	BRANCH	Nature: Meandering, Flood flow Slope 2 cm/km	<b>Due to Normal Flood:</b> Yes				
X	Х	Х						

PABIJURI-KUSI GANG-KUSIYA RIVER; BWDB Id: NE-48 Non-tidal, Seasonal River								
OFFTAKE	OUTFALL	TRAVEL PATH	DESCRIPTION	DISCHARGE	<b>BWDB STATION</b>			
Hilly Area/ River/ Haor/ Baor/ Beel:	River/ Haor/		Length: 38 km	•Flow Less Months: January-April	•Waterlevel: N/A •Discharge: N/A			
Nokla-Sundrakasi River	Baor/ Beel/Sea: Surma River	Kanaighat, Jaintiapur, Golapganj, Sylhet	Width:	•Low Flow Months (Dry Season): N/A	•Sediment Discharge: N/A			
<b>Location:</b> Kanaighat Upazila of Sylhet District	<b>Location:</b> Sylhet Sadar Upazila of Sylhet District	Sadar Upazila of Sylhet District	Lowest: 24 m Highest: 50 m Average: 34 m	<ul> <li>High Flow Months         <ul> <li>(Monsoon Season): July-September</li> <li>River Bank Overflow</li> <li>Due to Normal Flood:</li> </ul> </li> </ul>	•Salinity: N/A •Water Quality: N/A •Cross-Section: N/A			
TRIBUTARY	DISTRIBUTARY	BRANCH	Nature:	Yes				
Khepa, Nokla- Sundrakasi	Kapna, Koris	Х	Meandering, Flood flow slope 0.032 cm/km					
	PIYAIN	•	AMGANJ) RIVER; B' ry, Non-tidal, Seasonal Ri					
OFFTAKE	OUTFALL	TRAVEL PATH	DESCRIPTION	DISCHARGE	<b>BWDB STATION</b>			
Hilly Area/ River/ Haor/ Baor/ Beel:	River/ Haor/ Baor/ Beel/Sea:	Gowainghat, Companiganj	Length: 51 km	•Flow Less Months: January-April	•Waterlevel: SW 233- Protappur, 234-			
India	Surma River	Upazila of Sylhet District; Chhatak	Width: Lowest: 45 m	•Low Flow Months (Dry Season): N/A	Companiganj (NTWL) •Discharge: SW 233-			
<b>Location:</b> Gowainghat Upazila	<b>Location:</b> Chhatak Upazila of	Upazila of Sunamganj	Highest: 189 m	•High Flow Months (Monsoon Season): July-	Protappur (NTQ) •Sediment Discharge:			
of Sylhet District	Sunamganj District	District	Average: 115 m	September •River Bank Overflow	N/A			
TRIBUTARY	DISTRIBUTARY	BRANCH	Nature:	•River Bank Overflow Due to Normal Flood:	•Salinity: N/A •Water Quality: N/A			
Dhala, Jalia Chara (Bholaganj), Chela	Х	X	Meandering, Flood flow slope 13 cm/km	Yes	•Cross-Section: N/A			

	PIYAIN (SUNAMGANJ-NETRAKONA) RIVER; BWDB Id: NE-50 Non-tidal, Seasonal River							
OFFTAKE	OUTFALL	TRAVEL PATH	DESCRIPTION	DISCHARGE	<b>BWDB STATION</b>			
Hilly Area/ River/ Haor/ Baor/ Beel: Surma River	<b>River/ Haor/</b> <b>Baor/ Beel/Sea:</b> Dhanu River	Jamalganj, Dakshin Sunamganj, Derai,	Length: 66 km Width:	•Flow Less Months: January-April •Low Flow Months (Dry Season): N/A	•Waterlevel: N/A •Discharge: N/A •Sediment Discharge: N/A			
<b>Location:</b> Jamalganj Upazila of Sunamganj District	<b>Location:</b> Khaliajuri Upazila of Netrakona District	Sulla of Sunamganj District; Khaliajuri of Netrakona District	Lowest: 87 m Highest: 306 m Average: 165 m	•High Flow Months (Monsoon Season): July- September •River Bank Overflow	•Salinity: N/A •Water Quality: N/A •Cross-Section: N/A			
TRIBUTARY	DISTRIBUTARY	BRANCH	Nature:	Due to Normal Flood: Yes				
Kaldahar-Kanyakul	Х	Х	Meandering					
			RIVER; BWDB ] dal, Seasonal River	ld: NE-51				
OFFTAKE	OUTFALL	TRAVEL PATH	DESCRIPTION	DISCHARGE	<b>BWDB STATION</b>			
Hilly Area/ River/ Haor/ Baor/ Beel:	River/ Haor/ Baor/ Beel/Sea:	G	Length: 45 km	•Flow Less Months: January-April •Low Flow Months (Dry	•Waterlevel: N/A •Discharge: N/A •Sediment Discharge:			
Surma River	Kalni River	Sunamganj Sadar, Dakshin Sunamganj, Derai Upazila of	Width:	Season): N/A •High Flow Months	N/A •Salinity: N/A			
<b>Location:</b> Sunamganj Sadar Upazila of Sunamganj District	<b>Location:</b> Derai Upazila of Sunamganj District	Sunamganj District	Lowest: 83 m Highest: 166 m Average: 120 m	(Monsoon Season): July- September •River Bank Overflow Due to Normal Flood: Yes	•Water Quality: N/A •Cross-Section: S # 1-42			
TRIBUTARY	DISTRIBUTARY	BRANCH	Nature:					
X	Х	Х	Meandering					

	PORA KHAL-KHAIYA RIVER; BWDB Id: NE-52 Non-tidal, Seasonal River								
OFFTAKE	OUTFALL	TRAVEL PATH	DESCRIPTION	DISCHARGE	<b>BWDB STATION</b>				
Hilly Area/ River/ Haor/ Baor/ Beel:	River/ Haor/ Baor/ Beel/Sea:		Length: 17 km	•Flow Less Months: January-April	•Waterlevel: N/A •Discharge: N/A				
Sari Gowain River	Kapna River	Gowainghat, Jaintiapur Upazila	Width:	•Low Flow Months (Dry Season): N/A	•Sediment Discharge: N/A				
<b>Location:</b> Gowainghat Upazila of Sylhet District	<b>Location:</b> Gowainghat Upazila of Sylhet District	of Sylhet District	Lowest: 33 m Highest: 80 m Average: 59 m	rict Highest: 80 m Average: 59 m (Mo	•High Flow Months (Monsoon Season): July- September	•Salinity: N/A •Water Quality: N/A •Cross-Section: N/A			
TRIBUTARY	DISTRIBUTARY	BRANCH		•River Bank Overflow					
Koris	Khepa	Х	Meandering	<b>Due to Normal Flood:</b> Yes					
			RIVER; BWDB Id dal, Seasonal River	l: NE-53					
OFFTAKE	OUTFALL	TRAVEL PATH	DESCRIPTION	DISCHARGE	<b>BWDB STATION</b>				
Hilly Area/ River/ Haor/ Baor/ Beel:	River/ Haor/ Baor/ Beel/Sea:		Length: 29 km	•Flow Less Months: January-April	•Waterlevel: SW 33- Gobindaganj (NTWL)				
Surma River	Ghanura-Bagala (Bukha) River	Chhatak, Dakshin Sunamganj	Width:	•Low Flow Months (Dry Season): N/A	•Discharge: SW 33- Gobindaganj (NTQ)				
<b>Location:</b> Chhatak Upazila of Sunamganj District	<b>Location:</b> Dakshin Sunamganj Upazila of Sunamganj District	Upazila of Sunamganj District	Lowest: 48 m Highest: 134 m Average: 77 m	<ul> <li>High Flow Months (Monsoon Season): July- September •River Bank Overflow </li> </ul>	•Sediment Discharge: N/A •Salinity: N/A •Water Quality: N/A				
TRIBUTARY	DISTRIBUTARY	BRANCH	Nature:	<b>Due to Normal Flood:</b> Yes	•Cross-Section: N/A				
x	Dauka	Х	Meandering, Flood flow slope 9 cm/km						

BAR GANG RIVER; BWDB Id: NE-54 Non-tidal, Seasonal River								
OFFTAKE	OUTFALL	TRAVEL PATH	DESCRIPTION	DISCHARGE	<b>BWDB STATION</b>			
Hilly Area/ River/ Haor/ Baor/ Beel:	River/ Haor/ Baor/ Beel/Sea:	Lengui.	Length: 8 km	•Flow Less Months: January-April	•Waterlevel: N/A •Discharge: N/A			
Sari Gowain River	Naya Gang (Jaintiapur) River	Jaintiapur Upazila of Sylhet District	Width: Lowest: 25 m	•Low Flow Months (Dry Season): N/A	•Sediment Discharge: N/A			
Location:	Location:	of Symet District	Highest: 158 m	•High Flow Months	•Salinity: N/A			
Jaintiapur Upazila of Sylhet District	Jaintiapur Upazila of Sylhet District		Average: 66 m	(Monsoon Season): July- September	•Water Quality: N/A •Cross-Section: N/A			
TRIBUTARY	DISTRIBUTARY	BRANCH	Nature:	•River Bank Overflow				
X	Х	Х	Straight	<b>Due to Normal Flood:</b> Yes				
		•	A) RIVER; BWDB idal, Seasonal River	Id: NE-55				
OFFTAKE	OUTFALL	TRAVEL PATH	DESCRIPTION	DISCHARGE	<b>BWDB STATION</b>			
Hilly Area/ River/ Haor/ Baor/ Beel:	River/ Haor/ Baor/ Beel/Sea:	Tahirpur,	Length: 72 km	•Flow Less Months: January-April	•Waterlevel: SW 72B- Shukhdebpur (NTWL)			
Jadukata-Rakti River	Dhanu River	Jamalganj, Dharmapasha	Width:	•Low Flow Months (Dry Season): N/A	•Discharge: N/A •Sediment Discharge:			
<b>Location:</b> Tahirpur Upazila of Sunamganj District	<b>Location:</b> Jamalganj Upazila of Sunamganj District	Upazila of Sunamganj District	Width: Lowest: 28 m Highest: 206 m Average: 83 m	<ul> <li>Season): N/A</li> <li>High Flow Months</li> <li>(Monsoon Season): July-</li> <li>September</li> <li>River Bank Overflow</li> </ul>	<ul> <li>Sectiment Discharge: N/A</li> <li>Salinity: N/A</li> <li>Water Quality: N/A</li> <li>Cross-Section: N/A</li> </ul>			
TRIBUTARY	DISTRIBUTARY	BRANCH		<b>Due to Normal Flood:</b> Yes				
Patnai Paikartala, Surma, Someswari (Dharmapasha), Bhogai Kangsho	Kaldahar-Kanyakul	Х	<b>Nature:</b> Meandering, Flood flow slope 2 cm/km					

	BATHAIL RIVER; BWDB Id: NE-56 Non-tidal, Seasonal River								
OFFTAKE	OUTFALL	TRAVEL PATH	DESCRIPTION	DISCHARGE	<b>BWDB STATION</b>				
Hilly Area/ River/ Haor/ Baor/ Beel:	River/ Haor/ Baor/ Beel/Sea:	Nandail Upazila of Mymensingh District;	Length: 43 km	•Flow Less Months: January-April •Low Flow Months (Dry	•Waterlevel: N/A •Discharge: N/A •Sediment Discharge:				
Lowland Location: Kishoreganj Sadar Upazila of Kishoreganj District	Narasunda River Location: Itna Upazila of Kishoreganj District	Kishoreganj Sadar, Tarail, Karimganj, Itna Upazila of Kishoreganj District	Width: Lowest: 27 m Highest: 70 m Average: 41 m	<ul> <li>Season): N/A</li> <li>High Flow Months (Monsoon Season): July- September</li> <li>River Bank Overflow</li> </ul>	•Sedment Discharge: N/A •Salinity: N/A •Water Quality: N/A •Cross-Section: N/A				
TRIBUTARY	DISTRIBUTARY	BRANCH	Nature:	Due to Normal Flood:					
Х	Х	X	Meandering	Yes					
			R; BWDB Id: NE Seasonal River	-57					
OFFTAKE	OUTFALL	TRAVEL PATH	DESCRIPTION	DISCHARGE	<b>BWDB STATION</b>				
Hilly Area/ River/ Haor/ Baor/ Beel:	River/ Haor/ Baor/ Beel/Sea:	Atpara, Mohanganj,	Length: 43 km	•Flow Less Months: January-April	•Waterlevel: N/A •Discharge: N/A				
Magra River	Magra River	Khaliajuri, Madan Upazila of Netrakona Districtu Itra Upazila	Width:	•Low Flow Months (Dry Season): N/A	•Sediment Discharge: N/A				
<b>Location:</b> Atpara Upazila of Netrakona District	<b>Location:</b> Itna Upazila of Kishoreganj District	District; Itna Upazila of Kishoreganj District	Lowest: 34 m Highest: 50 m Average: 42 m	•High Flow Months (Monsoon Season): July- September	•Salinity: N/A •Water Quality: N/A •Cross-Section: N/A				
TRIBUTARY	DISTRIBUTARY	BRANCH	Nature:	•River Bank Overflow					
х	Sinai	X	Meandering	<b>Due to Normal Flood:</b> Yes					

BIJNA-GUINGGAJURI RIVER; BWDB Id: NE-58 Non-tidal, Seasonal River									
OFFTAKE	OUTFALL	TRAVEL PATH	DESCRIPTION	DISCHARGE	<b>BWDB STATION</b>				
Hilly Area/ River/ Haor/ Baor/ Beel:	River/ Haor/ Baor/ Beel/Sea:	Balaganj of Sylhet; Maulvibazar Sadar of Maulvibazar;	Length: 111 km	•Flow Less Months: January-April •Low Flow Months	•Waterlevel: N/A •Discharge: N/A •Sediment				
Kushiyara River	Kushiyara River	Nabiganj, Bahubal,	Width:	(Dry Season): N/A	Discharge: N/A				
<b>Location:</b> Balaganj Upazila of Sylhet District	<b>Location:</b> Austagram Upazila of Kishoreganj District	Habiganj Sadar,Lowest: 64 m•High FlazilaBaniachong ofHighest: 178 m(MonsooInjHabiganj; AustagramAverage: 90 mJuly-Sepof KishoreganjFliphest: 178 mFliphest: 178 m	Lowest: 64 m Highest: 178 m Average: 90 m	<ul> <li>High Flow Months (Monsoon Season): July-September</li> <li>River Bank Overflow</li> </ul>	•Salinity: N/A •Water Quality: N/A •Cross-Section: N/A				
TRIBUTARY	DISTRIBUTARY	BRANCH	<b>Nature:</b> Meandering, Flood flow	YAS					
Korangi, Lungla	Х	х	slope 0.2 cm/km						
			<b>ER; BWDB Id: NE-5</b> al, Seasonal River	9					
OFFTAKE	OUTFALL	TRAVEL PATH	DESCRIPTION	DISCHARGE	<b>BWDB STATION</b>				
Hilly Area/ River/	River/ Haor/	Nabiganj,	Length: 55 km	•Flow Less Months:	•Waterlevel: N/A				
Haor/ Baor/ Beel: Kushiyara River	Baor/ Beel/Sea: Kushiyara River	Baniachong, Ajmiriganj Upazila of	Width:	January-April •Low Flow Months	•Discharge: N/A •Sediment				
<b>Location:</b> Nabiganj Upazila of Habiganj District	<b>Location:</b> Sulla Upazila of Sunamganj District	Habiganj District; Jagannathpur, Sulla Upazila of Sunamganj District	Lowest: 20 m Highest: 76 m Average: 48 m	(Dry Season): N/A •High Flow Months (Monsoon Season): July-September •River Bank Overflow	Discharge: N/A •Salinity: N/A •Water Quality: N/A •Cross-Section: RMBIB # 1-9				
TRIBUTARY	DISTRIBUTARY	BRANCH		Due to Normal Flood:					
Х	Х	Х	Meandering	Yes					

	BEKRA RIVER; BWDB Id: NE-60 Non-tidal, Seasonal River								
OFFTAKE	OUTFALL	TRAVEL PATH	DESCRIPTION	DISCHARGE	<b>BWDB STATION</b>				
Hilly Area/ River/ Haor/ Baor/ Beel: Sari Gowain River	River/ Haor/ Baor/ Beel/Sea:	Constants	Length: 18 km	•Flow Less Months: January-April •Low Flow Months (Dry	•Waterlevel: N/A •Discharge: N/A •Sediment Discharge: N/A				
Location: Gowainghat Upazila of Sylhet District	Kapna River Location: Gowainghat Upazila of Sylhet District	Gowainghat Upazila of Sylhet District	<b>Width:</b> Lowest: 19 m Highest: 44 m Average: 30 m	<ul> <li>•Low Flow Months (Dry Season): N/A</li> <li>•High Flow Months (Monsoon Season): July-September</li> <li>•River Bank Overflow Due</li> </ul>	•Salinity: N/A •Water Quality: N/A •Cross-Section: N/A				
TRIBUTARY	DISTRIBUTARY	BRANCH	Nature:	to Normal Flood: Yes					
X	Х	X	Meandering						
			RIVER; BWDB Id -tidal, Seasonal Rive						
OFFTAKE	OUTFALL	TRAVEL PATH	DESCRIPTION	DISCHARGE	<b>BWDB STATION</b>				
Hilly Area/ River/	River/ Haor/ Baor/		Length: 17 km	•Flow Less Months: January-April	•Waterlevel: N/A •Discharge: N/A				
Haor/ Baor/ Beel: Mora Surma River	Beel/Sea: Chamti River	Derai Upazila of Sunamganj	Width:	•Low Flow Months (Dry Season): N/A	•Sediment Discharge: N/A •Salinity: N/A				
<b>Location:</b> Derai Upazila of Sunamganj District	<b>Location:</b> Derai Upazila of Sunamganj District	District	Lowest: 25 m Highest: 175 m Average: 108 m	•High Flow Months (Monsoon Season): July- September	•Water Quality: N/A •Cross-Section: N/A				
TRIBUTARY	DISTRIBUTARY	BRANCH	Nature:	•River Bank Overflow Due					
Х	Х	Х	Meandering	to Normal Flood: Yes					

	BEDORI KHAL RIVER; BWDB Id: NE-62 Non-tidal, Seasonal River							
OFFTAKE	OUTFALL	TRAVEL PATH	DESCRIPTION	DISCHARGE	<b>BWDB STATION</b>			
Hilly Area/ River/ Haor/ Baor/ Beel:	River/ Haor/ Baor/ Beel/Sea:		Length: 17 km	•Flow Less Months: January-April	•Waterlevel: N/A •Discharge: N/A			
Netai River	Netai River	Dhobaura Upazila of Mymensingh District;	Width:	•Low Flow Months (Dry Season): N/A	•Sediment Discharge: N/A •Salinity: N/A			
<b>Location:</b> Dhobaura Upazila of Mymensingh District	<b>Location:</b> Dhobaura Upazila of Mymensingh District	Durgapur Upazila of Netrakona District	Lowest: 37 m Highest: 70 m Average: 57 m	<ul> <li>High Flow Months (Monsoon Season): July- September •River Bank Overflow </li> </ul>	•Water Quality: N/A •Cross-Section: N/A			
TRIBUTARY	DISTRIBUTARY	BRANCH	Nature:	<b>Due to Normal Flood:</b> No				
Х	Х	Х	Meandering					
	BHAB	NA-BASHIA-BAHIA Non-tid	A GANG RIVER al, Seasonal River	; BWDB Id: NE-63				
OFFTAKE	OUTFALL	TRAVEL PATH	DESCRIPTION	DISCHARGE	<b>BWDB STATION</b>			
Hilly Area/ River/ Haor/ Baor/ Beel:	River/ Haor/ Baor/ Beel/Sea:	Sylhet Sadar, Dakshin	Length: 56 km	•Flow Less Months: January-April	•Waterlevel: SW 6- Offtake of Surma (NTWL)			
Surma River	Naljur River	Surma, Bishwanath, Balaganj of Sylhet;	Width:	•Low Flow Months (Dry Season): N/A	•Discharge: SW 6-Offtake of Surma (NTQ)			
<b>Location:</b> Sylhet Sadar Upazila of Sylhet District	<b>Location:</b> Jagannathpur Upazila of Sunamganj District	Jagannathpur of Sunamganj	Lowest: 19 m Highest: 125 m Average: 54 m	<ul> <li>High Flow Months (Monsoon Season): July- September •River Bank Overflow Due to Normal Flood: No </li> </ul>	•Sediment Discharge: N/A •Salinity: N/A •Water Quality: N/A •Cross-Section: N/A			
TRIBUTARY	DISTRIBUTARY	BRANCH	Nature:	Due to Horman Frood. NO				
X	Х	X	Meandering					

	BHOGAI KANGSHO RIVER; BWDB Id: NE-64 Transboundary, Non-tidal, Perennial River								
OFFTAKE	OUTFALL	TRAVEL PATH	DESCRIPTION	DISCHARGE	<b>BWDB STATION</b>				
Hilly Area/ River/ Haor/ Baor/ Beel: India	<b>River/ Haor/</b> <b>Baor/ Beel/Sea:</b> Baulai (Balua) River	Nalitabari, Nakla, Upazila of Sherpur District; Haluaghat, Phulpur, Dhobaura Upazila of Mymensingh District; Purbadhala, Kalmakanda,	Length: 228 km	<ul> <li>Flow Less Months: N/A</li> <li>Low Flow Months (Dry Season): February-April; Approx. Flow: 2.56 cumec (April, SW 36-Jaria Janjail)</li> <li>High Flow Months</li> </ul>	•Waterlevel: SW 34-Noukagaon, 35-Nalitabari, 35.5-Sarchapur (Mymensingh), 36-Jaria Janjail, 36.1-Mohanganj (NTWL)				
<b>Location:</b> Nalitabari Upazila of Sherpur District	<b>Location:</b> Jamalganj Upazila of Sunamganj District	Mohanganj, Barhatta, Netrakona Sadar, Durgapur of Netrakona District; Dharmapasha, Jamalganj Upazila of Sunamganj District	Width: Lowest: 45 m Highest: 131 m Average: 95 m	<ul> <li>(Monsoon Season): July-September;</li> <li>Approx. Flow: 5239 cumec</li> <li>(September, SW 36-Jaria Janjail)</li> <li>•River Bank Overflow</li> <li>Due to Normal Flood: Yes</li> </ul>	•Discharge: SW 34-Noukagaon, 36-Jaria Janjail (NTQ) •Sediment Discharge: N/A •Salinity: N/A				
TRIBUTARY	DISTRIBUTARY	BRANCH			•Water Quality: N/A				
Malijhi, Ghagtia, Netai	X	х	<b>Nature:</b> Meandering		•Cross-Section: RMBK # 1-22				

	MAGRA RIVER; BWDB Id: NE-65 Non-tidal, Seasonal River							
OFFTAKE	OUTFALL	TRAVEL PATH	DESCRIPTION	DISCHARGE	<b>BWDB STATION</b>			
Hilly Area/ River/ Haor/ Baor/ Beel: Dhalai River	<b>River/ Haor/</b> <b>Baor/ Beel/Sea:</b> Dhanu River	Netrakona Sadar, Purbadhala,	Length: 112 km Width:	•Flow Less Months: January- April •Low Flow Months (Dry Season): N/A	•Waterlevel: SW 310- Netrakona, 311-Atpara (NTWL) •Discharge: N/A			
<b>Location:</b> Netrakona Sadar Upazila of Netrakona District	<b>Location:</b> Itna Upazila of Kishoreganj District	Atpara, Madan of Netrakona; Itna of Kishoreganj	Lowest: 47 m Highest: 142 m Average: 77 m	<ul> <li>High Flow Months (Monsoon Season): July-September</li> <li>River Bank Overflow Due to Normal Flood: Yes</li> </ul>	•Sediment Discharge: N/A •Salinity: N/A •Water Quality: N/A •Cross-Section: N/A			
TRIBUTARY	DISTRIBUTARY	BRANCH	Nature:					
Sinai	Saiduli-Baruni	Baloi	Meandering, Flood flow slope 0.4 cm/km					
			RIVER; BWDB I ary, Non-tidal, Per					
OFFTAKE	OUTFALL	TRAVEL PATH	DESCRIPTION	DISCHARGE	<b>BWDB STATION</b>			
Hilly Area/ River/ Haor/ Baor/ Beel:	River/ Haor/ Baor/ Beel/Sea:	Kulaura, Rajnagar,	Length: 88 km	•Flow Less Months: N/A •Low Flow Months (Dry Seeson): February April:	•Waterlevel: SW 202- Maulvibazar, 201-Manu Bailway Bridge (NTWL)			
India	Kushiyara River	Maulvibazar	Width:	Season): February-April; Approx. Flow: 2.91 cumec	Railway Bridge (NTWL) •Discharge: SW 201-Manu			
<b>Location:</b> Kulaura Upazila of Maulvibazar District	<b>Location:</b> Balaganj Upazila of Sylhet District	Sadar of Maulvibazar; Balaganj of Sylhet	Lowest: 69 m Highest: 178 m Average: 11 m	<ul> <li>(April, SW 201-Manu Railway Bridge)</li> <li>•High Flow Months (Monsoon Season): July-September;</li> </ul>	<ul> <li>Bischarge: Sw 201-Manu</li> <li>Railway Bridge (NTQ)</li> <li>Sediment Discharge: N/A</li> <li>Salinity: N/A</li> <li>Water Quality: N/A</li> </ul>			
TRIBUTARY	DISTRIBUTARY	BRANCH	Nature:	Approx. Flow: 1029 cumec	•Cross-Section: RMMNU			
Dhalai (Maulvibazar)	Х	Х	Meandering, Flood flow slope 18 cm/km	<ul> <li>(June, SW 201-Manu Railway Bridge)</li> <li>•River Bank Overflow Due to Normal Flood: Yes</li> </ul>	# 1-8			

NTWL: Non-tidal water level TDWL: Tidal water level NTQ: Non-tidal discharge

	Mora Surma RIVER; BWDB Id: NE-67 Non-tidal, Perennial River							
OFFTAKE	OUTFALL	TRAVEL PATH	DESCRIPTION	DISCHARGE	<b>BWDB STATION</b>			
Hilly Area/ River/	River/ Haor/		Length: 72 km	•Flow Less Months: N/A •Low Flow Months (Dry	•Waterlevel: N/A •Discharge: N/A			
Haor/ Baor/ Beel: Old Surma River	<b>Baor/ Beel/Sea:</b> Dhanu River	Derai, Sulla of Sunamganj; Khaliajuri of	Width:	Season): February-April •High Flow Months (Monsoon Season): July-	•Sediment Discharge: N/A •Salinity: N/A •Water Quality: N/A			
<b>Location:</b> Derai Upazila of Sunamganj District	<b>Location:</b> Itna Upazila of Kishoreganj District	Netrakona; Itna of Kishoreganj	Lowest: 83 m Highest: 193 m Average: 116 m	September •River Bank Overflow Due to Normal Flood: Yes	•Cross-Section: N/A			
TRIBUTARY	DISTRIBUTARY	BRANCH	Nature:					
Lauranjani	Betair	X	Meandering					
			HI RIVER; BWD 1-tidal, Seasonal Rive					
OFFTAKE	OUTFALL	TRAVEL PATH	DESCRIPTION	DISCHARGE	<b>BWDB STATION</b>			
Hilly Area/ River/ Haor/ Baor/ Beel:	River/ Haor/ Baor/ Beel/Sea:		Length: 17 km	•Flow Less Months: January-April	•Waterlevel: N/A •Discharge: N/A			
India	Malijhi River	Jhinaighati Upazila of	Width:	•Low Flow Months (Dry Season): N/A	•Sediment Discharge: N/A •Salinity: N/A			
<b>Location:</b> Jhinaighati Upazila of Sherpur District	<b>Location:</b> Jhinaighati Upazila of Sherpur District	Sherpur District	Lowest: 39 m Highest: 81 m Average: 57 m	<ul> <li>High Flow Months</li> <li>(Monsoon Season): July-September</li> <li>•River Bank Overflow</li> </ul>	•Water Quality: N/A •Cross-Section: N/A			
TRIBUTARY	DISTRIBUTARY	BRANCH	Nature:	- Due to Normal Flood: Yes				
X	X	X	Meandering					

			RIVER; BWDB Id: dal, Seasonal River	NE-69			
OFFTAKE	OUTFALL	TRAVEL PATH	DESCRIPTION	DISCHARGE	<b>BWDB STATION</b>		
Hilly Area/ River/ Haor/ Baor/ Beel: Lowland	<b>River/ Haor/</b> <b>Baor/ Beel/Sea:</b> Kamarkhali River	Dakshin Sunamganj, Derai	Length: 33 km Width:	•Flow Less Months: January-April •Low Flow Months (Dry	•Waterlevel: SW 199- Mohasingh Ferighat (NTWL)		
<b>Location:</b> Dakshin Sunamganj of Sunamganj District	<b>Location:</b> Dakshin Sunamganj of Sunamganj District	of Sunamganj District	Lowest: 82 m Highest: 169 m Average: 116 m	Lowest: 82 m Highest: 169 m Average: 116 m	Lowest: 82 m Highest: 169 m Average: 116 m	Season): N/A •High Flow Months (Monsoon Season): July- September •River Bank Overflow	•Discharge: N/A •Sediment Discharge: N/A •Salinity: N/A •Water Quality: N/A
TRIBUTARY	DISTRIBUTARY	BRANCH	Nature:	Due to Normal Flood:	•Cross-Section: N/A		
Ghanura-Bagala (Bukha)	X	Х	Meandering, Flood flow slope 0.3 cm/km	Yes			
			VER; BWDB Id: N dal, Seasonal River	E-70			
OFFTAKE	OUTFALL	TRAVEL PATH	DESCRIPTION	DISCHARGE	<b>BWDB STATION</b>		
Hilly Area/ River/ Haor/ Baor/ Beel:	River/ Haor/ Baor/ Beel/Sea:		Length: 36 km	•Flow Less Months: January-April	•Waterlevel: N/A •Discharge: N/A		
Someswari (Sreebardi-Jhenaigati) River	Bhogai Kangsho River	Jhinaighati, Sherpur Sadar, Nalitabari, Nakla	Width:	•Low Flow Months (Dry Season): N/A •High Flow Months	•Sediment Discharge: N/A •Salinity: N/A		
<b>Location:</b> Jhinaighati Upazila of Sherpur District	<b>Location:</b> Nalitabari Upazila of Sherpur District	Upazila of Sherpur District	Dazila of Sherpur DistrictLowest: 29 m Highest: 86 m Average: 52 m(	<ul> <li>(Monsoon Season): July-September</li> <li>•River Bank Overflow</li> <li>Due to Normal Flood:</li> </ul>	•Water Quality: N/A •Cross-Section: N/A		
TRIBUTARY	DISTRIBUTARY	BRANCH	Nature:	Yes			
Moharoshi	X	x	Meandering				

MIRGI RIVER; BWDB Id: NE-71 Non-tidal, Seasonal River							
OFFTAKE	OUTFALL	TRAVEL PATH	DESCRIPTION	DISCHARGE	<b>BWDB STATION</b>		
Hilly Area/ River/ Haor/ Baor/ Beel: Mirgi Beel	<b>River/ Haor/</b> <b>Baor/ Beel/Sea:</b> Old Brahmaputra River	Sreebardi, Sherpur Sadar, Nakla of Sharmur	Length: 62 km Width: Lowest: 21 m	•Flow Less Months: January-April •Low Flow Months (Dry Season): N/A	•Waterlevel: N/A •Discharge: N/A •Sediment Discharge: N/A		
<b>Location:</b> Sreebardi of Sherpur District	<b>Location:</b> Nakla of Sherpur District	Nakla of Sherpur District	Highest: 59 m Average: 39 m	•High Flow Months (Monsoon Season): July- September	•Salinity: N/A •Water Quality: N/A •Cross-Section: N/A		
TRIBUTARY	DISTRIBUTARY	BRANCH	Nature:	•River Bank Overflow Due to Normal Flood: Yes			
Karnajhora	X	X	Meandering				
	JA		TI RIVER; BWD y, Non-tidal, Perennia				
OFFTAKE	OUTFALL	TRAVEL PATH	DESCRIPTION	DISCHARGE	<b>BWDB STATION</b>		
Hilly Area/ River/ Haor/ Baor/ Beel:	River/ Haor/ Baor/ Beel/Sea:	Tahirpur, Bishwambarpur,	Length: 37 km	•Flow Less Months: N/A •Low Flow Months (Dry	•Waterlevel: SW 131.5- Laurergarh Shaktiarkhola,		
India	Surma River	Sunamganj Sadar, Jamalganj	Width:	Season): February-April; Approx. flow: 0.41 cumec (May, SW 131-	131-Shaktiarkhola, 345- Durlobhpur (NTWL) •Discharge: SW 131.5-		
<b>Location:</b> Tahirpur Upazila of Sunamganj District	<b>Location:</b> Jamalganj Upazila of Sunamganj District	Upazila of Sunamganj District	Lowest: 40 m Highest: 78 m Average: 57 m	<ul> <li>Shaktiarkhola)</li> <li>High Flow Months</li> <li>(Monsoon Season): July-</li> <li>September; Approx. flow:</li> </ul>	Laurergarh Shaktiarkhola, 131-Shaktiarkhola (NTQ) •Sediment Discharge: N/A		
TRIBUTARY	DISTRIBUTARY	BRANCH	Nature:	5260 cumec (July, SW 131-	•Salinity: N/A		
x	Patnai Paikartala, Baulai (Balua)	х	Meandering, Flood flow slope 4 cm/km	Shaktiarkhola) •River Bank Overflow Due to Normal Flood: Yes	•Water Quality: N/A •Cross-Section: N/A		

LUNGLA RIVER; BWDB Id: NE-73 Transboundary, Non-tidal, Seasonal River							
OFFTAKE	OUTFALL	TRAVEL PATH	DESCRIPTION	DISCHARGE	<b>BWDB STATION</b>		
Hilly Area/ River/ Haor/ Baor/ Beel: India	<b>River/ Haor/</b> <b>Baor/ Beel/Sea:</b> Bijna-Guinggajuri River	Sreemangal, Maulvibazar Sadar of Maulvibazar	Length: 67 km Width:	•Flow Less Months: January-April •Low Flow Months (Dry Season): N/A	•Waterlevel: SW 192- Matiganj (NTWL) •Discharge: SW 192- Matiganj (NTQ)		
<b>Location:</b> Sreemangal of Maulvibazar District	<b>Location:</b> Nabiganj of Habiganj District	District; Nabiganj of Habiganj District	Lowest: 22 m Highest: 111 m Average: 72 m	<ul> <li>High Flow Months (Monsoon Season): July- September</li> <li>River Bank Overflow</li> </ul>	•Sediment Discharge: N/A •Salinity: N/A •Water Quality: N/A		
TRIBUTARY	DISTRIBUTARY	BRANCH	Nature:	<b>Due to Normal Flood:</b> Yes	•Cross-Section: N/A		
Х	Х	Х	Meandering	105			
			E <b>R; BWDB Id: NE-</b> dal, Seasonal River	74			
OFFTAKE	OUTFALL	TRAVEL PATH	DESCRIPTION	DISCHARGE	<b>BWDB STATION</b>		
Hilly Area/ River/ Haor/ Baor/ Beel:	River/ Haor/ Baor/ Beel/Sea:		Length: 16 km	•Flow Less Months: January-April	•Waterlevel: N/A •Discharge: N/A		
Nokla-Sundrakasi River	Sari Gowain River	Kanaighat, Jaintiapur Upazila	Width:	•Low Flow Months (Dry Season): N/A •High Flow Months	•Sediment Discharge: N/A •Salinity: N/A		
<b>Location:</b> Kanaighat Upazila of Sylhet District	<b>Location:</b> Jaintiapur Upazila of Sylhet District	of Sylhet District	Lowest: 42 m Highest: 78 m Average: 58 m	<ul> <li>(Monsoon Season): July-</li> <li>September</li> <li>•River Bank Overflow</li> <li>Due to Normal Flood:</li> </ul>	•Water Quality: N/A •Cross-Section: N/A		
TRIBUTARY	DISTRIBUTARY	BRANCH	Nature:	Yes			
Х	X	X	Meandering				

LAURANJANI RIVER; BWDB Id: NE-75 Non-tidal, Seasonal River								
OFFTAKE	OUTFALL	TRAVEL PATH	DESCRIPTION	DISCHARGE	<b>BWDB STATION</b>			
Hilly Area/ River/	River/ Haor/	Dakshin	Length: 23 km	•Flow Less Months:	•Waterlevel: N/A			
Haor/ Baor/ Beel: Lowland	<b>Baor/ Beel/Sea:</b> Mora Surma River	Sunamganj, Sunamganj Sadar,	Width:	January-April •Low Flow Months (Dry Season): N/A	•Discharge: N/A •Sediment Discharge: N/A			
<b>Location:</b> Dakshin Sunamganj of Sunamganj District	<b>Location:</b> Derai of Sunamganj District	Derai of Sunamganj District	Lowest: 16 m Highest: 177 m Average: 79 m	•High Flow Months (Monsoon Season): July- September •River Bank Overflow	•Salinity: N/A •Water Quality: N/A •Cross-Section: N/A			
TRIBUTARY	DISTRIBUTARY	BRANCH	Nature:	Due to Normal Flood:				
х	х	х	Meandering	Yes				
			VER; BWDB Id: N idal, Seasonal River	NE-76				
OFFTAKE	OUTFALL	TRAVEL PATH	DESCRIPTION	DISCHARGE	<b>BWDB STATION</b>			
Hilly Area/ River/ Haor/ Baor/ Beel:	River/ Haor/ Baor/ Beel/Sea:		Length: 9 km	•Flow Less Months: January-April	•Waterlevel: SW 326.5- Lubhachara, 326-Lubhachara			
India	Surma River	Kanaighat Upazila of Sylhet	Width:	•Low Flow Months (Dry Season): N/A •High Flow Months	(NTWL) •Discharge: SW 326.5- Lubhachara, 326-Lubhachara			
<b>Location:</b> Kanaighat Upazila of Sylhet District	<b>Location:</b> Kanaighat Upazila of Sylhet District	District	Lowest: 129 m Highest: 305 m Average: 189 m	<ul> <li>(Monsoon Season): July-</li> <li>September</li> <li>•River Bank Overflow</li> <li>Due to Normal Flood:</li> </ul>	<ul> <li>NTQ)</li> <li>Sediment Discharge: N/A</li> <li>Salinity: N/A</li> <li>Water Quality: N/A</li> </ul>			
TRIBUTARY	DISTRIBUTARY	BRANCH	Nature:	Yes	•Cross-Section: N/A			
Amri Khal	Х	Х	Straight, Flood flow slope 5 cm/km					

SAIDULI-BARUNI RIVER; BWDB Id: NE-77 Non-tidal, Seasonal River								
OFFTAKE	OUTFALL	TRAVEL PATH	DESCRIPTION	DISCHARGE	<b>BWDB STATION</b>			
Hilly Area/ River/ Haor/ Baor/ Beel: Magra River	<b>River/ Haor/</b> <b>Baor/ Beel/Sea:</b> Narasunda River	Netrakona Sadar, Atpara, Kendua,	Length: 67 km Width:	•Flow Less Months: January- April •Low Flow Months (Dry	•Waterlevel: SW 344- Ghag Bazar (NTWL) •Discharge: N/A			
<b>Location:</b> Netrakona Sadar of Netrakona District	<b>Location:</b> Itna of Kishoreganj District	Madan of Netrakona; Tarail, Itna of Kishoreganj	Lowest: 38 m Highest: 132 m Average: 85 m	Season): N/A •High Flow Months (Monsoon Season): July- September •River Bank Overflow Due	•Sediment Discharge: N/A •Salinity: N/A •Water Quality: N/A •Cross-Section: N/A			
TRIBUTARY	DISTRIBUTARY	BRANCH	<b>Nature:</b> Meandering,	to Normal Flood: Yes				
Х	X	х	Flood flow slope 1 cm/km					
			I RIVER; BWDE					
OFFTAKE	OUTFALL	TRAVEL PATH	DESCRIPTION	DISCHARGE	<b>BWDB STATION</b>			
Hilly Area/ River/ Haor/ Baor/ Beel:	River/ Haor/ Baor/ Beel/Sea:		Length: 19 km	•Flow Less Months: January- April	•Waterlevel: N/A •Discharge: N/A			
Netai River	Ghagtia River	Dhobaura Upazila of	Upazila of Mymensingh DistrictWidth: Lowest: 8 m Highest: 21 m Average: 14 m	•Low Flow Months (Dry Season): N/A	•Sediment Discharge: N/A			
<b>Location:</b> Dhobaura Upazila of Mymensingh District	<b>Location:</b> Dhobaura Upazila of Mymensingh District	• •		<ul> <li>High Flow Months (Monsoon Season): July- September •River Bank Overflow Due to Normal Flood: Yes </li> </ul>	•Salinity: N/A •Water Quality: N/A •Cross-Section: N/A			
TRIBUTARY	DISTRIBUTARY	BRANCH	Nature:	to riorinai Flood. 105				
X	X	х	Meandering					

SARI GOWAIN RIVER; BWDB Id: NE-79 Transboundary, Non-tidal, Perennial River								
OFFTAKE	OUTFALL	TRAVEL PATH	DESCRIPTION	DISCHARGE	<b>BWDB STATION</b>			
Hilly Area/ River/ Haor/ Baor/ Beel: India	<b>River/ Haor/</b> <b>Baor/ Beel/Sea:</b> Surma River	Jaintiapur, Gowainghat, Sylhet Sadar,	Length: 85 km Width:	•Flow Less Months: N/A •Low Flow Months (Dry Season): February-April;	•Waterlevel: SW 251- Sharighat, 252- Gowainghat, 252.1-			
<b>Location:</b> Jaintiapur of Sylhet District	<b>Location:</b> Companiganj of Sylhet District	Companiganj of Sylhet District	Lowest: 75 m Highest: 173 m Average: 119 m	Approx. flow: 2.46 cumec (March, SW 251-Sharighat) •High Flow Months (Monsoon Season): July-	Shalutikar (NTWL) •Discharge: N/A •Sediment Discharge: SW 251-Sharighat (NTQ)			
TRIBUTARY	DISTRIBUTARY	BRANCH	Nature:	September; Approx. flow:	•Salinity: N/A			
Lain, Naya Gang (Jaintiapur), Jaflong- Dauki, Kapna )	Bar Gang, Pora Khal-Khaiya, Bekra	Х	Meandering, Flood flow slope 3 cm/km	<ul> <li>1730 cumec (July, SW 251- Sharighat)</li> <li>•River Bank Overflow Due to Normal Flood: Yes</li> </ul>	•Water Quality: N/A •Cross-Section: N/A			
			ER; BWDB Id: idal, Seasonal River					
OFFTAKE	OUTFALL	TRAVEL PATH	DESCRIPTION	DISCHARGE	<b>BWDB STATION</b>			
Hilly Area/ River/	River/ Haor/	Madan,	Length: 29 km	•Flow Less Months: January-	•Waterlevel: N/A			
Haor/ Baor/ Beel: Baloi River	Baor/ Beel/Sea: Magra River	Khaliajuri of Netrakona	Width:	<ul> <li>April</li> <li>Low Flow Months (Dry Season): N/A</li> </ul>	•Discharge: N/A •Sediment Discharge: N/A			
<b>Location:</b> Madan of Netrakona District	<b>Location:</b> Itna of Kishoreganj District	District; Itna of Kishoreganj District	Lowest: 30 m Highest: 134 m Average: 88 m	•High Flow Months (Monsoon Season): July- September •River Bank Overflow Due	•Salinity: N/A •Water Quality: N/A •Cross-Section: N/A			
TRIBUTARY	DISTRIBUTARY	BRANCH	Nature:	to Normal Flood: Yes				
X	X	Х	Meandering					

SINGUA RIVER; BWDB Id: NE-81 Non-tidal, Seasonal River								
OFFTAKE	OUTFALL	TRAVEL PATH	DESCRIPTION	DISCHARGE	<b>BWDB STATION</b>			
Hilly Area/ River/	River/ Haor/	Pakundia.	Length: 53 km	•Flow Less Months:	•Waterlevel: N/A			
Haor/ Baor/ Beel: Lowland	<b>Baor/ Beel/Sea:</b> Ghora Utra River	Kishoreganj Sadar, Katiadi,	Width:	January-April •Low Flow Months (Dry	•Discharge: N/A •Sediment Discharge: N/A			
<b>Location:</b> Pakundia of Kishoreganj District	<b>Location:</b> Nikli of Kishoreganj District	Karimganj, Nikli of Kishoreganj District	Lowest: 76 m Highest: 127 m Average: 99 m	Season): N/A •High Flow Months (Monsoon Season): July- September •River Bank Overflow	•Salinity: N/A •Water Quality: N/A •Cross-Section: N/A			
TRIBUTARY	DISTRIBUTARY	BRANCH	Nature:	Due to Normal Flood:				
Х	х	х	Meandering	Yes				
			VER; BWDB Id: y, Non-tidal, Seasona					
OFFTAKE	OUTFALL	TRAVEL PATH	DESCRIPTION	DISCHARGE	<b>BWDB STATION</b>			
Hilly Area/ River/ Haor/ Baor/ Beel:	River/ Haor/ Baor/ Beel/Sea:		Length: 82 km	•Flow Less Months: January-April	•Waterlevel: SW 280- Sutang Railway Bridge			
India	Meghna (Upper) River	Chunarughat, Habiganj Sadar,	Width:	•Low Flow Months (Dry Season): N/A •High Flow Months	(NTWL) •Discharge: SW 280-Sutang Railway Bridge (NTQ)			
<b>Location:</b> Chunarughat Upazila of Habiganj District	<b>Location:</b> Lakhai Upazila of Habiganj District	Lakhai Upazila of Habiganj District	Lowest: 21 m Highest: 62 m Average: 36 m	<ul> <li>High Flow Months</li> <li>(Monsoon Season): July-</li> <li>September</li> <li>River Bank Overflow</li> <li>Due to Normal Flood:</li> </ul>	•Sediment Discharge: N/A •Salinity: N/A •Water Quality: N/A •Cross-Section: N/A			
TRIBUTARY	DISTRIBUTARY	BRANCH	<b>Nature:</b> Meandering, Flood	Yes				
X	X	Х	flow slope 1 cm/km					

SURMA RIVER; BWDB Id: NE-83 Transboundary, Non-tidal, Perennial River							
OFFTAKE	OUTFALL	TRAVEL PATH	DESCRIPTION	DISCHARGE	<b>BWDB STATION</b>		
Hilly Area/ River/ Haor/ Baor/ Beel: Borak (India)	<b>River/ Haor/</b> <b>Baor/ Beel/Sea:</b> Baulai (Balua)	Zakiganj, Kanaighat, Beani Bazar, Golapganj, Sylhet Sadar, Dakshin Surma,	Length: 249 km	•Flow Less Months: N/A •Low Flow Months (Dry Season): February-	•Waterlevel: SW 266-Kanairghat, 173A-Shada Khal, 267-Sylhet, 268-Chhatak,		
River	River	Bishwanath, Companiganj Upazila of Sylhet District;	Width:	April; Approx. flow: 2.24 cumec (March, SW 266-	269-Sunamganj (NTWL) •Discharge:		
<b>Location:</b> Zakiganj Upazila of Sylhet District	<b>Location:</b> Dharmapasha Upazila of Sunamganj District	Sunamganj Sadar, Jamalganj, Dharmapasha Upazila of Sunamganj District Lowest. 05 III Highest: 169 m Average: 111 m September; Approx. flow: 2810	Lowest: 65 m Highest: 169 m	SW 266-Kanairghat, 267-Sylhet (NTQ) •Sediment Discharge: N/A •Salinity: N/A			
TRIBUTARY	DISTRIBUTARY	BRANCH		cumec (July, SW 266- Kanairghat)	•Water Quality: N/A		
Lubha, Pabijuri- Kusi Gang-Kusiya, Sari Gowain, Noya Gong (Khasiamara), Khasimara, Jalukhali (Chalti), Piyain (Sylhet- Sunamganj), Jadukata-Rakti	Bhabna-Bashia- Bahia Gang, Botor Khal, Piyain (Sunamganj- Netrakona), Old Surma	X	<b>Nature:</b> Meandering, Flood flow slope 3 cm/km	<ul> <li>•River Bank Overflow</li> <li>Due to Normal Flood:</li> <li>Yes</li> </ul>	•Cross-Section: RMS # 1-42		

SONAI-BORDAL RIVER; BWDB Id: NE-84 Transboundary, Non-tidal, Seasonal River							
OFFTAKE	OUTFALL	TRAVEL PATH	DESCRIPTION	DISCHARGE	<b>BWDB STATION</b>		
Hilly Area/ River/ Haor/ Baor/ Beel: Kushiyara River	<b>River/ Haor/</b> <b>Baor/ Beel/Sea:</b> Juri River	Beani Bazar, Golapganj, Fenchuganj of	Length: 46 km Width:	•Flow Less Months: January- April •Low Flow Months (Dry Season): N/A	•Waterlevel: SW 265- Jaldhup (NTWL) •Discharge: SW 265- Jaldhup (NTQ)		
<b>Location:</b> Beani Bazar of Sylhet District	<b>Location:</b> Barlekha of Maulvibazar District	Sylhet District; Barlekha of Maulvibazar District	Lowest: 52 m Highest: 101 m Average: 81 m	<ul> <li>High Flow Months</li> <li>(Monsoon Season): July-</li> <li>September</li> <li>River Bank Overflow Due</li> </ul>	•Sediment Discharge: N/A •Salinity: N/A •Water Quality: N/A		
TRIBUTARY	DISTRIBUTARY	BRANCH	Nature:	to Normal Flood: Yes	•Cross-Section: N/A		
Х	Х	Х	Meandering, Flood flow slope 2 cm/km				
			RI RIVER; BWDB ary, Non-tidal, Pereni				
OFFTAKE	OUTFALL	TRAVEL PATH	DESCRIPTION	DISCHARGE	<b>BWDB STATION</b>		
Hilly Area/ River/ Haor/	River/ Haor/ Baor/ Beel/Sea:	Durgapur,	Length: 50 km	•Flow Less Months: N/A •Low Flow Months (Dry	•Waterlevel: SW 262- Bijoypur, 263-Durgapur		
<b>Baor/ Beel:</b> India	Bhogai Kangsho River	Kalmakanda, Netrakona Sadar,	Width:	Season): February-April; Approx. flow: 4.95 cumec	(NTWL) •Discharge: SW 263-		
<b>Location:</b> Durgapur Upazila of Netrakona District	<b>Location:</b> Purbadhala Upazila of Netrakona District	Purbadhala Upazila of Netrakona District	Lowest: 37 m Highest: 346 m Average: 114 m	<ul> <li>(March, SW 263-Durgapur)</li> <li>•High Flow Months</li> <li>(Monsoon Season): July-</li> <li>September; Approx. flow:</li> <li>5240 cumec (July, SW 263-</li> </ul>	Durgapur (NTQ) •Sediment Discharge: N/A •Salinity: N/A •Water Quality: N/A		
TRIBUTARY	DISTRIBUTARY	BRANCH	Nature:	Durgapur)	•Cross-Section: RMSUM		
X	x	x	Meandering, Flood flow slope 0.76 cm/km	•River Bank Overflow Due to Normal Flood: Yes	# 1-16		

SOMESWARI (DHARMAPASHA) RIVER; BWDB Id: NE-86 Non-tidal, Seasonal River							
OFFTAKE	OUTFALL	TRAVEL PATH	DESCRIPTION	DISCHARGE	<b>BWDB STATION</b>		
Hilly Area/ River/	River/ Haor/ Baor/	Dharmapasha,	Length: 67 km	•Flow Less Months:	•Waterlevel: SW 263.2-		
Haor/ Baor/ Beel: India	<b>Beel/Sea:</b> Baulai (Balua) River	Jamalganj of Sunamganj	Width:	January-April •Low Flow Months (Dry Season): N/A	Maddhanagar (NTWL) •Discharge: N/A •Sediment Discharge: N/A		
<b>Location:</b> Dharmapasha of Sunamganj District	<b>Location:</b> Jamalganj of Sunamganj District	District; Kalmakanda of Nucleus District; Lowest: 86 m Highest: 118 m Average: 103 m (Monsoon Season): July-	Lowest: 86 mHigh Flow MonthsHigh Flow Months(Monsoon Season): July-September	•Sedinity: N/A •Salinity: N/A •Water Quality: N/A •Cross-Section: N/A			
TRIBUTARY	DISTRIBUTARY	BRANCH	Nature:	Due to Normal Flood:			
X	Х	Х	Meandering	Yes			
	SOMESWAR	•	HENAIGATI) R lal, Seasonal River	IVER; BWDB Id: NE-	87		
OFFTAKE	OUTFALL	TRAVEL PATH	DESCRIPTION	DISCHARGE	<b>BWDB STATION</b>		
Hilly Area/ River/ Haor/ Baor/ Beel:	River/ Haor/ Baor/ Beel/Sea:		Length: 23 km	•Low Flow Months (Dry Season): N/A •High Flow Months (Monsoon Season): July-	•Waterlevel: N/A •Discharge: N/A		
India	Malijhi River	Sreebardi, Jhenaigati Upazila	Width:		•Sediment Discharge: N/A •Salinity: N/A •Water Quality: N/A •Cross-Section: N/A		
<b>Location:</b> Sreebardi Upazila of Sherpur District	<b>Location:</b> Jhenaigati Upazila of Sherpur District	of Sherpur District	Lowest: 16 m Highest: 64 m Average: 45 m				
TRIBUTARY	DISTRIBUTARY	BRANCH	Nature:	Due to Normal Flood:			
X	X	X	Meandering	Yes			

# 2.4 Rivers of Eastern Hills Region

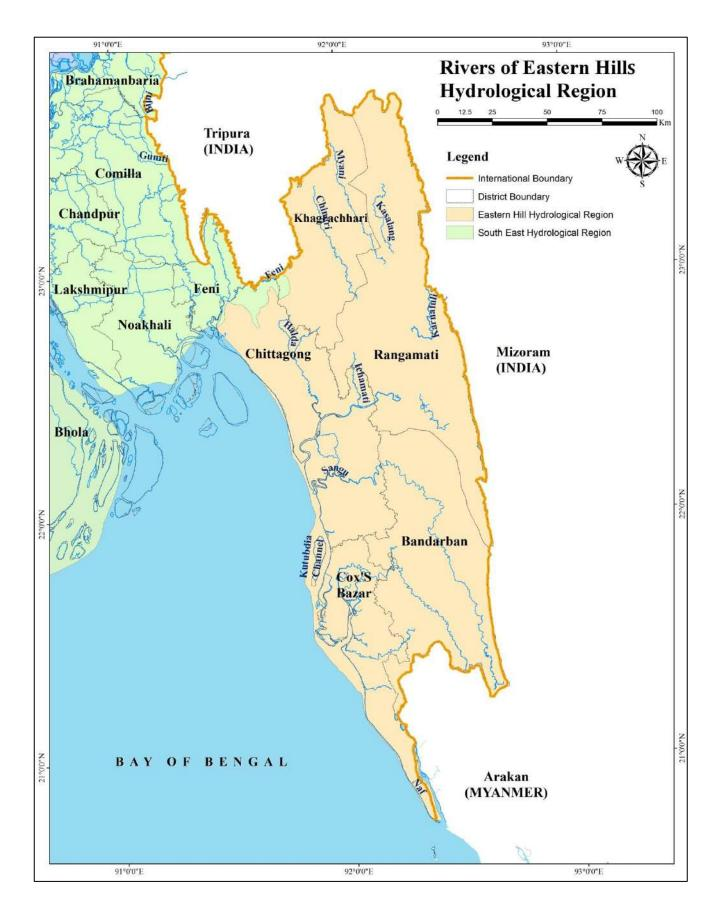


Figure 2.4 Rivers of Eastern Hills Region

BWDB Id	River	Page Number
EH-1.	Ichamati (Rangamati)	170
EH-2.	Eidgoan	170
EH-3.	Karnafuli	171
EH-4.	Kasalang	172
EH-5.	Chingri (Chengi)	173
EH-6.	Dolu Khal-Tankabati Khal	173
EH-7.	Naf*	174
EH-8.	Bura Matamuhuri	174
EH-9.	Bakkhali	175
EH-10.	Bharuakhali Khal	175
EH-11.	Bholakhal	176
EH-12.	Maini	176
EH-13.	Matamuhuri*	177
EH-14.	Rangkhaing	178
EH-15.	Sangu*	179
EH-16.	Halda	180

# **Index of Rivers of Eastern Hills Region**

\*Transboundary River

ICHAMATI RIVER; BWDB Id: EH-1 Non-tidal, Seasonal River							
OFFTAKE	OUTFALL	TRAVEL PATH	DESCRIPTION	DISCHARGE	<b>BWDB STATION</b>		
Hilly Area/ River/ Haor/ Baor/ Beel:	River/ Haor/ Baor/ Beel/Sea:	Kawkhali (Betbunia)	Length: 37 km	•Flow Less Months: January-April	•Waterlevel: SW 124- Thandachari (NTWL), 125-		
Hilly Region	Karnafuli River	Upazila of	Width:	•Low Flow Months (Dry Season): N/A	Outfall of Karnafuli (TDWL)		
<b>Location:</b> Kawkhali (Betbunia) Upazila of Rangamati District	<b>Location:</b> Rangunia Upazila of Chittagong District	Rangamati District; Rangunia Upazila of Chittagong District	Lowest: 15 m Highest: 63 m Average: 32 m	•High Flow Months (Monsoon Season): July- September •River Bank Overflow	•Discharge: SW 124- Thandachari (NTQ) •Sediment Discharge: N/A •Salinity: N/A		
TRIBUTARY	DISTRIBUTARY	BRANCH	Nature:	Due to Normal Flood:	•Water Quality: N/A		
X	Х	Х	Meandering	No	•Cross-Section: N/A		
			<b>/ER; BWDB Id:</b> Seasonal River	EH-2			
OFFTAKE	OUTFALL	TRAVEL PATH	DESCRIPTION	DISCHARGE	<b>BWDB STATION</b>		
Hilly Area/ River/	River/ Haor/ Baor/ Beel/Sea:	Naikhongchhari, Lama Upazila of	Length: 41 km	•Flow Less Months: January-April	•Waterlevel: N/A •Discharge: N/A		
Haor/ Baor/ Beel: Hilly Region	Maheshkhali Channel	Bandarban District; Chakaria, Ramu,	Width:	•Low Flow Months (Dry Season): N/A	•Sediment Discharge: N/A •Salinity: N/A		
<b>Location:</b> Lama Upazila of Bandarban District	<b>Location:</b> Maheshkhali Upazila of Cox's Bazar District	Cox's Bazar Sadar and Maheshkhali Upazila of Cox's Bazar District	Lowest: 54 m Highest: 168 m Average: 110 m	<ul> <li>High Flow Months</li> <li>(Monsoon Season): July-September</li> <li>•River Bank Overflow</li> </ul>	•Water Quality: N/A •Cross-Section: N/A		
TRIBUTARY	DISTRIBUTARY	BRANCH	Nature:	<b>Due to Normal Flood:</b> No			
X	Х	Х	Meandering				

KARNAFULI RIVER; BWDB Id: EH-3 Tidal, Perennial River							
OFFTAKE	OUTFALL	TRAVEL PATH	DESCRIPTION	DISCHARGE	<b>BWDB STATION</b>		
Hilly Area/ River/ Haor/ Baor/ Beel: Tuilianpui or Sazal Lui River	<b>River/ Haor/</b> <b>Baor/ Beel/Sea:</b> The Bay of Bengal	Barkal, Juraichhari, Rangamati Sadar, Kaptai Upazila of	Length: 161 km	<ul> <li>Flow Less Months: N/A</li> <li>Low Flow Months (Dry Season): February-April</li> <li>High Flow Months</li> </ul>	•Waterlevel: SW 152A-Chandraghana, 152-Kodala, 152.2-Kalurghat, 153-Chittagong, 154-Patenga (TDWL)		
<b>Location:</b> Barkal Upazila of Rangamati District	<b>Location:</b> Anwara Upazila of Chittagong District	Rangamati District; Anwara, Rangunia, Boalkhali, Patiya, Anwara Upazila and Chandgaon, Bakalia Thana and Patenga of Chittagong District	<b>Width:</b> Lowest: 161 m Highest: 960 m Average: 453 m	<ul> <li>(Monsoon Season): July-September</li> <li>•River Bank Overflow Due to Normal Flood: Yes</li> <li>•Highest Tidal range 4 m</li> </ul>	<ul> <li>154-Patenga (TDWL)</li> <li>Discharge: N/A</li> <li>Sediment Discharge: N/A</li> <li>Salinity: N/A</li> </ul>		
TRIBUTARY	DISTRIBUTARY	BRANCH			•Water Quality: N/A		
Ichamati, Halda, Tuilianpui or Sazal Lui, Thega or Kawpui, Shuvalong-maram Chhara, Bhandarjuri Khal, Sylok Khal, Hirar Chhara	X	Х	<b>Nature:</b> Meandering, Flood flow slope 4cm/km		•Cross-Section: KF # 1-8		

KASALANG RIVER; BWDB Id: EH-4 Non-tidal, Seasonal River							
OFFTAKE	OUTFALL	TRAVEL PATH	DESCRIPTION	DISCHARGE	<b>BWDB STATION</b>		
Hilly Area/ River/ Haor/ Baor/ Beel:	River/ Haor/ Baor/ Beel/Sea:			Length: 125 km	•Flow Less Months: January-April •Low Flow Months (Dry	•Waterlevel: N/A •Discharge: N/A	
Hilly Region	Hilly Region Kaptai Lake	Bagaichhari.		Season): N/A	•Sediment Discharge: N/A		
<b>Location:</b> Bagaichhari Upazila of Rangamati District	<b>Location:</b> Langadu Upazila of Rangamati District	Bagaichhari, Langadu Upazila of Rangamati District	Width: Lowest: 40 m Highest: 115 m Average: 80 m	<ul> <li>•High Flow Months (Monsoon Season): July- September</li> <li>•River Bank Overflow Due to Normal Flood: No</li> </ul>	•Salinity: N/A •Water Quality: N/A •Cross-Section: N/A		
TRIBUTARY	DISTRIBUTARY	BRANCH					
Gangaram Chhara, Shishok Chhara, Maini	Х	х	<b>Nature:</b> Meandering				

CHINGRI (CHENGI) RIVER; BWDB Id: EH-5 Non-tidal, Seasonal River							
OFFTAKE	OUTFALL	TRAVEL PATH	DESCRIPTION	DISCHARGE	<b>BWDB STATION</b>		
Hilly Area/ River/ Haor/ Baor/ Beel:	River/ Haor/ Baor/ Beel/Sea:	Panchhari, Mahalchhari Khagrachhari Sadar	Length: 96 km	•Flow Less Months: January- April •Low Flow Months (Dry	•Waterlevel: N/A •Discharge: N/A •Sediment Discharge:		
Hilly Region Location: Panchhari Upazila Of Khagrachhari District	Kaptai Lake Location: Naniyachar Upazila of Rangamati District	Upazila Of Khagrachhari District; Naniyachar Upazila of Rangamati District	Width: Lowest: 40 m Highest: 106 m Average: 77 m	Lowest: 40 m Highest: 106 m Average: 77 m	Lowest: 40 m Highest: 106 m Average: 77 m	Season): N/A •High Flow Months (Monsoon Season): July- September •River Bank Overflow Due	N/A •Salinity: N/A •Water Quality: N/A •Cross-Section: N/A
TRIBUTARY	DISTRIBUTARY	BRANCH	Nature: Meandering	to Normal Flood: No			
X	X	X					
	DOLU		TI KHAL RIVE	CR; BWDB Id: EH-6			
OFFTAKE	OUTFALL	TRAVEL PATH	DESCRIPTION	DISCHARGE	<b>BWDB STATION</b>		
Hilly Area/ River/	River/ Haor/	Lama, Bandarban	Length: 53 km	•Flow Less Months: January-	•Waterlevel: N/A •Discharge: N/A •Sediment Discharge:		
Haor/ Baor/ Beel: Hilly Region	Baor/ Beel/Sea: Shangu River	Sadar Upazila of Bandarban District;	Width:	•Low Flow Months (Dry Season): N/A•Sediment Dis N/A•High Flow Months (Monsoon Season): July-•Salinity: N/A •Water Quality			
<b>Location:</b> Bandarban Sadar Upazila of Bandarban District	<b>Location:</b> Chandanaish Upazila of Chittagong District	Lohagara, Satkania, Chandanaish Upazila of Chittagong District	Lowest: 18 m Highest: 74 m Average: 46 m		•Salinity: N/A •Water Quality: N/A •Cross-Section: N/A		
TRIBUTARY	DISTRIBUTARY	BRANCH	Nature: Meandering	to Normal Flood: No			

NAF RIVER; BWDB Id: EH-7 Transboundary, Tidal, Perennial River								
OFFTAKE	OUTFALL	TRAVEL PATH	DESCRIPTION	DISCHARGE	<b>BWDB STATION</b>			
Hilly Area/ River/	River/ Haor/ Baor/		Length: 63 km	•Flow Less Months: N/A	•Waterlevel: SW			
Haor/ Baor/ Beel: Myanmar	<b>Beel/Sea:</b> The Bay of Bengal	Teknaf, Ukhia Upazila of Cox's	Width:	•Low Flow Months (Dry Season): February-April	316-Teknaf (TDWL) •Discharge: SW 316-			
<b>Location:</b> Ukhia Upazila of Cox's Bazar District	<b>Location:</b> Teknaf Upazila of Cox's Bazar District	Bazar District	Lowest: 103 m Highest: 3300 m Average: 1368 m	•High Flow Months (Monsoon Season): July- September •River Bank Overflow	Teknaf (TDQ) •Sediment Discharge: N/A •Salinity: N/A			
TRIBUTARY	DISTRIBUTARY	BRANCH Nature: Du		<b>Due to Normal Flood:</b> Yes	•Water Quality: N/A •Cross-Section: N/A			
X	X	x Meandering •H		•Highest Tidal range 3.25 m				
	BURA MATAMUHURI RIVER; BWDB Id: EH-8 Non-tidal, Perennial River							
OFFTAKE	OUTFALL	TRAVEL PATH	DESCRIPTION	DISCHARGE	<b>BWDB STATION</b>			
Hilly Area/ River/	River/ Haor/ Baor/		Length: 18 km	•Flow Less Months: N/A	•Waterlevel: N/A •Discharge: N/A			
Haor/ Baor/ Beel: Matamuhuri River	Beel/Sea: Maheshkhali Channel	Chakaria Opazita	<b>Width:</b> Lowest: 27 m	Season): February-April•Se•High Flow MonthsDis7 m(Monsoon Season): July- September•Sa	•Sediment Discharge: N/A			
<b>Location:</b> Chakaria Upazila of Cox's Bazar District	<b>Location:</b> Maheshkhali Upazila of Cox's Bazar District	of Cox's Bazar District	Highest: 27 m Highest: 290 m Average: 87 m		•Salinity: N/A •Water Quality: N/A •Cross-Section: N/A			
TRIBUTARY	DISTRIBUTARY	BRANCH	<b>Nature:</b> Meandering, Flood					
Х	Х	Х	flow slope 25 cm/km					

BAKKHALI RIVER; BWDB Id: EH-9 Tidal, Seasonal River							
OFFTAKE	OUTFALL	TRAVEL PATH	DESCRIPTION	DISCHARGE	<b>BWDB STATION</b>		
Hilly Area/ River/ Haor/ Baor/ Beel: Hilly Region	River/ Haor/ Baor/ Beel/Sea: Maheshkhali Channel	Naikhongchhari Upazila of Bandarban District;	Length: 69 km Width:	•Flow Less Months: January-April •Low Flow Months (Dry	•Waterlevel: SW 40- Ramu (NTWL), SW 41- Cox's Bazar (TDWL)		
<b>Location:</b> Naikhongchhari Upazila of Bandarban District	<b>Location:</b> Cox's Bazar Sadar Upazila of Cox's Bazar District	Ramu, Cox's Bazar Sadar Upazila of Cox's Bazar District	Lowest: 17 m Highest: 132 m Average: 95 m	Season): N/A •High Flow Months (Monsoon Season): July- September •River Bank Overflow	•Discharge: SW 40-Ramu (NTQ), SW 41-Cox's Bazar (TDQ) •Sediment Discharge: N/A		
TRIBUTARY	DISTRIBUTARY	BRANCH	Nature:	Due to Normal Flood:	•Salinity: N/A		
Dochhari Chhara	x	Х	Meandering, Flood flow slope 13 cm/km	110	•Water Quality: N/A •Cross-Section: BK # 1-3		
	BH		HAL RIVER; BWD I, Seasonal River	<b>DB Id: EH-10</b>			
OFFTAKE	OUTFALL	TRAVEL PATH	DESCRIPTION	DISCHARGE	<b>BWDB STATION</b>		
Hilly Area/ River/	River/ Haor/ Baor/		Length: 19 km	•Flow Less Months:	•Waterlevel: N/A		
Haor/ Baor/ Beel: Hilly Region	Beel/Sea: Maheshkhali Channel	Maheshkhali,		January-April •Low Flow Months (Dry Season): N/A •High Flow Months (Monsoon Season): July- September •River Bank Overflow Due to Normal Flood:	•Discharge: N/A •Sediment Discharge: N/A		
<b>Location:</b> Ramu Upazila of Cox's Bazar District	<b>Location:</b> Maheshkhali Upazila of Cox's Bazar District	Ramu, Cox's Bazar Sadar Upazila of Cox's Bazar District	Width: Lowest: 125 m Highest: 407 m Average: 191 m		•Salinity: N/A •Water Quality: N/A •Cross-Section: N/A		
TRIBUTARY	DISTRIBUTARY	BRANCH	Nature:	No			
X	X	X	Meandering				

BHOLAKHAL RIVER; BWDB Id: EH-11 Tidal, Seasonal River							
OFFTAKE	OUTFALL	TRAVEL PATH	DESCRIPTION	DISCHARGE	<b>BWDB STATION</b>		
Hilly Area/ River/ Haor/ Baor/ Beel: Matamuhuri River	River/ Haor/ Baor/ Beel/Sea: Kutubdia Channel	Chakaria, Pekua Upazila of Cox's	Length: 20 km Width:	•Flow Less Months: January-April •Low Flow Months (Dry Season): N/A	•Waterlevel: N/A •Discharge: N/A •Sediment Discharge: N/A		
<b>Location:</b> Chakaria Upazila of Cox's Bazar District	<b>Location:</b> Pekua Upazila of Cox's Bazar District	Bazar District Highest: 240 m Average: 90 m		•High Flow Months (Monsoon Season): July- September	•Salinity: N/A •Water Quality: N/A •Cross-Section: N/A		
TRIBUTARY	DISTRIBUTARY	BRANCH	Nature:	•River Bank Overflow Due to Normal Flood:			
Х	х	Х	Meandering	No			
MAINI RIVER; BWDB Id: EH-12 Non-tidal, Seasonal River							
OFFTAKE	OUTFALL	TRAVEL PATH	DESCRIPTION	DISCHARGE	<b>BWDB STATION</b>		
Hilly Area/ River/ Haor/ Baor/ Beel: Hilly Region	<b>River/ Haor/ Baor/</b> <b>Beel/Sea:</b> Kasalong River	Dighinala Upazila of Khagrachhari	Length: 109 km	•Flow Less Months: January-April •Low Flow Months (Dry	•Waterlevel: N/A •Discharge: N/A •Sediment Discharge:		
<b>Location:</b> Dighinala Upazila of Khagrachhari District	Location: Bagaichhari Upazila of Rangamati District	District; Bagaichhari, Langadu Upazila of Rangamati District	Width: Lowest: 45 m Highest: 72 m Average: 62 m	Season): N/A •High Flow Months (Monsoon Season): July- September •River Bank Overflow	N/A •Salinity: N/A •Water Quality: N/A •Cross-Section: N/A		
TRIBUTARY	DISTRIBUTARY	BRANCH		<b>Due to Normal Flood:</b> No			
Chaudharalma Chhara, Choto Merung Chhara	X	х	Nature: Meandering				

	MATAMUHURI RIVER; BWDB Id: EH-13 Transboundary, Tidal, Perennial River								
OFFTAKE	OUTFALL	TRAVEL PATH	DESCRIPTION	DISCHARGE	<b>BWDB STATION</b>				
Hilly Area/ River/ Haor/ Baor/ Beel: Bangladesh and Myanmar Bordar	<b>River/ Haor/</b> <b>Baor/ Beel/Sea:</b> Maheshkhali Channel	Ali Kadam, Lama Upazila of	Length: 146 km	•Flow Less Months: N/A • Low Flow Months (Dry Season): February-April; Approx. Flow: 3 cumec	<ul> <li>•Waterlevel: SW 204- Chiringa (TDWL),</li> <li>SW 203-Lama (NTWL)</li> <li>•Discharge: SW 203-Lama</li> </ul>				
Myanmar Border	Location:	Bandarban District; Pekua, Maheshkhali, Chakaria Upazila of Cox's Bazar District	Width: Lowest: 86 m Highest: 238 m Average: 154 m	(SW 203-Lama) •High Flow Months (Monsoon Season): July- September;	(NTQ) •Sediment Discharge: N/A •Salinity: N/A				
Ali Kadam Upazila of Bandarban District	Pekua Upazila of Cox's Bazar District			<ul> <li>Approx. flow: 4980 cumec (SW 203-Lama)</li> <li>•River Bank Overflow</li> </ul>	•Water Quality: N/A •Cross-Section: RMMAT #				
TRIBUTARY	DISTRIBUTARY	BRANCH		<b>Due to Normal Flood:</b> Yes	1-17				
Lama Chhara, Popa or Bopa Chhara, Bamu Khal, Eyanchi Khal	Bura Matamuhuri, Bholakhal	х	<b>Nature:</b> Meandering, Flood flow slope 10 cm/km	•Highest Tidal range 1 m					

	RANGKHAING RIVER; BWDB Id: EH-14 Non-tidal, Perennial River							
OFFTAKE	OUTFALL	TRAVEL PATH	DESCRIPTION	DISCHARGE	<b>BWDB STATION</b>			
Hilly Area/ River/ Haor/ Baor/ Beel:	River/ Haor/ Baor/ Beel/Sea:	Belaichhari	Length: 135 km	•Flow Less Months: January- April •Low Flow Months (Dry	•Waterlevel: N/A •Discharge: N/A			
Hilly Region Location: Belaichhari Upazila of Rangamati District	Kaptai Lake Location: Rangamati Sadar Upazila of Rangamati District	Belaichhari, Kaptai, Rangamati Sadar Upazila of Rangamati District	Width: Lowest: 23 m Highest: 85 m Average: 43 m	<ul> <li>•Low Flow Months (Dry Season): N/A</li> <li>•High Flow Months (Monsoon Season): July-September</li> <li>•River Bank Overflow Due to Normal Flood: No</li> </ul>	•Sediment Discharge: N/A •Salinity: N/A •Water Quality: N/A			
TRIBUTARY	DISTRIBUTARY	BRANCH		_	•Cross-Section: N/A			
Gaba Chhara	Х	Х	Nature: Meandering					

	SANGU RIVER; BWDB Id: EH-15 Transboundary, Tidal, Perennial River						
OFFTAKE	OUTFALL	TRAVEL PATH	DESCRIPTION	DISCHARGE	<b>BWDB STATION</b>		
Hilly Area/ River/ Haor/ Baor/ Beel: Bangladesh and Myanmar Border	<b>River/ Haor/ Baor/</b> <b>Beel/Sea:</b> The Bay of Bengal	Thanchi, Ruma, Rowangchhari, Bandarban Sadar	Length: 294 km	•Flow Less Months: N/A • Low Flow Months (Dry Season): February-April; Approx. Flow: 0.07 cumec (May, SW 247-Bandarban)	•Waterlevel: SW 245-Ruma, 247-Bandarban (NTWL), 248-Dohajari, 250-Banigram (TDWL)		
		Upazila of		•High Flow Months	•Discharge: SW-247- Bandarban (NTQ)		
<b>Location:</b> Thanchi Upazila of Bandarban District	<b>Location:</b> Banshkhali Upazila of Chittagong District	Upazila of Bandarban District; Anwara, Banshkhali, Chandanaish, Satkania Upazila of Chittagong District	<b>Width:</b> Lowest: 76 m Highest: 180 m Average: 119 m	<ul> <li>High Flow Months (Monsoon Season): July- September; Approx. flow: 2940 cumec (June, SW 247-Bandarban)</li> <li>•River Bank Overflow Due to Normal Flood: Yes</li> </ul>	•Sediment Discharge: SW-247-Bandarban •Salinity: N/A •Water Quality: N/A •Cross-Section: N/A		
TRIBUTARY	DISTRIBUTARY	BRANCH		•Highest Tidal range 4.93 m			
Dolu Khal- Tankabati Khal, Sowark Chhara	X	X	Nature: Meandering; Flood flow slope 21 cm/km				

	HALDA RIVER; BWDB Id: EH-16 Tidal, Perennial River							
OFFTAKE	OUTFALL	TRAVEL PATH	DESCRIPTION	DISCHARGE	<b>BWDB STATION</b>			
Hilly Area/ River/ Haor/ Baor/ Beel: Hilly Region	<b>River/ Haor/ Baor/</b> Beel/Sea: Karnafuli River	Ramgarh, Manikchhari Upazila of	Length: 106 km	<ul> <li>Flow Less Months: N/A</li> <li>Low Flow Months (Dry Season): February-April</li> </ul>	•Waterlevel: SW 117- Narayanhat, 119.1-Panchpukuria (NTWL), 120-Telpari,			
<b>Location:</b> Ramgarh Upazila of Khagrachhari District	<b>Location:</b> Boalkhali Upazila of Chittagong District		Width: Lowest: 95 m Highest: 247 m Average: 134 m	<ul> <li>High Flow Months (Monsoon Season): July- September; Approx. flow: 1450 cumec (August, SW 119.1- Panchpukuria)</li> <li>River Bank Overflow Due to Normal Flood: Yes</li> </ul>	<ul> <li>120 Tepan, 121-Enayethat(TDWL)</li> <li>Discharge: SW 119.1- Panchpukuria (NTQ)</li> <li>Sediment Discharge: SW 119.1-Panchpukuria</li> <li>Salinity: N/A</li> </ul>			
TRIBUTARY	DISTRIBUTARY	BRANCH	Natura		·			
Dhurong Khal, Sarta Khal, Bowalia Khal	Х	Х	Nature: Meandering, Flood flow slope 17 cm/km	Meandering, Flood flow slope 17	•Highest Tidal range 2 m	•Water Quality: N/A •Cross-Section: HLD # 1-6		

# 2.5 Rivers of South East Region



Figure 2.5 Rivers of South East Region

<b>BWDB Id</b>	River	Page Number
SE-1.	Arsi-Nalia	184
SE-2.	Kakri*	184
SE-3.	Kasti	185
SE-4.	Gomti*	186
SE-5.	Ghungghur	187
SE-6.	Little Feni	187
SE-7.	Dakatia	188
SE-8.	Dasadia	188
SE-9.	Titas	189
SE-10.	Titas (Narsingdi Sadar-Bancharampur)	189
SE-11.	Dhanagoda	190
SE-12.	Feni*	190
SE-13.	Bijni*	191
SE-14.	Buri	191
SE-15.	Vulua	192
SE-16.	Mahuri*	192
SE-17.	Meghna (Upper)	193
SE-18.	Meghna (Lower)	194
SE-19.	Lahar	195
SE-20.	Longon Bolvodra	195
SE-21.	Salda*	196
SE-22.	Selonia*	196
SE-23.	Sonai*	197
SE-24.	Hawra*	197

# **Index of Rivers of South East Region**

\*Transboundary River

			IVER; BWDB Id: al, Seasonal River	SE-1		
OFFTAKE	OUTFALL	TRAVEL PATH	DESCRIPTION	DISCHARGE	<b>BWDB STATION</b>	
Hilly Area/ River/ Haor/ Baor/ Beel:	River/ Haor/ Baor/ Beel/Sea:	Debidwar	Length: 52 km	•Flow Less Months: January-April •Low Flow Months (Dry	•Waterlevel: N/A •Discharge: N/A •Sediment Discharge:	
Buri River	Titas River (Narsingdi Sadar-Homna)	Upazila of Comilla District; Bancharampur	Width:	Season): N/A •High Flow Months	N/A •Salinity: N/A	
<b>Location:</b> Debidwar Upazila of Comilla District	<b>Location:</b> Bancharampur Upazila of Brahmanbaria District	Upazila of BrahmanbariaLowest: 38 m Highest: 118 m(Me Sep 	<ul> <li>(Monsoon Season): July-September</li> <li>•River Bank Overflow</li> <li>Due to Normal Flood:</li> </ul>	•Water Quality: N/A •Cross-Section: N/A		
TRIBUTARY	DISTRIBUTARY	BRANCH	Nature:	Yes		
X	Х	Х	Meandering			
			ER; BWDB Id: SE y, Tidal, Seasonal Rive			
OFFTAKE	OUTFALL	TRAVEL PATH	DESCRIPTION	DISCHARGE	<b>BWDB STATION</b>	
Hilly Area/ River/	River/ Haor/ Baor/		Length: 14 km	•Flow Less Months:	•Waterlevel: SW 334-	
Haor/ Baor/ Beel: India	Beel/Sea: Little Feni River	Chauddagram	Width:	<ul> <li>February-March</li> <li>Low Flow Months (Dry Season): N/A</li> </ul>	Miyarbazar (NTWL) •Discharge: : SW 334-Miyarbazar	
<b>Location:</b> Chauddagram Upazila of Comilla District	<b>Location:</b> Chauddagram Upazila of Comilla District	Upazila of Comilla District	Lowest: 15 m Highest: 33 m Average: 22 m	of Lowest: 15 m strict Highest: 33 m	•High Flow Months (Monsoon Season): July- September •River Bank Overflow	<ul> <li>SS4-Wiyarbazar</li> <li>(NTQ)</li> <li>Sediment Discharge:</li> <li>N/A</li> <li>Salinity: N/A</li> </ul>
TRIBUTARY	DISTRIBUTARY	BRANCH	Nature:	Due to Normal Flood:	•Water Quality: N/A	
x	Х	Х	Meandering, Flood flow slope 20 cm/km	Yes •Highest tidal range 0.40 m	•Cross-Section: N/A	

	KASTI RIVER; BWDB Id: SE-3 Non-tidal, Seasonal River							
OFFTAKE	OUTFALL	TRAVEL PATH	DESCRIPTION	DISCHARGE	<b>BWDB STATION</b>			
Hilly Area/ River/ Haor/	River/ Haor/ Baor/ Beel/Sea:		Length: 41 km	•Flow Less Months: December-March •Low Flow Months (Dry	•Waterlevel: N/A •Discharge: N/A			
Baor/ Beel: Shonai River	Longon Bolvodra River	Madhabpur Upazila of Habiganj District; Nasirnagar Upazila of Brahmanbaria District		Season): N/A •High Flow Months (Monsoon Season): July-	•Sediment Discharge: N/A •Salinity: N/A			
<b>Location:</b> Madhabpur Upazila of Habiganj District	<b>Location:</b> Nasirnagar Upazila of Brahmanbaria District		Width: Lowest: 28 m Highest: 84 m Average: 46 m	September •River Bank Overflow Due to Normal Flood: Yes	•Water Quality: N/A •Cross-Section: N/A			
TRIBUTARY	DISTRIBUTARY	BRANCH						
Х	Х	Х	Nature: Meandering					

	GOMTI RIVER; BWDB Id: SE-4 Transboundary, Tidal, Seasonal River							
OFFTAKE	OUTFALL	TRAVEL PATH	DESCRIPTION	DISCHARGE	<b>BWDB STATION</b>			
Hilly Area/ River/ Haor/ Baor/ Beel: India	<b>River/ Haor/</b> <b>Baor/ Beel/Sea:</b> Meghna (Upper) River	Comilla Adarsha Sadar, Burichang, Debidwar, Brahmanpara, Muradnagar, Titas, Daudkandi Upazila of Comilla District	<b>Length:</b> 95 km	<ul> <li>•Flow Less Months: January-April</li> <li>•Low Flow Months (Dry Season): N/A</li> </ul>	•Waterlevel: SW 109-Bibir Bazar, 110-Comilla, 111- Sholanal, 112-Gobindapur, 113-Kangshanagar, 114- Jibonpur (Gamati Bridge), 114A-Jibonpur (Buri River) (NTWL), 115-Daudkandi			
<b>Location:</b> Comilla Adarsha Sadar Upazila of Comilla District	<b>Location:</b> Daudkandi Upazila of Comilla District		Width: Lowest: 52 m Highest: 97 m Average: 65 m	<ul> <li>High Flow Months (Monsoon Season): July- September</li> <li>River Bank Overflow Due to Normal Flood: Yes</li> <li>Highest tidal range 0.58 m</li> </ul>	<ul> <li>(TDWL)</li> <li>•Discharge: SW 110-Comilla, 114-Jibonpur (Gamati Bridge) (NTQ)</li> <li>•Sediment Discharge: SW 110-Comilla, 114-Jibonpur (Gamati Bridge)</li> </ul>			
TRIBUTARY	DISTRIBUTARY	BRANCH			•Salinity: N/A			
х	х	х	<b>Nature:</b> Meandering, Flood flow slope 9 cm/km		•Water Quality: N/A •Cross-Section: RMGTI # 20-1			

GHUNGGHUR RIVER; BWDB Id: SE-5 Non-tidal, Seasonal River							
OFFTAKE	OUTFALL	TRAVEL PATH	DESCRIPTION	DISCHARGE	<b>BWDB STATION</b>		
Hilly Area/ River/	River/ Haor/		Length: 32 km	•Flow Less Months: January-April	•Waterlevel: N/A •Discharge: N/A		
Haor/ Baor/ Beel: Lowland area	Baor/ Beel/Sea: Salda River	Kasba Upazila of Brahmanbaria District;			•Low Flow Months (Dry Season): N/A	•Sediment Discharge: N/A	
<b>Location:</b> Comilla Adarsha Sadar Upazila (Entrance to Bangladesh) of Comilla District	<b>Location:</b> Kasba Upazila of Brahmanbaria District	Comilla Adarsha Sadar, Burichang, Brahmanpara Upazila of Comilla District	Width: Lowest: 17 m Highest: 40 m Average: 31 m	<ul> <li>High Flow Months (Monsoon Season): July- September •River Bank Overflow Due to Normal Flood: </li> </ul>	•Salinity: N/A •Water Quality: N/A •Cross-Section: N/A		
TRIBUTARY	DISTRIBUTARY	BRANCH	Nature:	Yes			
X	Х	Х	Meandering				
		LITTLE FENI RIVE Tidal, Perer		E-6			
OFFTAKE	OUTFALL	TRAVEL PATH	DESCRIPTION	DISCHARGE	<b>BWDB STATION</b>		
Hilly Area/ River/ Haor/ Baor/ Beel:	River/ Haor/	Chauddagram, Comilla Sadar Dakshin,	Length: 112 km	•Flow Less Months: N/A	•Waterlevel: SW 181- Gunabati Railway		
Kakri River	<b>Baor/ Beel/Sea:</b> Sandwip Channel	Nangalkot of Comilla District; Feni Sadar,	Width:	•Low Flow Months (Dry Season): February-April	Bridge (NTWL), 181A-Selonia, 182-		
<b>Location:</b> Chauddagram Upazila of Comilla District	<b>Location:</b> Companiganj Upazila of Noakhali District	Daganbhuiyan, Sonagazi of Feni District; Companiganj of Noakhali District	Lowest: 30 m Highest: 438 m Average: 147 m	<ul> <li>High Flow Months</li> <li>(Monsoon Season): July-</li> <li>September</li> <li>River Bank Overflow</li> </ul>	Companiganj (TDWL) •Discharge: N/A •Sediment Discharge: N/A		
TRIBUTARY	DISTRIBUTARY	BRANCH	<b>Nature:</b> Meandering,	<b>Due to Normal Flood:</b> Yes	•Salinity: N/A •Water Quality: N/A		
x	х	Х	Flood flow slope 3 cm/km	•Highest tidal range 2.50 m	•Cross-Section: N/A		

	DAKATIA RIVER; BWDB Id: SE-7 Tidal, Perennial River						
OFFTAKE	OUTFALL	TRAVEL PATH	DESCRIPTION	DISCHARGE	<b>BWDB STATION</b>		
Hilly Area/ River/ Haor/	River/ Haor/ Baor/ Beel/Sea:	Comilla Sadar Dakshin, Laksam, Monoharganj	Length: 141 km	•Flow Less Months: N/A	•Waterlevel: SW 58A- Laksam (NTWL), 58-		
Baor/ Beel: India	Meghna (Lower) River	of Comilla District; Shahrasti, Haziganj,	Width:	•Low Flow Months (Dry Season): February-April	Haziganj, 59-Raipur, 60- Hazimara (TDWL)		
<b>Location:</b> Comilla Sadar Dakshin of Comilla District	<b>Location:</b> Chandpur Sadar Upazila of Chandpur District	Faridganj, Chandpur Sadar of Chandpur District; Raipur of Lakshmipur District	Lowest: 13 m Highest: 155 m Average: 67 m	•High Flow Months (Monsoon Season): July- September •River Bank Overflow	•Discharge: SW 58A- Laksam (NTQ) •Sediment Discharge: N/A •Salinity: SW 60-Hazimara		
TRIBUTARY	DISTRIBUTARY	BRANCH	Nature:	<b>Due to Normal Flood:</b> Yes	•Water Quality: N/A •Cross-Section: RMD # 1-		
X	X	x	Meandering, Flood flow slope 3 cm/km	•Highest tidal range 1.60 m	18		
			RIVER; BWDB Id: idal, Seasonal River	SE-8			
OFFTAKE	OUTFALL	TRAVEL PATH	DESCRIPTION	DISCHARGE	<b>BWDB STATION</b>		
Hilly Area/	River/ Haor/		Length: 21 km	•Flow Less Months:	•Waterlevel: N/A		
<b>River/ Haor/</b> <b>Baor/ Beel:</b> Titas River	<b>Baor/ Beel/Sea:</b> Meghna (Upper) River	Nasirnagar, Sarail	Width:	January-April •Low Flow Months (Dry Season): N/A	•Salinity: N/A •Water Quality: N/A		
<b>Location:</b> Nasirnagar Upazila of Brahmanbaria District	<b>Location:</b> Sarail Upazila of Brahmanbaria District	Upazila of Brahmanbaria District	Lowest: 31 m Highest: 56 m Average: 43 m	<ul> <li>High Flow Months <ul> <li>(Monsoon Season): May-</li> <li>August</li> <li>River Bank Overflow</li> </ul> </li> <li>Due to Normal Flood:</li> </ul>			
TRIBUTARY	DISTRIBUTARY	BRANCH	Nature:	Yes			
X	X	Х	Meandering				

	_		ER; BWDB Id: S	SE-9	_
OFFTAKE	OUTFALL	TRAVEL PATH	DESCRIPTION	DISCHARGE	<b>BWDB STATION</b>
Hilly Area/ River/ Haor/ Baor/ Beel: Meghna (Upper) River	River/ Haor/ Baor/ Beel/Sea: Meghna (Upper) River	Sarail, Nasirnagar, Brahmanbaria Sadar, Akhaura,	Length: 130 km Width:	•Flow Less Months: N/A •Low Flow Months (Dry Season): February-March •High Flow Months	•Waterlevel: SW 295- Ajobpur, 296-Akhaura, 297-Gokornoghat, 298- Nabinagar, 298.5-Salimganj
<b>Location:</b> Sarail Upazila of Brahmanbaria District	<b>Location:</b> Nabinagar Upazila of Brahmanbaria District	Kasba, Nabinagar Upazila of Brahmanbaria District	Lowest: 48 m Highest: 378 m Average: 152 m	<ul> <li>(Monsoon Season): July-September</li> <li>•River Bank Overflow</li> <li>Due to Normal Flood:</li> </ul>	(TDWL) •Discharge: N/A •Sediment Discharge: N/A •Salinity: N/A
TRIBUTARY	DISTRIBUTARY	<b>BRANCH</b> Nature: Yes •Highest tidal range 0.15	•Water Quality: N/A •Cross-Section: TIT #1-17		
Buri, Bijni, Lahar, Sonai	Dasadia	X	Braided, Flood flow slope 0.09 cm/km	flow m	
	TITAS (NARSI		NCHARAMPUR) I, Perennial River	RIVER; BWDB Id: SI	E-10
OFFTAKE	OUTFALL	TRAVEL PATH	DESCRIPTION	DISCHARGE	<b>BWDB STATION</b>
Hilly Area/ River/ Haor/ Baor/ Beel:	River/ Haor/ Baor/ Beel/Sea:	Narsingdi Sadar of Narsingdi District;	Length: 57 km	•Flow Less Months: N/A •Low Flow Months (Dry	•Waterlevel: SW 295- Ajobpur, 296-Akhaura,
Meghna (Upper) River	Meghna (Upper) River	Bancharampur,	****	Season): February-April •High Flow Months	297-Gokornoghat (TDWL) •Discharge: N/A
<b>Location:</b> Narsingdi Sadar Upazila of Narsingdi District	<b>Location:</b> Bancharampur Upazila of Brahmanbaria District	Nabinagar of Brahmanbaria District; Muradnagar, Homna of Comilla District	Width: Lowest: 23 m Highest: 315 m Average: 115 m	(Monsoon Season): July- September •River Bank Overflow Due to Normal Flood: Yes	•Sediment Discharge: N/A •Salinity: N/A •Water Quality: N/A •Cross-Section: N/A
TRIBUTARY	DISTRIBUTARY	BRANCH	Nature:		
Arsi-Nalia	х	х	Meandering		

	DHANAGODA RIVER; BWDB Id: SE-11 Tidal, Perennial River						
OFFTAKE	OUTFALL	TRAVEL PATH	DESCRIPTION	DISCHARGE	<b>BWDB STATION</b>		
Hilly Area/ River/ Haor/ Baor/ Beel: Meghna (Upper)	<b>River/ Haor/</b> <b>Baor/ Beel/Sea:</b> Meghna (Upper)	Matlab Uttar,	Length: 41 km	•Flow Less Months: N/A •Low Flow Months (Dry Season): February-April	•Waterlevel: SW 79- Matlab Bazar (TDWL) •Discharge: N/A		
River	River	Matlab Dakshin, Chandnur Sadar	Width:	•High Flow Months	•Sediment Discharge:		
<b>Location:</b> Matlab Uttar Upazila of Chandpur District	<b>Location:</b> Matlab Uttar Upazila of Chandpur District	Chandpur SadarLowest: 155 m(MUpazila of ChandpurLowest: 155 mHighest: 380 mSeDistrictAverage: 229 m•R	(Monsoon Season): July- September	N/A •Salinity: N/A •Water Quality: N/A •Cross-Section: DN # 1-5			
TRIBUTARY	DISTRIBUTARY	BRANCH	Nature:	•Highest tidal range 1.10 m			
X	Х	Х	Meandering				
			ER; BWDB Id: rry, Tidal, Perennia				
OFFTAKE	OUTFALL	TRAVEL PATH	DESCRIPTION	DISCHARGE	<b>BWDB STATION</b>		
Hilly Area/ River/ Haor/ Baor/ Beel:	River/ Haor/ Baor/ Beel/Sea:	Matiranga, Ramgarh of Khagrachhari	Length: 153 km	•Flow Less Months: N/A •Low Flow Months (Dry	•Waterlevel: SW 84- Ramgarh, 84.1-Kaliachori		
India	Sandwip Channel	District; Sonagazi,	Width:	Season): February-April; Approx. Flow: 1.35 cumec	(NTWL), 85-Shobhapur, 86-Dhumghat, 87-Sonapur		
<b>Location:</b> Matiranga Upazila of Khagrachhari District	<b>Location:</b> Sonagazi Upazila of Feni District	Chhagalnaiya, Feni Sadar of Feni District; Fatikchhari, Mirsharai of Chittagong District	Sadar of Feni trict; Fatikchhari, Mirsharai ofLowest: 81 m Highest: 291 m Average: 159 m(SW 84.1-Kaliachori) •High Flow Months (Monsoon Season): July-	(TDWL) •Discharge: SW 84.1- Kaliachori (NTQ) •Sediment Discharge: SW 84.1-Kaliachori			
TRIBUTARY	DISTRIBUTARY	BRANCH	Nature:	(SW 84.1-Kaliachori)	•Salinity: N/A		
Mahuri, Selonia	х	х	Meandering, Flood flow slope 15 cm/km	•River Bank Overflow Due to Normal Flood: Yes •Highest tidal range 1.20 m	•Water Quality: N/A •Cross-Section: RMF # 1- 13		

			R; BWDB Id: SE Non-tidal, Seasonal 1			
OFFTAKE	OUTFALL	TRAVEL PATH	DESCRIPTION	DISCHARGE	<b>BWDB STATION</b>	
Hilly Area/ River/ Haor/ Baor/ Beel:	River/ Haor/ Baor/ Beel/Sea:		Length: 20 km	•Flow Less Months: January-April	•Waterlevel: SW 330- Bijni Railway Bridge	
India	Titas River	Akhaura, Kasba Upazila of	Width:	•Low Flow Months (Dry Season): N/A	(NTWL) •Discharge: SW 330-Bijni Railway	
<b>Location:</b> Kasba Upazila of Brahmanbaria District	<b>Location:</b> Akhaura Upazila of Brahmanbaria District	Brahmanbaria District	Brahmanbaria	Lowest: 13 m Highest: 33 m Average: 23 m	•High Flow Months (Monsoon Season): July- September •River Bank Overflow	Bridge (NTQ) •Sediment Discharge: N/A •Salinity: N/A
TRIBUTARY	DISTRIBUTARY	BRANCH	Nature:	Due to Normal Flood:	•Water Quality: N/A	
Х	Х	Х	Meandering	Yes	•Cross-Section: N/A	
			R; BWDB Id: SE Seasonal River	-14		
OFFTAKE	OUTFALL	TRAVEL PATH	DESCRIPTION	DISCHARGE	<b>BWDB STATION</b>	
Hilly Area/ River/ Haor/ Baor/ Beel:	River/ Haor/ Baor/ Beel/Sea:	Muradnagar Upazilla of	Length: 26 km	•Flow Less Months: January-April	•Waterlevel: SW 298- Nabinagar (TDWL)	
Shalda River	Titas River	Comilla District; Kasba, Nabinagar	Width:	•Low Flow Months (Dry Season): N/A	•Discharge: N/A •Sediment Discharge: N/A	
<b>Location:</b> Muradnagar Upazilla of Comilla District	<b>Location:</b> Nabinagar Upazila of Brahmanbaria District	Upazila of Brahmanbaria District	Lowest: 37 m Highest: 114 m Average: 54 m	<ul> <li>High Flow Months (Monsoon Season): July- September •River Bank Overflow Due to Normal Flood: </li> </ul>	•Salinity: N/A •Water Quality: N/A •Cross-Section: N/A	
TRIBUTARY	DISTRIBUTARY	BRANCH	Nature:	Yes		
Х	Х	Х	Meandering	•Highest tidal range 0.40 m		

VULUA RIVER; BWDB Id: SE-15 Non-tidal, Seasonal River							
OFFTAKE	OUTFALL	TRAVEL PATH	DESCRIPTION	DISCHARGE	<b>BWDB STATION</b>		
Hilly Area/ River/ Haor/	River/ Haor/ Baor/	Lakshmipur Sadar,	Length: 71 km	•Flow Less Months: January-April	•Waterlevel: N/A •Discharge: N/A •Sediment Discharge: N/A •Salinity: N/A •Water Quality: N/A •Cross-Section: N/A		
<b>Baor/ Beel:</b> Wapda Khal	Beel/Sea: Shahbazpur Channel	Ramgati, Kamalnagar of	Width:	<ul> <li>•Low Flow Months (Dry Season): N/A</li> <li>•High Flow Months (Monsoon Season): July-September</li> <li>•River Bank Overflow</li> </ul>			
<b>Location:</b> Lakshmipur Sadar of Lakshmipur District	<b>Location:</b> Ramgati Upazila of Lakshmipur District	Lakshmipur District; Noakhali Sadar, Subarnachar of Noakhali District	Lowest: 48 m Highest: 86 m Average: 65 m				
TRIBUTARY	DISTRIBUTARY	BRANCH	Nature:	Due to Normal Flood:			
х	Х	Х	Meandering	Yes			
MAHURI RIVER; BWDB Id: SE-16 Transboundary, Tidal, Perennial River							
OFFTAKE	OUTFALL	TRAVEL PATH	DESCRIPTION	DISCHARGE	<b>BWDB STATION</b>		
Hilly Area/ River/ Haor/	River/ Haor/ Baor/ Beel/Sea:	Chhagalnaiya, Feni sadar, Fulgazi,	Length: 62 km	•Flow Less Months: N/A •Low Flow Months (Dry Season): February-May	•Waterlevel: SW 212- Parshuram (NTWL), 213- Haripur (C&B Road)		
Baor/ Beel: India	Feni River		<b>Width:</b> Lowest: 38 m Highest: 118 m Average: 71 m	•High Flow Months (Monsoon Season): July-	(TDWL) •Discharge: SW 212-		
<b>Location:</b> Parshuram Upazila of Feni District	<b>Location:</b> Chhagalnaiya Upazila of Feni District	Parshuram Upazila of Feni District		September; Approx. Flow: 5307 cumec (July, 212-Parshuram) •River Bank Overflow	<ul> <li>Parshuram (NTQ)</li> <li>Sediment Discharge: N/A</li> <li>Salinity: N/A</li> </ul>		
TRIBUTARY	DISTRIBUTARY	BRANCH	Nature:	Due to Normal Flood:	•Water Quality: N/A		
X	Х	Х	Meandering, Flood flow slope 11 cm/km	Yes •Highest tidal range 0.50 m	•Cross-Section: RMMU # 1-7		

MEGHNA (UPPER) RIVER; BWDB Id: SE-17 Tidal, Perennial River						
OFFTAKE	OUTFALL	TRAVEL PATH	DESCRIPTION	DISCHARGE	<b>BWDB STATION</b>	
Hilly Area/ River/ Haor/ Baor/ Beel: Kushiyara River	<b>River/ Haor/</b> <b>Baor/ Beel/Sea:</b> Meghna (Lower) River	Austagram, Bajitpur, Bhairab Upazila of Kishoreganj District; Raipura and Narsingdi Sadar Upazila of Narsingdi District; Bancharampur,	Length: 156 km	(Dry Season): January-April; Approx. Flow: 2 cumec (January, 273- Bhairab Bazar)•High Flow Months (Monsoon Season): July-September; Approx. Flow: 19900	<ul> <li>•Waterlevel: SW 272.1-ausagram, 273-Bhairab Bazar, 274- Narsingdi, 275- Baidarbazar, 275.5-Meghna Ferighat, 276-Shatnal (TDWL)</li> <li>•Discharge: SW 273- Bhairab Bazar (TDQ)</li> <li>•Sediment Discharge: N/A</li> <li>•Salinity: N/A</li> <li>•Water Quality: N/A</li> <li>•Cross-Section: RMS # 3-24</li> </ul>	
<b>Location:</b> Austagram Upazila of Kishoreganj District	<b>Location:</b> Matlab Uttar Upazila of Chandpur District	Ashuganj, Nabinagar, Sarail and Nasirnagar Upazila of Brahmanbaria; Araihazar Upazila of Narayanganj District; Daudkandi, Homna and Meghna Upazila of Comilla District; Gazaria and Munshiganj Sadar Upazila of Munshiganj District; Matlab Uttar Upazila of Chandpur District	<b>Width:</b> Average: 3400 m			
TRIBUTARY	DISTRIBUTARY	BRANCH				
Dasadia, Longon Bolvodra, Titas (Narsingdi Sadar- Bancharampur)	N/A	Titas, Dhanagoda	<b>Nature:</b> Anastomosing			

MEGHNA (LOWER) RIVER; BWDB Id: SE-18 Tidal, Perennial River						
OFFTAKE	OUTFALL	TRAVEL PATH	DESCRIPTION	DISCHARGE	<b>BWDB STATION</b>	
River/Haor/	River/ Haor/ Baor/ Beel/Sea:	Matlab Uttar, Haimchar and Chandpur Sadar Upazila of Chandpur	Length: 65 km	•Flow Less Months: N/A •Low Flow Months (Dry	•Waterlevel: SW 277-Chandpur, 277.5-Char Kurulia, 288-Offtake In Meghna,	
		District; Bhederganj and Gosairhat Upazila of Shariatpur District; Hizla and Mehedinganj		Season): February-April; •High Flow Months (Monsoon Season): July-	289-Tajmuddin (TDWL) •Discharge: N/A	
<b>Location:</b> Matlab Uttar Upazila of Chandpur District	<b>Location:</b> Bhola Sadar Upazila of Bhola District	Hizla and Mehedinganj Upazila of Barisal District; Lakshmipur Sadar and Raipur Upazila of Lakshmipur District; Bhola Sadar Upazila of Bhola District	Width: Average: 11000 m	(Monsoon Season): July- September; •River Bank Overflow Due to Normal Flood: Yes	<ul> <li>Sediment Discharge: N/A</li> <li>Salinity: SW 277-Chandpur, 277.3- Nilkomol, 279-Tajmuddin</li> <li>Water Quality: N/A</li> </ul>	
TRIBUTARY	DISTRIBUTARY	BRANCH			•Cross-Section: POML # 00, M # 02/ ML # 00-1 M #01-1/	
Dakatia	Х	х	Nature: Anastomosing		ML # 01, M # 01// ML # 01-1, ML # 02- 13	

LAHAR RIVER; BWDB Id: SE-19 Tidal, Seasonal River							
OFFTAKE	OUTFALL	TRAVEL PATH	DESCRIPTION	DISCHARGE	<b>BWDB STATION</b>		
Hilly Area/ River/ Haor/ Baor/ Beel:	River/ Haor/ Baor/ Beel/Sea:	Brahmanbaria	Length: 20 km	•Flow Less Months: January-April •Low Flow Months (Dry Season): N/A •High Flow Months (Monsoon Season): July- September •River Bank Overflow Due to Normal Flood: Yes	•Waterlevel: N/A •Discharge: N/A •Sediment Discharge: N/A •Salinity: N/A •Water Quality: N/A •Cross-Section: N/A		
India	Titas River	Sadar, Nasirnagar and Sarail Upazila	and Sarail Upazila of Brahmanbaria Pistrict; Madhabpur				
<b>Location:</b> Brahmanbaria Sadar Upazila of Brahmanbaria District	<b>Location:</b> Sarail Upazila of Brahmanbaria District	District; Madhabpur Upazila of Habiganj					
TRIBUTARY	DISTRIBUTARY	BRANCH	Nature:	Due to Normai Flood. 165			
Х	Х	Х	Meandering				
LONGON BOLVODRA RIVER; BWDB Id: SE-20 Non-tidal, Seasonal River							
OFFTAKE	OUTFALL	TRAVEL PATH	DESCRIPTION	DISCHARGE	<b>BWDB STATION</b>		
Hilly Area/ River/	River/ Haor/ Baor/		Length: 38 km	•Flow Less Months: January-April •Low Flow Months (Dry Season): N/A •High Flow Months (Monsoon Season): July- September •River Bank Overflow	•Waterlevel: N/A •Discharge: N/A •Sediment Discharge: N/A •Salinity: N/A •Water Quality: N/A •Cross-Section: N/A		
Haor/ Baor/ Beel: Lowland Area	<b>Beel/Sea:</b> Meghna (Upper) River	Nasirnagar Upazila of Brahmanbaria	Width:				
<b>Location:</b> Madhabpur Upazila of Habiganj District	<b>Location:</b> Nasirnagar Upazila of Brahmanbaria District	District; Madhabpur and Lakhai Upazila of Habiganj District	Lowest: 13 m Highest: 236 m Average: 59 m				
TRIBUTARY	DISTRIBUTARY	BRANCH	Nature:	<b>Due to Normal Flood:</b> Yes			
Kasti	X	Х	Meandering				

SALDA RIVER; BWDB Id: SE-21 Transboundary, Tidal, Perennial River							
OFFTAKE	OUTFALL	TRAVEL PATH	DESCRIPTION	DISCHARGE	<b>BWDB STATION</b>		
Hilly Area/ River/ Haor/ Baor/ Beel:	River/ Haor/ Baor/ Beel/Sea:	Kasba Upazila of Brahmanbaria	Length: 23 km	Length: 23 km •Flow Less Months: N/A •Low Flow Months (Dry Season): February-May;			
India	Buri River	District; Muradnagar and	Width:	Approx. Flow: 0.01 cumec (May,	•Discharge: SW 339-		
<b>Location:</b> Kasba Upazila of Brahmanbaria District	<b>Location:</b> Muradnagar Upazila of Comilla District	Brahmanpara Upazila of Comilla District	Lowest: 24 m Highest: 54 m Average: 37 m Nature: Meandering, Flood flow slope 20 cm/km	Highest: 54 m Average: 37 m Nature:	<ul> <li>339-Salda Railway Bridge)</li> <li>High Flow Months (Monsoon Season): July-October;</li> <li>Approx. Flow: 148 cumec</li> </ul>	Salda Railway Bridge (NTQ) •Sediment Discharge: N/A	
TRIBUTARY	DISTRIBUTARY	BRANCH			(October, 339-Salda Railway Bridge)	•Salinity: N/A •Water Quality: N/A	
Ghungghur	X	х		•River Bank Overflow Due to Normal Flood: Yes	•Cross-Section: N/A		
			RIVER; BWDB				
OFFTAKE	OUTFALL	TRAVEL PATH	DESCRIPTION	DISCHARGE	<b>BWDB STATION</b>		
Hilly Area/ River/ Haor/	River/ Haor/ Baor/	Parshuram,	Length: 61 km	•Flow Less Months: N/A •Low Flow Months (Dry	•Waterlevel: SW 257- Malipur (C&B Road		
Baor/ Beel: India	<b>Beel/Sea:</b> Feni River	Chhagalnaiya, Fulgazi, Sonagazi	Lowest: 23 m	Season): February-April •High Flow Months (Monsoon	Crossing) (TDWL) •Discharge: N/A		
<b>Location:</b> Parshuram Upazila of Feni District	<b>Location:</b> Feni Sadar Upazila of Feni District	and Feni Sadar Upazila of Feni District		Highest: 155 m	Season): July-September •River Bank Overflow Due to Normal Flood: Yes	•Sediment Discharge: N/A •Salinity: N/A	
TRIBUTARY	DISTRIBUTARY	BRANCH	<b>Nature:</b> Meandering, Flood	•Highest tidal range 0.40 m	•Water Quality: N/A •Cross-Section: N/A		
X	X	х	flow slope 4 cm/km				

SONAI RIVER; BWDB Id: SE-23 Transboundary, Tidal, Perennial River							
OFFTAKE	OUTFALL	TRAVEL PATH	DESCRIPTION	DISCHARGE	<b>BWDB STATION</b>		
Hilly Area/ River/ Haor/ Baor/ Beel: India	<b>River/ Haor/ Baor/</b> <b>Beel/Sea:</b> Titas River	Brahmanbaria Sadar and	Length: 30 km	•Flow Less Months: N/A •Low Flow Months	•Waterlevel: SW 264- Madhabpur, 264A-Mantala (NTWL)		
<b>Location:</b> Madhabpur Upazila of Habiganj District	<b>Location:</b> Brahmanbaria Sadar Upazila of Brahmanbaria District	Nasirnagar Upazila of Brahmanbaria District; Madhabpur Upazila of Habiganj District	Lowest: 20 m Highest: 61 m Average: 41 m	Lowest: 20 m Highest: 61 m Average: 41 m	Lowest: 20 m Highest: 61 m	•High Flow Months (Monsoon Season): July-September;	•Discharge: SW 264A-Mantala (NTQ) •Sediment Discharge: N/A •Salinity: N/A •Water Quality: N/A •Cross-Section: N/A
TRIBUTARY	DISTRIBUTARY	BRANCH	Nature:	Overflow Due to			
Kasti	Х	Х	Meandering	Normal Flood: Yes			
			IVER; BWDB Id ry, Non-tidal, Seasor				
OFFTAKE	OUTFALL	TRAVEL PATH	DESCRIPTION	DISCHARGE	<b>BWDB STATION</b>		
Hilly Area/ River/ Haor/ Baor/ Beel:	River/ Haor/ Baor/		Length: 10 km	•Flow Less Months: February-March	•Waterlevel: SW 123- Gangasagor Railway Bridge		
India	Beel/Sea: Titas River	Akhaura Upazila of	Width:	•Low Flow Months (Dry Season): N/A	(NTWL) •Discharge: SW 123-Gangasagor		
<b>Location:</b> Akhaura Upazila of Brahmanbaria District	<b>Location:</b> Akhaura Upazila of Brahmanbaria District	Brahmanbaria District	Lowest: 28 m Highest: 54 m Average: 40 m	•High Flow Months (Monsoon Season): July-September •River Bank	Railway Bridge (NTQ) •Sediment Discharge: SW 123- Gangasagor Railway Bridge •Salinity: N/A		
TRIBUTARY	DISTRIBUTARY	BRANCH	Nature:	Overflow Due to	•Water Quality: N/A		
Х	X	X	Straight	Normal Flood: Yes	•Cross-Section: N/A		

# 2.6 Rivers of South West Region

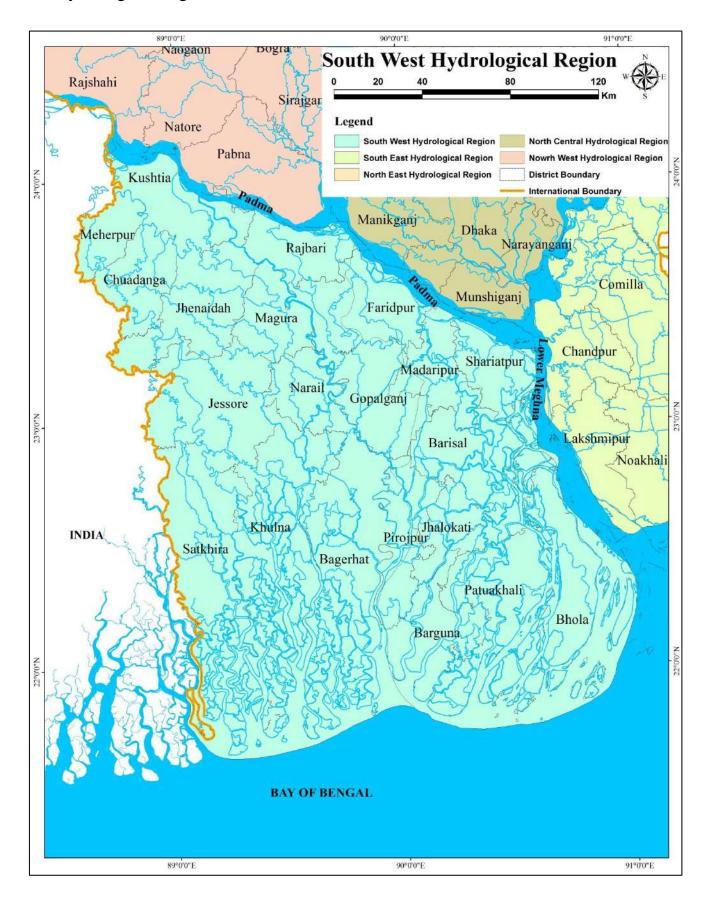


Figure 2.6 Rivers of South West Region

BWDB Id	River	Page Number
SW-1.	Atharbanki	203
SW-2.	Arial Khan	204
SW-3.	Atai	205
SW-4.	Andarmanick	205
SW-5.	Afra	206
SW-6.	Arpangasia	206
SW-7.	Ichamati-Kalindi*	207
SW-8.	Kacha	208
SW-9.	Kapotakshi	209
SW-10.	Kumar (Chuadanga)	210
SW-11.	Kumar (Faridpur-Gopalganj)	211
SW-12.	Kumar (Upper)	211
SW-13.	Kumar (Lower)	212
SW-14.	Koyra	212
SW-15.	Karulia	213
SW-16.	Kankshiali	213
SW-17.	Kazibacha	214
SW-18.	Katakhali (Narail)	214
SW-19.	Katakhal (Tungipara)	215
SW-20.	Kaliganga (Pirojpur)	215
SW-21.	Kirtonkhola	216
SW-22.	Khairabad	216
SW-23.	Kholpetua	217
SW-24.	Garai	218
SW-25.	Gunkhali	219
SW-26.	Galghasia (Gutia Khali)	219
SW-27.	Gulisakhali	220
SW-28.	Ghagar	220
SW-29.	Ghasiakhali	221
SW-30.	Chatra	221
SW-31.	Chunkuri	222
SW-32.	Chandana-Barasia	222
SW-33.	Chatkhali	223
SW-34.	Chitra (Chuadanga)	223
SW-35.	Jhap Jhapia	224
SW-36.	Tarki	224
SW-37.	Tiakhali	225

# **Index of Rivers of South West Region**

\*Transboundary River

<b>BWDB Id</b>	River	Page Number
SW-38.	Dhaki	225
SW-39.	Tetulia (Barisal)	226
SW-40.	Teliganga-Ghengrail	226
SW-41.	Daratana-Poylahara	227
SW-42.	Darir Gang	227
SW-43.	Deluti	228
SW-44.	Nunda-Otra	228
SW-45.	Nabaganga	229
SW-46.	Naria Khal	230
SW-47.	Nehalganj-Rangmatia	231
SW-48.	Patuakhali	231
SW-49.	Putimari	232
SW-50.	Old Passur	232
SW-51.	Passur	233
SW-52.	Pandab	233
SW-53.	Panguchhi	234
SW-54.	Palang	234
SW-55.	Fatki	235
SW-56.	Bogi	235
SW-57.	Burirswar-Payra	236
SW-58.	Baleswar	236
SW-59.	Badurgachha	237
SW-60.	Bishkhali	237
SW-61.	Bisarkand-Bagda Khal	238
SW-62.	Bishnu-Kumarkhali	238
SW-63.	Begabati	239
SW-64.	Betna*	239
SW-65.	Belua	240
SW-66.	Bhadra	240
SW-67.	Bhubaneswar	241
SW-68.	Bhairab	241
SW-69.	Bhairab (Bagerhat)*	242
SW-70.	Bhairab-Kobadak	242
SW-71.	Bhola (Bagerhat)	243
SW-72.	Mongla	243
SW-73.	Mukteshwari Teka	244
SW-74.	Madhumati	245
SW-75.	Morirchap-Labangabati	246
SW-76.	Mathabhanga*	246

\*Transboundary River

<b>BWDB Id</b>	River	Page Number
SW-77.	Madar Gang	247
SW-78.	Madaripur Bil Route	247
SW-79.	Malancha	248
SW-80.	Minaj	248
SW-81.	Rupsa (Khulna)	249
SW-82.	Rabnabad	249
SW-83.	Raimangal*	250
SW-84.	Lohalia	250
SW-85.	Sakbaria	251
SW-86.	Satla-Harta-Natherkanda	251
SW-87.	Saildaha	252
SW-88.	Sibsa	252
SW-89.	Solmari	253
SW-90.	Sugandha	253
SW-91.	Shaynda	254
SW-92.	Soya-Harinbhanga	254
SW-93.	Shapmara-Habra (Khutikkhali)	255
SW-94.	Salta	255
SW-95.	Sirajpur Haor	256
SW-96.	Hari	256
SW-97.	Harihar	257
SW-98.	Hamkura	257
SW-99.	Haria	258
SW-100.	Haparkhali	258
SW-101.	Habarkhali	259
SW-102.	Hisna-Jhanja	259

\*Transboundary River

ATHARBANKI RIVER; BWDB Id: SW-1 Tidal, Perennial River							
OFFTAKE	OUTFALL	TRAVEL PATH	DESCRIPTION	DISCHARGE	<b>BWDB STATION</b>		
Hilly Area/ River/ Haor/ Baor/ Beel: Madhumati River	<b>River/ Haor/</b> <b>Baor/ Beel/Sea:</b> Rupsha (Khulna) River	Kalia Upazila of	Length: 59 km	•Flow Less Months: N/A • Low Flow Months (Dry Season): February-April; Approx. Flow: 60 cumec	•Waterlevel: N/A •Discharge: N/A •Sediment Discharge:		
Location: Kalia Upazila of Narail District	<b>Location:</b> Khulna Sadar Upazila of Khulna District	Narail District; Mollahat Upazila of Bagerhat District; Rupsha, Terokhada, Khulna Sadar Upazila of Khulna District	Width: Lowest: 14 m Highest: 230 m Average: 35 m	<ul> <li>•High Flow Months (Monsoon Season): July- September; Approx. flow: 575 cumec</li> <li>•River Bank Overflow Due to Normal Flood: Yes</li> </ul>	N/A •Salinity: N/A •Water Quality: N/A •Cross-Section: N/A		
TRIBUTARY	DISTRIBUTARY	BRANCH		•Highest Tidal range 3.5 m			
Katakhali (Narail)	Bhairab (Bagerhat)	Х	Nature: Meandering				

ARIAL KHAN RIVER; BWDB Id: SW-2 Tidal, Perennial River							
OFFTAKE	OUTFALL	TRAVEL PATH	DESCRIPTION	DISCHARGE	<b>BWDB STATION</b>		
Hilly Area/ River/ Haor/ Baor/ Beel:	<b>River/ Haor/ Baor/</b> <b>Beel/Sea:</b> Tetulia (Barisal)	Sadarpur, Bhanga Upazila of Faridpur	Length: 155 km	•Flow Less Months: N/A • Low Flow Months (Dry Season): February-April; Approx. Flow: 0.83 cumec	•Waterlevel: SW 4A- Offtake of Arial Khan, 4- Kalikapur, 5-Madaripur (TDWL)		
Padma River	River	District; Madaripur Sadar, Kalkini, Shibchar Upazila of		<ul><li>(April, SW 4A-Offtake of Arial Khan)</li><li>•High Flow Months</li></ul>	•Discharge: SW 4A- Offtake of Arial Khan (NTQ)		
<b>Location:</b> Sadarpur Upazila of Faridpur District	<b>Location:</b> Mehendiganj Upazila of Barisal District	Madaripur District; Babuganj, Gaurnadi, Muladi, Mehendiganj Upazila of Barisal District	Width: Lowest: 86 m Highest: 1940 m Average: 300 m	<ul> <li>(Monsoon Season): July-September;</li> <li>Approx. flow: 5810 cumec</li> <li>(September, SW 4A-Offtake of Arial Khan)</li> <li>•River Bank Overflow</li> <li>Due to Normal Flood:</li> </ul>	•Sediment Discharge: N/A •Salinity: SW 4A- Offtake of Arial Khan •Water Quality: N/A		
TRIBUTARY	DISTRIBUTARY	BRANCH		Yes	•Cross-Section: RMAK # 0-19, RMAKU # 1-12		
Kumar (Lower)	Shaynda, Kumar (Upper), Nehalganj- Rangmatia, Kirtonkhola	Tarki, Palang	Nature: Meandering, Flood flow slope 3 cm/km	•Highest Tidal range 0.5 m			

ATAI RIVER; BWDB Id: SW-3 Tidal, Perennial River						
OFFTAKE	OUTFALL	TRAVEL PATH	DESCRIPTION	DISCHARGE	<b>BWDB STATION</b>	
Hilly Area/ River/ Haor/ Baor/ Beel:	River/ Haor/ Baor/ Beel/Sea:	Abhaynagar Upazila	Length: 17 km	•Flow Less Months: N/A •Low Flow Months (Dry	•Waterlevel: N/A •Discharge: N/A •Sediment Discharge:	
Nabaganga	Bhairab River	of Jessore District; Dighalia, Terokhada,	Width:	Season): February-April	N/A	
<b>Location:</b> Abhaynagar Upazila of Jessore District	<b>Location:</b> Rupsha Upazila of Khulna District	Rupsha Upazila of Khulna District	Lowest: 150 m Highest: 360 m Average: 250 m	<ul> <li>High Flow Months (Monsoon Season): July- September •River Bank Overflow Due to Normal Flood: </li> </ul>	•Salinity: N/A •Water Quality: N/A •Cross-Section: N/A	
TRIBUTARY	DISTRIBUTARY	BRANCH				
Х	Х	Х	Meandering			
	А	NDARMANICK RI Tidal, Per	VER; BWDB Id: ennial River	SW-4	-	
OFFTAKE	OUTFALL	TRAVEL PATH	DESCRIPTION	DISCHARGE	<b>BWDB STATION</b>	
Hilly Area/ River/ Haor/ Baor/ Beel:	River/ Haor/ Baor/ Beel/Sea:	Kalapara Upazila of	Length: 29 km	•Flow Less Months: N/A	•Waterlevel: N/A •Discharge: N/A	
Tiakhali River	Bay of Bengal	Patuakhali District;	Width:	•Low Flow Months (Dry Season): February-April	•Sediment Discharge: N/A	
<b>Location:</b> Kalapara Upazila of Patuakhali District	<b>Location:</b> Amtali Upazila of Barguna District	Amtali Upazila of Barguna District	Lowest: 250 m Highest: 1363 m Average: 500 m	•High Flow Months (Monsoon Season): July- September •River Bank Overflow	•Salinity: N/A •Water Quality: N/A •Cross-Section: N/A	
TRIBUTARY	DISTRIBUTARY	BRANCH	Nature:	Due to Normal Flood:		
х	х	X	Meandering	Yes •Highest tidal range 3 m		

AFRA RIVER; BWDB Id: SW-5 Tidal, Perennial River						
OFFTAKE	OUTFALL	TRAVEL PATH	DESCRIPTION	DISCHARGE	<b>BWDB STATION</b>	
Hilly Area/ River/	River/ Haor/ Baor/	River/ Haor/ Baor/ Narail Sadar		•Flow Less Months: N/A	•Waterlevel: N/A	
Haor/ Baor/ Beel: Chitra (Chuadanga) River	<b>Beel/Sea:</b> Bhairab River	Upazila of Narail District;	Width:	•Low Flow Months (Dry Season): February-April; Approx. Flow: 435 cumec	•Discharge: N/A •Sediment Discharge: N/A	
<b>Location:</b> Narail Sadar Upazila of Narail District	<b>Location:</b> Kotwali Thana of Jessore District	Bagherpara Upazila and Kotwali Thana of Jessore DistrictLowest: 46 m Highest: 121 m Average: 50 m		•High Flow Months (Monsoon Season): July- September; Approx. Flow: 910 cumec	•Salinity: N/A •Water Quality: N/A •Cross-Section: N/A	
TRIBUTARY	DISTRIBUTARY	BRANCH	Nature:	•River Bank Overflow Due to Normal Flood: Yes		
X	Х	Х	Meandering	Due to Normai Flood. Tes		
	1	ARPANGASIA RI Tidal, Po	VER; BWDB Id erennial River	: SW-6		
OFFTAKE	OUTFALL	TRAVEL PATH	DESCRIPTION	DISCHARGE	<b>BWDB STATION</b>	
Hilly Area/ River/ Haor/ Baor/ Beel:	River/ Haor/ Baor/ Beel/Sea:	Koyra Upazila of	Length: 66 km	•Flow Less Months: N/A •Low Flow Months (Dry	•Waterlevel: N/A •Discharge: N/A	
	Deel/Sea.	<b>TT1 1 D1 1</b>		•High Flow Months	•Sediment Discharge: N/A	
Kapotakshi River	Bay of Bengal	Khulna District; Shyamnagar	Width:	•High Flow Months	N/A	
Kapotakshi River Location: Koyra Upazila of Khulna District	Bay of Bengal Location: Koyra Upazila of Khulna District		Width: Lowest: 670 m Highest: 2784 m Average: 1432 m	•High Flow Months (Monsoon Season): July- September •River Bank Overflow		
<b>Location:</b> Koyra Upazila of	<b>Location:</b> Koyra Upazila of	Shyamnagar Upazila of Satkhira	Lowest: 670 m Highest: 2784 m	•High Flow Months (Monsoon Season): July- September	N/A •Salinity: N/A •Water Quality: N/A	

ICHAMATI- KALINDI RIVER; BWDB Id: SW-7 Transboundary, Tidal, Perennial River						
OFFTAKE	OUTFALL	TRAVEL PATH	DESCRIPTION	DISCHARGE	<b>BWDB STATION</b>	
Hilly Area/ River/ Haor/ Baor/ Beel: Bhairab-	<b>River/ Haor/ Baor/</b> <b>Beel/Sea:</b> Raimangal River	Damurhuda, Jibannagar Upazila of Chuadanga District;	Length: 334 km	•Flow Less Months: N/A •Low Flow Months (Dry Season): February-April;	•Waterlevel: SW 128- Sakra, 129-Bashantapur, 130-Kaikhali (TDWL)	
Kapotakshi River Location: Damurhuda Upazila of Chuadanga District	Location: Shyamnagar Upazila of Satkhira District	Maheshpur Upazila of Jhenaidah District; Sharsha Upazila of Jessore District; Kalaroa, Satkhira Sadar, Debhata, Kaliganj, Shyamnagar Upazila of Satkhira District	<b>Width:</b> Lowest: 30 m Highest: 1017 m Average: 370 m	Approx. Flow: 3.49 cumec (March, SW 208- Darshana) • <b>High Flow Months</b> (Monsoon Season): July- September; Approx. Flow: 525 cumec (September, SW 208- Darshana)	<ul> <li>Discharge: SW 208- Darshana (NTQ)</li> <li>Sediment Discharge: N/A</li> <li>Salinity: SW 128- Sakra (TDWL)</li> <li>Water Quality: N/A</li> </ul>	
TRIBUTARY	DISTRIBUTARY	BRANCH		•River Bank Overflow	•Cross-Section: N/A	
Kankshiali	Bhairab, Shapmara- Habra (Khutikkhali), Morirchap- Labangabati, Chitra (Chuadanga)	N/A	<b>Nature:</b> Meandering	<b>Due to Normal Flood:</b> Yes		

KACHA RIVER; BWDB Id: SW-8 Tidal, Perennial River							
OFFTAKE	OUTFALL	TRAVEL PATH	DESCRIPTION	DISCHARGE	<b>BWDB STATION</b>		
Hilly Area/ River/ Haor/ Baor/ Beel: Kaliganga	<b>River/ Haor/ Baor/</b> <b>Beel/Sea:</b> Baleswar River	Kawkhali, Pirojpur Sadar, Bhandaria, Zianagar Upazila of Pirojpur District Hig		Length: 15 km	•Flow Less Months: N/A •Low Flow Months (Dry Season): February-April	•Waterlevel: SW 136.1- Umedpur, 136.2- Bhandaria (TDWL) •Discharge: N/A	
(Pirojpur) River	Baleswai Kivei			•High Flow Months (Monsoon Season): July- September	•Sediment Discharge: SW 136.1-Umedpur		
<b>Location:</b> Pirojpur Sadar Upazila of Pirojpur District	<b>Location:</b> Zianagar Upazila of Pirojpur District		Width: Lowest: 768 m Highest: 1168 m Average: 968 m	•River Bank Overflow Due to Normal Flood: Yes	<ul> <li>(TDWL)</li> <li>•Salinity: N/A</li> <li>•Water Quality: N/A</li> <li>•Cross-Section: KB # 1-4</li> </ul>		
TRIBUTARY	DISTRIBUTARY	BRANCH	NT (				
Shaynda	х	x	<b>Nature:</b> Straight				

KAPOTAKSHI RIVER; BWDB Id: SW-9 Tidal, Perennial River							
OFFTAKE	OUTFALL	TRAVEL PATH	DESCRIPTIO N	DISCHARGE	<b>BWDB STATION</b>		
Hilly Area/	River/ Haor/	Chaugachha,	Length: 238 km	•Flow Less Months: N/A •Low Flow Months (Dry	•Waterlevel: SW 161-Tahirpur (NTWL), 162-Jhikargachha, 163-Tala Magura, 164-		
<b>River/ Haor/</b> <b>Baor/ Beel:</b> Bhairab River	<b>Baor/ Beel/Sea:</b> Kholpetua River	Jhikargachha, Manirampur, Keshabpur Upazila of Jessore		Season): February-April; Approx. Flow: 0.62 (March, SW 162-Jhikargachha)Chandkhali, 165-Kapotaks Forest Office (TDWL)Width: Lowest: 19 m•High Flow Months (Monsoon Season): July-•Discharge: SW 162- Jhikargachha (TDQ)	Chandkhali, 165-Kapotakshi Forest Office (TDWL)		
<b>Location:</b> Chaugachha Upazila of Jessore District	<b>Location:</b> Koyra Upazila of Khulna District	District; Kalaroa, Tala, Assasuni, Shyamnagar Upazila of Satkhira District; Paikgachha, Koyra Upazila of Khulna District	Lowest: 19 m Highest: 1105 m		Jhikargachha (TDQ) •Sediment Discharge: N/A •Salinity: SW 162- Jhikargachha •Water Quality: N/A		
TRIBUTARY	DISTRIBUTARY	BRANCH		•Highest tidal range 4.25 m	•Cross-Section: RMKBD # 1.1-18		
x	Sibsa, Haparkhali, Arpangasia, Koyra, Karulia	х	Nature: Meandering				

	KUMAR (CHUADANGA) RIVER; BWDB Id: SW-10 Non-tidal, Seasonal River								
OFFTAKE	OUTFALL	TRAVEL PATH	DESCRIPTION	DISCHARGE	<b>BWDB STATION</b>				
Hilly Area/ River/ Haor/ Baor/ Beel:		Alamdanga Upazila of Chuadanga District;	Length: 124 km	•Flow Less Months: January-April •Low Flow Months (Dry Season): N/A •High Flow Months	•Waterlevel: N/A •Discharge: N/A •Sediment Discharge: N/A •Salinity: N/A				
Mathabhanga River	<b>Baor/ Beel/Sea:</b> Nabaganga River	Kushtia Sadar Upazila of Kushtia District; Harinakunda, Shailkupa Upazila of Jhenaidah District;	Width:	<ul> <li>(Monsoon Season): July-September;</li> <li>Approx. Flow: 150 cumec</li> <li>•River Bank Overflow</li> <li>Due to Normal Flood: Yes</li> </ul>	•Water Quality: N/A •Cross-Section: N/A				
<b>Location:</b> Alamdanga Upazila of Chuadanga District	<b>Location:</b> Magura Sadar Upazila of Magura District	Jhenaidah District; Sreepur, Magura Sadar Upazila of Magura District	Lowest: 30 m Highest: 134 m Average: 75 m	103					
TRIBUTARY	DISTRIBUTARY	BRANCH							
Х	X	X	<b>Nature:</b> Meandering						

KUMAR (FARIDPUR-GOPALGANJ) RIVER; BWDB Id: SW-11 Tidal, Seasonal River								
OFFTAKE	OUTFALL	TRAVEL PATH	DESCRIPTION	DISCHARGE	<b>BWDB STATION</b>			
Hilly Area/ River/ Haor/	River/ Haor/ Baor/ Beel/Sea:	Faridpur Sadar, Madhukhali,	Length: 79 km	•Flow Less Months: January-April	•Waterlevel: SW 168- Faridpur, 170-Bhanga			
<b>Baor/ Beel:</b> Padma River	Madaripur Bil-Route	Nagarkanda, Bhanga, Boalmari Upazila of	Width:	•Low Flow Months (Dry Season): N/A	(TDWL), 167-Ibrahimdi, 169-Majurdia (NTWL)			
<b>Location:</b> Faridpur Sadar Upazila of Faridpur District	<b>Location:</b> Muksudpur Upazila of Gopalganj District	Faridpur District; Muksudpur, Kashiani Upazila of Gopalganj District	Lowest: 30 m Highest: 72 m Average: 44 m	•High Flow Months (Monsoon Season): July- September; Approx. Flow: 240 cumec	•Discharge: N/A •Sediment Discharge: N/A •Salinity: SW 167-			
TRIBUTARY	DISTRIBUTARY	BRANCH	Nature:	•River Bank Overflow Due to Normal Flood:	Ibrahimdi, 169-Majurdia •Water Quality: N/A			
Bhubaneswar	Х	Х	Meandering, Flood Flow Slope 7 cm/km	d Yes	•Cross-Section: RMKUMR # 1-9			
		KUMAR (UPPER) Tidal,	) <b>RIVER; BWDB I</b> , Perennial River	d: SW-12				
OFFTAKE	OUTFALL	TRAVEL PATH	DESCRIPTION	DISCHARGE	<b>BWDB STATION</b>			
Hilly Area/ River/ Haor/	River/ Haor/ Baor/		Length: 20 km	•Flow Less Months: N/A •Low Flow Months (Dry	•Waterlevel: SW 187- Tekerhat, 193-Kabirajpur			
<b>Baor/ Beel:</b> Arial Khan River	Beel/Sea: Madaripur Bil-Route	Madaripur Sadar,	Width:	Season): February-April; Approx. Flow: 180 cumec	(TDWL) •Discharge: N/A			
<b>Location:</b> Madaripur Sadar Upazila of Madaripur District	<b>Location:</b> Rajoir Upazila of Madaripur District	Rajoir Upazila of Madaripur District	Lowest: 70 m Highest: 172 m Average: 148 m	•High Flow Months (Monsoon Season): July- September; Approx. Flow: 582 cumec	•Sediment Discharge: N/A •Salinity: SW 187- Tekerhat (TDWL)			
TRIBUTARY	DISTRIBUTARY	BRANCH	Nature:	•River Bank Overflow Due to Normal Flood:	•Water Quality: N/A •Cross-Section: N/A			
x	Х	Х	Meandering	Yes				

	KUMAR (LOWER) RIVER; BWDB Id: SW-13 Tidal, Seasonal River								
OFFTAKE	OUTFALL	TRAVEL PATH	DESCRIPTION	DISCHARGE	<b>BWDB STATION</b>				
Hilly Area/ River/ Haor/ Baor/ Beel:	River/ Haor/ Baor/ Beel/Sea:		Length: 27 km	•Flow Less Months: January-April •Low Flow Months (Dry	•Waterlevel: SW 187- Tekerhat, 189-Amgram,				
Kumar (Upper) River	Arial Khan River	Rajoir, Madaripur Sadar Upazila of	Width:	Season): N/A;	190-Mostafapur, 191- Charmuguria (TDWL)				
<b>Location:</b> Rajoir Upazila of Madaripur District	<b>Location:</b> Madaripur Sadar Upazila of Madaripur District	Madaripur District	Lowest: 55 m Highest: 121 m Average: 60 m	Approx. Flow: 150 cumec •High Flow Months (Monsoon Season): July- September;	•Discharge: N/A •Sediment Discharge: N/A •Salinity: N/A				
TRIBUTARY	DISTRIBUTARY	BRANCH	Nature:	Approx. Flow: 540 cumec •River Bank Overflow	•Water Quality: N/A •Cross-Section: N/A				
X	Bisarkand-Bagda Khal	Х	Meandering	<b>Due to Normal Flood: Yes</b>					
			IVER; BWDB Id: al, Perennial River	SW-14					
OFFTAKE	OUTFALL	TRAVEL PATH	DESCRIPTION	DISCHARGE	<b>BWDB STATION</b>				
Hilly Area/ River/	River/ Haor/ Baor/		Length: 43 km	•Flow Less Months: N/A •Low Flow Months (Dry	•Waterlevel: N/A •Discharge: N/A •Sediment Discharge: N/A				
Haor/ Baor/ Beel: Kapotakshi River	Beel/Sea: Aura Sibsa River	Koyra Upazila of	Width:	Season): February-April; Approx. Flow: 1500 cumec					
<b>Location:</b> Koyra Upazila of Khulna District	<b>Location:</b> Koyra Upazila of Khulna District	Khulna District	Width: Lowest: 37 m Highest: 157 m Average: 45 m	•High Flow Months (Monsoon Season): July- September; Approx. Flow: 5500 cumec •River Bank Overflow	•Salinity: N/A •Water Quality: N/A •Cross-Section: N/A				
TRIBUTARY	DISTRIBUTARY	BRANCH	Nature:	•River Bank Overnow Due to Normal Flood: Yes					
Х	Sakbaria	Х	Meandering						

	KARULIA RIVER; BWDB Id: SW-15 Tidal, Perennial River								
OFFTAKE	OUTFALL	TRAVEL PATH	DESCRIPTION	DISCHARGE	<b>BWDB STATION</b>				
Hilly Area/ River/ Haor/ Baor/ Beel:	River/ Haor/ Baor/ Beel/Sea:		Length: 13 km	•Flow Less Months: N/A •Low Flow Months (Dry	•Waterlevel: N/A •Discharge: N/A				
Kapotakshi River	Minaj River	Paikgachha	Width:	Season): February-April; Approx. Flow: 350 cumec	•Sediment Discharge: N/A				
<b>Location:</b> Paikgachha Upazila of Khulna District	<b>Location:</b> Paikgachha Upazila of Khulna District	Upazila of Khulna District	Lowest: 166 m Highest: 250 m Average: 194 m	•High Flow Months (Monsoon Season): July- September; Approx. Flow: 4500 cumec	•Salinity: N/A •Water Quality: N/A •Cross-Section: N/A				
TRIBUTARY	DISTRIBUTARY	BRANCH	Nature:	•River Bank Overflow Due					
Х	Х	Х	Meandering	to Normal Flood: Yes					
	KANKSHIALI RIVER; BWDB Id: SW-16 Tidal, Perennial River								
OFFTAKE	OUTFALL	TRAVEL PATH	DESCRIPTION	DISCHARGE	<b>BWDB STATION</b>				
Hilly Area/ River/ Haor/ Baor/ Beel: Shapmara-Habra	<b>River/ Haor/ Baor/</b> <b>Beel/Sea:</b> Ichamati-Kalindi		Length: 18 km	•Flow Less Months: N/A •Low Flow Months (Dry Season): February-April;	•Waterlevel: N/A •Discharge: N/A •Sediment Discharge:				
(Khutikkhali) River	River	Assasuni, Kaliganj Upazila	Width:	Approx. Flow: 800 cumec •High Flow Months	N/A •Salinity: N/A				
<b>Location:</b> Assasuni Upazila of Satkhira District	<b>Location:</b> Kaliganj Upazila of Satkhira District	of Satkhira District	Lowest: 49 m Highest: 160 m Average: 80 m	<ul> <li>(Monsoon Season): July-September;</li> <li>Approx. Flow: 2500 cumec</li> <li>•River Bank Overflow Due</li> <li>to Normal Flood: Yes</li> </ul>	•Water Quality: N/A •Cross-Section: N/A				
TRIBUTARY	DISTRIBUTARY	BRANCH	Nature:						
Х	Madar Gang	Х	Meandering						

KAZIBACHA RIVER; BWDB Id: SW-17 Tidal, Perennial River								
OFFTAKE	OUTFALL	TRAVEL PATH	DESCRIPTION	DISCHARGE	<b>BWDB STATION</b>			
Hilly Area/ River/ Haor/ Baor/ Beel:	River/ Haor/ Baor/ Beel/Sea:		Length: 19 km	•Flow Less Months: N/A •Low Flow Months (Dry	•Waterlevel: SW 242- Jalma, 243-Chalna			
Rupsha (Khulna) River	Passur River	Batiaghata, Dacope Upazila of	Width:	Season): February-April; Approx. Flow: 3500 cumec	(TDWL) •Discharge: N/A			
<b>Location:</b> Batiaghata Upazila of Khulna District	<b>Location:</b> Dacope Upazila of Khulna District	Khulna District	Lowest: 530 m Highest: 912 m Average: 721 m	•High Flow Months (Monsoon Season): July- September;	•Sediment Discharge: N/A •Salinity: N/A			
TRIBUTARY	DISTRIBUTARY	BRANCH	Nature:	Approx. Flow: 1600 cumec	•Water Quality: N/A			
Hamkura, Old Passur	Chunkuri, Jhap Jhapia	Х	Meandering	•River Bank Overflow Due to Normal Flood: Yes	•Cross-Section: N/A			
	KAT	AKHALI (NARA Tidal,	IL) RIVER; BW Seasonal River	DB Id: SW-18	4			
OFFTAKE	OUTFALL	TRAVEL PATH	DESCRIPTION	DISCHARGE	<b>BWDB STATION</b>			
Hilly Area/ River/ Haor/ Baor/ Beel:	River/ Haor/ Baor/ Beel/Sea:		Length: 29 km	•Flow Less Months: January-April	•Waterlevel: N/A •Discharge: N/A			
Nabaganga River	Atharbanki River	Kalia Upazila of Narail District;	Width:	•Low Flow Months (Dry Season): N/A;	•Sediment Discharge: N/A			
<b>Location:</b> Kalia Upazila of Narail District	<b>Location:</b> Terokhada Upazila of Khulna District	Narail District; Terokhada Upazila of Khulna District	Lowest: 8 m Highest: 29 m Average: 16 m	<ul> <li>Approx. Flow: 70 cumec</li> <li>High Flow Months</li> <li>(Monsoon Season): July-September;</li> </ul>	•Salinity: N/A •Water Quality: N/A •Cross-Section: N/A			
TRIBUTARY	DISTRIBUTARY	BRANCH	Nature:	Approx. Flow: 504 cumec •River Bank Overflow				
X	Х	Х	Meandering	Due to Normal Flood: Yes				

KATAKHAL (TUNGIPARA) RIVER; BWDB Id: SW-19 Tidal, Seasonal River									
OFFTAKE	OUTFALL	TRAVEL PATH	DESCRIPTION	DISCHARGE	<b>BWDB STATION</b>				
Hilly Area/ River/	River/ Haor/ Baor/		Length: 11.5 km	•Flow Less Months: January-April	•Waterlevel: N/A •Discharge: N/A				
Haor/ Baor/ Beel: Boni Baor	<b>Beel/Sea:</b> Ghagar River	Tungipara Upazila	Width:	•Low Flow Months (Dry	•Sediment Discharge:				
<b>Location:</b> Tungipara Upazila of Gopalganj District	<b>Location:</b> Tungipara Upazila of Gopalganj District	of Gopalganj District	lganj ct Highest: 255 m Average: 132 m	Season): N/A •High Flow Months (Monsoon Season): July- September	N/A •Salinity: N/A •Water Quality: N/A •Cross-Section: N/A				
TRIBUTARY	DISTRIBUTARY	BRANCH	Nature:	•River Bank Overflow Due to Normal Flood:					
Darir Gang	Х	х	Meandering	Yes					
	KALIGANGA (PIROJPUR) RIVER; BWDB Id: SW-20 Tidal, Perennial River								
OFFTAKE	OUTFALL	TRAVEL PATH	DESCRIPTION	DISCHARGE	<b>BWDB STATION</b>				
Hilly Area/ River/ Haor/ Baor/ Beel:	River/ Haor/ Baor/ Beel/Sea:	Nazirpur,	Length: 32 km	•Flow Less Months: N/A •Low Flow Months (Dry Season): February-April;	•Waterlevel: N/A •Discharge: N/A •Sediment Discharge:				
Saildaha River	Kacha River	Nesarabad (Swarupkati),	Width:	Approx. Flow: 5000 cumec	N/A •Salinity: N/A				
<b>Location:</b> Nazirpur Upazila of Pirojpur District	<b>Location:</b> Pirojpur Sadar Upazila of Pirojpur District	Pirojpur Sadar Upazila of Pirojpur District	Lowest: 197 m Highest: 920 m Average: 330 m	•High Flow Months (Monsoon Season): July- September; Approx. Flow: 9000 cumec	•Water Quality: N/A •Cross-Section: N/A				
TRIBUTARY	DISTRIBUTARY	BRANCH	Nature:	•River Bank Overflow Due to Normal Flood:					
Belua, Saildaha	Baleswar	х	Meandering	Yes					

	KIRTONKHOLA RIVER; BWDB Id: SW-21 Tidal, Perennial River								
OFFTAKE	OUTFALL	TRAVEL PATH	DESCRIPTION	DISCHARGE	<b>BWDB STATION</b>				
Hilly Area/ River/ Haor/ Baor/ Beel: Arial Khan River	<b>River/ Haor/ Baor/</b> <b>Beel/Sea:</b> Sugandha River	Barisal Sadar (Kotwali) Upazila	Length: 21 km	•Flow Less Months: N/A •Low Flow Months (Dry	•Waterlevel: SW 18- Barisal (TDWL) •Discharge: N/A				
<b>Location:</b> Barisal Sadar (Kotwali) Upazila of Barisal District	<b>Location:</b> Nalchity Upazila of Jhalokati District	of Barisal District; Nalchity Upazila of Jhalokati District	Width: Lowest: 321 m Highest: 674 m Average: 497 m	Season): February-April •High Flow Months (Monsoon Season): July- September •River Bank Overflow Due to Normal Flood:	•Sediment Discharge: N/A •Salinity: SW 18-Barisal (TDWL) •Water Quality: N/A •Cross-Section: N/A				
TRIBUTARY	DISTRIBUTARY	BRANCH	Nature:	Yes					
X	Khairabad	Х	Meandering						
		KHAIRABAD RI Tidal, I	IVER; BWDB Id: Perennial River	SW-22					
OFFTAKE	OUTFALL	TRAVEL PATH	DESCRIPTION	DISCHARGE	<b>BWDB STATION</b>				
Hilly Area/ River/ Haor/ Baor/ Beel:	<b>River/ Haor/ Baor/</b> <b>Beel/Sea:</b> Burirswar-Payra	Nalchity Upazila of Jhalokati	Length: 41 km	•Flow Less Months: N/A •Low Flow Months (Dry	•Waterlevel: SW 18.1- Bakerganj (TDWL) •Discharge: N/A				
Kirtonkhola River	River	District; Barisal	Width:	Season): February-April	•Sediment Discharge:				
<b>Location:</b> Nalchity Upazila of Jhalokati District	<b>Location:</b> Bakerganj Upazila of Barisal District	Sadar (Kotwali), Bakerganj Upazila of Barisal District	Lowest: 152 m Highest: 411 m Average: 282 m	•High Flow Months (Monsoon Season): July- September •River Bank Overflow	N/A •Salinity: N/A •Water Quality: N/A •Cross-Section: N/A				
TRIBUTARY	DISTRIBUTARY	BRANCH	Nature:	Due to Normal Flood:	CI 055-5000001, 1V/A				
Nehalganj-Rangmatia	Х	Х	Meandering	Yes					

KHOLPETUA RIVER; BWDB Id: SW-23 Tidal, Perennial River									
OFFTAKE	OUTFALL	TRAVEL PATH	DESCRIPTION	DISCHARGE	<b>BWDB STATION</b>				
Hilly Area/ River/	River/ Haor/		Length: 56 km	•Flow Less Months: N/A	•Waterlevel: SW 25- Chapra, 26-Protapnagar (TDWL)				
Haor/ Baor/ Beel: Betna River	<b>Baor/ Beel/Sea:</b> Arpangasia River	Assasuni, Shyamnagar Upazila		•Low Flow Months (Dry Season): February-April	•Discharge: N/A •Sediment Discharge:				
<b>Location:</b> Assasuni Upazila of Satkhira District	<b>Location:</b> Koyra Upazila of Khulna District	of Satkhira District; Koyra Upazila of Khulna District	Width: Lowest: 38 m Highest: 1214 m Average: 550 m	<ul> <li>•High Flow Months (Monsoon Season): July-September</li> <li>•River Bank Overflow Due to Normal Flood: Yes</li> </ul>	<ul> <li>Scument Discharge: N/A</li> <li>Salinity: N/A</li> <li>Water Quality: N/A</li> <li>Cross-Section: KH # 1-</li> </ul>				
TRIBUTARY	DISTRIBUTARY	BRANCH			8				
Kapotakshi. Morirchap- Labangabati, Galghasia (Gutia Khali)	Malancha	X	<b>Nature:</b> Meandering						

	GARAI RIVER; BWDB Id: SW-24 Tidal, Perennial River									
OFFTAKE	OUTFALL	TRAVEL PATH	DESCRIPTION	DISCHARGE	<b>BWDB STATION</b>					
Hilly Area/ River/ Haor/ Baor/ Beel:	River/ Haor/ Baor/ Beel/Sea:	Kushtia Sadar, Khoksa, Kumarkhali	Length: 86 km	•Flow Less Months: N/A •Low Flow Months (Dry	•Waterlevel: SW 99-Garai Railway Bridge, 100- Jonipur, 101.5-Kamarkhali					
Ganga River	Madhumati River	Upazila of Kushtia District; Baliakandi,		Season): February-April; Approx. Flow: 0.06 cumec	Transit, 101-Kamarkhali (NTWL)					
<b>Location:</b> Kushtia Sadar Upazila of Kushtia District	<b>Location:</b> Sreepur Upazila of Magura District	Pangsha Upazila of Rajbari District; Shailkupa Upazila of Jhenaidah District; Sreepur Upazila of Magura District; Madhukhali Upazila of Faridpur District	<b>Width:</b> Lowest: 150 m Highest: 560 m Average: 280 m	(March, SW 99-Garai Railway Bridge) •High Flow Months (Monsoon Season): July- September; Approx. Flow: 8880 cumec (September, SW 99-Garai Railway Bridge)	<ul> <li>Discharge: SW 99-Garai Railway Bridge (NTQ)</li> <li>Sediment Discharge: SW 99-Garai Railway Bridge, 101-Kamarkhali Transit</li> <li>Salinity: SW 101- Kamarkhali</li> </ul>					
TRIBUTARY	DISTRIBUTARY	BRANCH		•River Bank Overflow Due	Water Quality N/A					
Chatra	х	Sirajpur Haor	Nature: Meandering, Flood Flow slope 5 cm/km	ndering, Flow slope	•Water Quality: N/A •Cross-Section: RMG # 1- 13					

GUNKHALI RIVER; BWDB Id: SW-25 Tidal, Perennial River								
OFFTAKE	OUTFALL	TRAVEL PATH	DESCRIPTION	DISCHARGE	<b>BWDB STATION</b>			
Hilly Area/ River/	River/ Haor/ Baor/ Beel/Sea:		Length: 10 km	•Flow Less Months: N/A •Low Flow Months (Dry	•Waterlevel: N/A •Discharge: N/A			
Haor/ Baor/ Beel: Salta River	Deluti River	Dumuria, Paikgachha Upazila	Width:	Season): February-April; Approx. Flow: 150 cumec	•Sediment Discharge: N/A			
<b>Location:</b> Paikgachha Upazila of Khulna District	<b>Location:</b> Paikgachha Upazila of Khulna District	of Khulna District	Lowest: 58 m Highest: 124 m Average: 100 m	•High Flow Months (Monsoon Season): July- September;	•Salinity: N/A •Water Quality: N/A •Cross-Section: N/A			
TRIBUTARY	DISTRIBUTARY	BRANCH	Nature:	Approx. Flow: 4500 cumec •River Bank Overflow				
x	Haria	х	Meandering	Due to Normal Flood: Yes				
	GALG	HASIA (GUTIA K Tidal	HALI) RIVER; B , Seasonal River	SWDB Id: SW-26				
OFFTAKE	OUTFALL	TRAVEL PATH	DESCRIPTION	DISCHARGE	<b>BWDB STATION</b>			
Hilly Area/ River/ Haor/ Baor/ Beel:	River/ Haor/ Baor/ Beel/Sea:		Length: 22 km	•Flow Less Months: January-April	•Waterlevel: SW 256- Habraganj (TDWL)			
Shapmara-Habra (Khutikkhali) River	Kholpetua River	Assasuni, Kaliganj, Shyamnagar Unazila	Width:	•Low Flow Months (Dry Season): N/A	•Discharge: N/A •Sediment Discharge:			
<b>Location:</b> Assasuni Upazila of Satkhira District	<b>Location:</b> Assasuni Upazila of Satkhira District	Shyamnagar Upazila of Satkhira District	Lowest: 10 m Highest: 137 m Average: 22 m	•High Flow Months (Monsoon Season): July- September; Approx. Flow: 600 cumec	N/A •Salinity: N/A •Water Quality: N/A •Cross-Section: N/A			
TRIBUTARY	DISTRIBUTARY	BRANCH	Nature:	•River Bank Overflow Due to Normal Flood: Yes				
X	Х	Х	Meandering					

	GULISAKHALI RIVER; BWDB Id: SW-27 Tidal, Perennial River								
OFFTAKE	OUTFALL	TRAVEL PATH	DESCRIPTION	DISCHARGE	<b>BWDB STATION</b>				
Hilly Area/ River/ Haor/ Baor/ Beel:	<b>River/ Haor/ Baor/</b> <b>Beel/Sea:</b> Burirswar-Payra	Mirzaganj, Patuakhali Sadar	Length: 23 km	•Flow Less Months: N/A •Low Flow Months (Dry Season): February-April	•Waterlevel: N/A •Discharge: N/A •Sediment Discharge:				
Burirswar-Payra River	River	Upazila of Patuakhali District:	Width:	•High Flow Months	N/A				
<b>Location:</b> Mirzaganj Upazila of Patuakhali District	<b>Location:</b> Barguna Sadar Upazila of Barguna District	Amtali, Barguna Sadar Upazila of Barguna District	Lowest: 65 m Highest: 226 m Average: 145 m	(Monsoon Season): July- September; Approx. Flow: 650 cumec •River Bank Overflow	•Salinity: N/A •Water Quality: N/A •Cross-Section: N/A				
TRIBUTARY	DISTRIBUTARY	BRANCH	Nature:	<b>Due to Normal Flood:</b> Yes					
X	Х	Х	Meandering						
		GHAGAR RIVE Tidal, Pe	R; BWDB Id: SV rennial River	N-28					
OFFTAKE	OUTFALL	TRAVEL PATH	DESCRIPTION	DISCHARGE	<b>BWDB STATION</b>				
Hilly Area/ River/ Haor/ Baor/ Beel:	River/ Haor/ Baor/ Beel/Sea:	Agailjhara Upazila of Barisal District;	Length: 32 km	•Flow Less Months: N/A •Low Flow Months (Dry	•Waterlevel: N/A •Discharge: N/A				
Bisarkand-Bagda Khal River	Saildaha River	Kotalipara, Tungipara Upazila	Width:	Season): February-April •High Flow Months	•Sediment Discharge: N/A				
<b>Location:</b> Agailjhara Upazila of Barisal District	<b>Location:</b> Chitalmari Upazila of Bagerhat District	of Gopalganj District; Chitalmari Upazila of Bagerhat District	Lowest: 12 m Highest: 175 m Average: 72 m	(Monsoon Season): July- September •River Bank Overflow Due to Normal Flood:	•Salinity: N/A •Water Quality: N/A •Cross-Section: N/A				
TRIBUTARY	DISTRIBUTARY	BRANCH	Nature:	Yes					
Chatkhali	X	Х	Meandering						

	GHASIAKHALI RIVER; BWDB Id: SW-29 Tidal, Perennial River								
OFFTAKE	OUTFALL	TRAVEL PATH	DESCRIPTION	DISCHARGE	<b>BWDB STATION</b>				
Hilly Area/ River/ Haor/ Baor/ Beel:	River/ Haor/ Baor/ Beel/Sea:	Morrelganj Upazila	Length: 24 km	•Flow Less Months: N/A •Low Flow Months (Dry Season): February-April	•Waterlevel: N/A •Discharge: N/A •Sediment Discharge:				
Daratana-Poylahara River	Baleswar River	of Bagerhat District; Zianagar	Width:	•High Flow Months	N/A				
<b>Location:</b> Morrelganj Upazila of Bagerhat District	<b>Location:</b> Zianagar Upazila of Pirojpur District	Upazila of Pirojpur District	pur Lowest: 400 m Highest: 885 m Average: 448 m	<ul> <li>(Monsoon Season): July-September</li> <li>•River Bank Overflow</li> <li>Due to Normal Flood:</li> </ul>	•Salinity: N/A •Water Quality: N/A •Cross-Section: N/A				
TRIBUTARY	DISTRIBUTARY	BRANCH	Nature:	Yes					
Panguchhi	Х	Х	Meandering						
			ER; BWDB Id: SV	V-30					
			al, Seasonal River						
OFFTAKE	OUTFALL	TRAVEL PATH	DESCRIPTION	DISCHARGE	<b>BWDB STATION</b>				
Hilly Area/ River/ Haor/ Baor/ Beel:	River/ Haor/ Baor/ Beel/Sea:		Length: 23 km	•Flow Less Months: January-April	•Waterlevel: N/A •Discharge: N/A				
Sirajpur Haor River	Garai River	Pangsha,	Width:	•Low Flow Months (Dry Season): N/A	•Sediment Discharge: N/A				
<b>Location:</b> Pangsha Upazila of Rajbari District	<b>Location:</b> Baliakandi Upazila of Rajbari District	Baliakandi Upazila of Rajbari District	Lowest: 9 m Highest: 24 m Average: 14 m	<ul> <li>High Flow Months (Monsoon Season): July- September •River Bank Overflow Due to Normal Flood: </li> </ul>	•Salinity: N/A •Water Quality: N/A •Cross-Section: N/A				
TRIBUTARY	DISTRIBUTARY	BRANCH	Nature:	Yes					
x	Х	х	Meandering						

	CHUNKURI RIVER; BWDB Id: SW-31 Tidal, Perennial River					
OFFTAKE	OUTFALL	TRAVEL PATH	DESCRIPTION	DISCHARGE	<b>BWDB STATION</b>	
Hilly Area/ River/ Haor/ Baor/ Beel:	River/ Haor/ Baor/ Beel/Sea:		Length: 5 km	•Flow Less Months: N/A •Low Flow Months (Dry	•Waterlevel: N/A •Discharge: N/A	
Kazibacha River	Dhaki River	Dacope Upazila of	Width:	Season): February-April •High Flow Months	•Sediment Discharge: N/A	
<b>Location:</b> Dacope Upazila of Khulna District	<b>Location:</b> Dacope Upazila of Khulna District	Khulna District	Lowest: 230 m Highest: 412 m Average: 324 m	(Monsoon Season): July- September •River Bank Overflow	•Salinity: N/A •Water Quality: N/A •Cross-Section: N/A	
TRIBUTARY	DISTRIBUTARY	BRANCH	Nature:	<b>Due to Normal Flood:</b> Yes		
x	Х	Х	Meandering			
	CH	IANDANA-BARAS Tidal,	IA RIVER; BWDF Seasonal River	3 Id: SW-32		
OFFTAKE	OUTFALL	TRAVEL PATH	DESCRIPTION	DISCHARGE	<b>BWDB STATION</b>	
Hilly Area/ River/ Haor/ Baor/ Beel:	River/ Haor/ Baor/ Beel/Sea:	Rajbari Sadar, Pangsha, Baliakandi	Length: 125 km	•Flow Less Months: January-April	•Waterlevel: SW 91.2- Mahendrapur, 51A-	
Ganga River	Madhumati River	Upazila of Rajbari District; Madhukhali,	****	•Low Flow Months (Dry Season): N/A	Chandana Railway Bridge, 51-Ramdia, 52-	
<b>Location:</b> Rajbari Sadar Upazila of Rajbari District	<b>Location:</b> Kashiani Upazila of Gopalganj District	Boalmari, Alfadanga Upazila of Faridpur District; Kashiani Upazila of Gopalganj District	Width: Lowest: 10 m Highest: 320 m Average: 40 m	•High Flow Months (Monsoon Season): July- September; Approx. Flow: 52.6 cumec (August, SW 51A-	Ghasepur, 327- Boalmari (NTWL) •Discharge: N/A •Sediment Discharge: N/A	
TRIBUTARY	DISTRIBUTARY	BRANCH	Nature:	Chandana Railway Bridge) •River Bank Overflow	•Salinity: N/A •Water Quality: N/A	
Х	Х	Х	Meandering, Flood Flow Slope 3 cm/km	<b>Due to Normal Flood:</b> Yes	•Cross-Section: N/A	

	CHATKHALI RIVER; BWDB Id: SW-33 Tidal, Seasonal River						
OFFTAKE	OUTFALL	TRAVEL PATH	DESCRIPTION	DISCHARGE	<b>BWDB STATION</b>		
Hilly Area/ River/ Haor/ Baor/ Beel:	River/ Haor/ Baor/ Beel/Sea:		Length: 18 km	•Flow Less Months: January-April	•Waterlevel: N/A •Discharge: N/A		
Boni Baor	Ghagar River	Tungipara, Gopalganj	Width:	•Low Flow Months (Dry Season): N/A	•Sediment Discharge: N/A		
<b>Location:</b> Tungipara Upazila of Gopalganj District	<b>Location:</b> Kotalipara Upazila of Gopalganj District	sadar, Kotalipara Upazila of Gopalganj District	Lowest: 14 m Highest: 55 m Average: 46 m	•High Flow Months (Monsoon Season): July-September •River Bank	•Salinity: N/A •Water Quality: N/A •Cross-Section: N/A		
TRIBUTARY	DISTRIBUTARY	Division Nature.		Overflow Due to			
X	Х	Х	Meandering	Normal Flood: Yes			
	СН	ITRA (CHUADANGA) Tidal, Per	) RIVER; BWDB I ennial River	d: SW-34			
OFFTAKE	OUTFALL	TRAVEL PATH	DESCRIPTION	DISCHARGE	<b>BWDB STATION</b>		
Hilly Area/ River/ Haor/ Baor/ Beel:	River/ Haor/ Baor/ Beel/Sea:	Damurhuda, Chuadanga Sadar of Chuadanga	Length: 172 km	•Flow Less Months: N/A	•Waterlevel: SW 54- Kaliganj (NTWL), 55-		
Ichamati-Kalindi River	Atai River	District; Kotchandpur, Jhenaidah Sadar, Kaliganj		•Low Flow Months (Dry Season):	Khator Magura, 55.1- Ratandanga, 56.1-Narail,		
<b>Location:</b> Damurhuda Upazila of Chuadanga District	<b>Location:</b> Abhaynagar Upazila of Jessore District	of Jhenaidah District; Bagherpara, Abhaynagar and Kotwali Thana of Jessore District; Shalikha of Magura District; Kalia, Narail Sadar of Narail	Width: Lowest: 20 m Highest: 218 m Average: 53 m	February-April •High Flow Months (Monsoon Season): July-September •River Bank Overflow Due to	56-Gobrahat (TDWL) •Discharge: SW 54- Kaliganj (NTQ) •Sediment Discharge: N/A •Salinity: N/A		
TRIBUTARY	DISTRIBUTARY	BRANCH	Nature:	Normal Flood: Yes •Highest Tidal range	•Water Quality: N/A •Cross-Section:		
Fatki	Afra	X	Meandering, Flood Flow Slope 3 cm/km	1.5 m	RMCHT # 1-21		

JHAP JHAPIA RIVER; BWDB Id: SW-35 Tidal, Perennial River						
OFFTAKE	OUTFALL	TRAVEL PATH	DESCRIPTION	DISCHARGE	<b>BWDB STATION</b>	
Hilly Area/ River/ Haor/ Baor/ Beel:	River/ Haor/ Baor/ Beel/Sea:		Length: 9 km	•Flow Less Months: N/A •Low Flow Months (Dry	•Waterlevel: N/A •Discharge: N/A	
Kazibacha River	Badurgachha River	Dacope, Batiaghata,	Width:	Season): February-April; Approx. Flow: 250 cumec	•Sediment Discharge: N/A	
<b>Location:</b> Dacope Upazila of Khulna District	<b>Location:</b> Paikgachha Upazila of Khulna District	Paikgachha Upazila of Khulna District	azila Lowest: 150 m trict Highest: 355 m Average: 180 m	•High Flow Months (Monsoon Season): July- September; Approx. Flow: 10500 cumec	•Salinity: N/A •Water Quality: N/A •Cross-Section: N/A	
TRIBUTARY	DISTRIBUTARY	BRANCH	Nature:	•River Bank Overflow		
X	Х	X	Meandering	<b>Due to Normal Flood:</b> Yes		
			R; BWDB Id: SV Seasonal River	N-36		
OFFTAKE	OUTFALL	TRAVEL PATH	DESCRIPTION	DISCHARGE	<b>BWDB STATION</b>	
Hilly Area/ River/ Haor/ Baor/ Beel:	River/ Haor/ Baor/	17 11 ' ' 11 ' ' 1 (	Length: 34 km	•Flow Less Months: January-April	•Waterlevel: SW 300- Gaurnadi (TDWL)	
Arial Khan River	Beel/Sea: Arial Khan River	Kalkini Upazila of Madaripur District;	Width:	•Low Flow Months (Dry Season): N/A	•Discharge: N/A •Sediment Discharge:	
<b>Location:</b> Kalkini Upazila of Madaripur District	<b>Location:</b> Gaurnadi Upazila of Barisal District	Upazila of Barisal District	Lowest: 45 m Highest: 64 m Average: 55 m	•High Flow Months (Monsoon Season): July- September •River Bank Overflow	N/A •Salinity: N/A •Water Quality: N/A •Cross-Section: N/A	
TRIBUTARY	DISTRIBUTARY	BRANCH	Nature: Meandering	<b>Due to Normal Flood:</b> Yes		
Х	Nunda-Otra	Х				

	TIAKHALI RIVER; BWDB Id: SW-37 Tidal, Seasonal River						
OFFTAKE	OUTFALL	TRAVEL PATH	DESCRIPTION	DISCHARGE	<b>BWDB STATION</b>		
Hilly Area/ River/ Haor/ Baor/ Beel:	River/ Haor/ Baor/ Beel/Sea:	A	Length: 38 km	•Flow Less Months: January-April	•Waterlevel: N/A •Discharge: N/A		
Tiakhali Don Khal	Andarmanick River	Amtali Upazila of Barguna District;	Width:	•Low Flow Months (Dry Season): N/A	•Sediment Discharge: N/A		
<b>Location:</b> Amtali Upazila of Barguna District	<b>Location:</b> Kalapara Upazila of Patuakhali District	Kalapara Upazila of Patuakhali DistrictLowest: 5 m Highest: 600 m Average: 110 m•High (Mo Sep		(Monsoon Season): July-	•Salinity: N/A •Water Quality: N/A •Cross-Section: N/A		
TRIBUTARY	DISTRIBUTARY	BRANCH	Nature:	Due to Normal Flood:			
X	Х	Х	Meandering	Yes			
			; BWDB Id: SW rennial River	-38			
OFFTAKE	OUTFALL	TRAVEL PATH	DESCRIPTION	DISCHARGE	<b>BWDB STATION</b>		
Hilly Area/ River/	River/ Haor/ Baor/		Length: 14 km	•Flow Less Months: N/A •Low Flow Months (Dry	•Waterlevel: N/A •Discharge: N/A		
Haor/ Baor/ Beel: Chunkuri River	Beel/Sea: Sibsa River			Season): February-April;	•Sediment Discharge:		
<b>Location:</b> Dacope Upazila of Khulna District	<b>Location:</b> Dacope Upazila of Khulna District	Dacope Upazila of Khulna District	Width: Lowest: 224 m Highest: 800 m Average: 300 m	Approx. Flow: 300 cumec •High Flow Months (Monsoon Season): July- September; Approx. Flow: 12000 cumec	N/A •Salinity: N/A •Water Quality: N/A •Cross-Section: N/A		
TRIBUTARY	DISTRIBUTARY	BRANCH	Nature:	•River Bank Overflow Due to Normal Flood:			
Х	Х	Х	Meandering	Yes			

TETULIA (BARISAL) RIVER; BWDB Id: SW-39 Tidal, Perennial River							
OFFTAKE	OUTFALL	TRAVEL PATH	DESCRIPTION	DISCHARGE	<b>BWDB STATION</b>		
Hilly Area/ River/ Haor/ Baor/ Beel: Meghna Estuary	<b>River/ Haor/</b> <b>Baor/ Beel/Sea:</b> Bay of Bengal	Bhola Sadar, Burhanuddin, Lalmohan, Char Fasson of Bhola; Barisal Sadar	Length: 131 km Width:	•Flow Less Months: N/A •Low Flow Months (Dry Season):	•Waterlevel: SW 288.4-Bhola Kheyaghat, 288.3-Tongibari, 289-Dhulia, 289.3-Nimdi, 290- Dashmunia, 290.1-Char Biswas,		
<b>Location:</b> Bhola Sadar Upazila of Bhola District	<b>Location:</b> Galachipa Upazila of Patuakhali District	(Kotwali), Bakerganj, Mehendiganj of Barisal; Galachipa, Bauphal, Dashmina of Patuakhali	Lowest: 2207 m Highest: 4494 m Average: 3981 m	February-April •High Flow Months (Monsoon Season): July-September •River Bank	290.5-Rangabali (TDWL), 340- Kazipara (NTWL) •Discharge: SW 340-Kazipara (NTQ) •Sediment Discharge: N/A		
TRIBUTARY	DISTRIBUTARY	BRANCH	Nature:	<b>Overflow Due to</b>	•Salinity: N/A		
Arial Khan	Lohalia	N/A	Braided	Normal Flood: Yes	•Water Quality: N/A •Cross-Section: RMTL # 1-12		
	TE	LIGANGA-GHENGI Tidal,	RAIL RIVER; B Perennial River	WDB Id: SW-40			
OFFTAKE	OUTFALL	TRAVEL PATH	DESCRIPTION	DISCHARGE	<b>BWDB STATION</b>		
Hilly Area/ River/ Haor/	River/ Haor/		Length: 25 km	•Flow Less Months: N/A	•Waterlevel: N/A •Discharge: N/A		
Baor/ Beel: Haparkhali River	Baor/ Beel/Sea: Bhadra River	Dumuria, Paikgachha	Width:	•Low Flow Months (Dry Season):	•Sediment Discharge: N/A •Salinity: N/A		
<b>Location:</b> Dumuria Upazila of Khulna District	<b>Location:</b> Paikgachha Upazila of Khulna District	Upazila of Khulna District	Lowest: 72 m Highest: 564 m Average: 158 m	February-April •High Flow Months (Monsoon Season): July-September	•Water Quality: N/A •Cross-Section: N/A		
TRIBUTARY	DISTRIBUTARY	BRANCH	Nature:	•River Bank Overflow Due to			
X	Х	Х	Meandering	Normal Flood: Yes			

DARATANA-POYLAHARA RIVER; BWDB Id: SW-41 Tidal, Perennial River							
OFFTAKE	OUTFALL	TRAVEL PATH	DESCRIPTION	DISCHARGE	<b>BWDB STATION</b>		
Hilly Area/ River/ Haor/ Baor/ Beel: Bhairab (Bagerhat)	River/ Haor/ Baor/ Beel/Sea:	Bagerhat Sadar,	Length: 17 km	•Flow Less Months: N/A •Low Flow Months (Dry Season): February-April	•Waterlevel: SW 1- Bagerhat (TDWL) •Discharge: N/A		
River	Ghasiakhali River	Rampal, Morrelganj	Width:	•High Flow Months	•Sediment Discharge:		
<b>Location:</b> Bagerhat Sadar Upazila of Bagerhat District	<b>Location:</b> Morrelganj Upazila of Bagerhat District	Upazila of Bagerhat District Lowest: 130 m Highest: 600 m Average: 286 m (Mo Sept •Riv Due		<ul> <li>(Monsoon Season): July-September</li> <li>•River Bank Overflow</li> <li>Due to Normal Flood:</li> </ul>	N/A •Salinity: N/A •Water Quality: N/A •Cross-Section: N/A		
TRIBUTARY	DISTRIBUTARY	BRANCH	Nature:	Yes			
Putimari	X	Х	Meandering				
	DA	ARIR GANG RIV Tidal, Se	<b>ER; BWDB Id: S</b> asonal River	SW-42			
OFFTAKE	OUTFALL	TRAVEL PATH	DESCRIPTION	DISCHARGE	<b>BWDB STATION</b>		
Hilly Area/ River/ Haor/ Baor/ Beel:	River/ Haor/ Baor/ Beel/Sea:		Length: 11.5 km	•Flow Less Months: January-April	•Waterlevel: N/A •Discharge: N/A		
Chatkhali River	Katakhal (Tungipara) River	Tungipara Upazila of Gopalganj	Width:	•Low Flow Months (Dry Season): N/A High Flow Months	•Sediment Discharge: N/A		
<b>Location:</b> Tungipara Upazila of Gopalganj District	<b>Location:</b> Tungipara Upazila of Gopalganj District	District District Lowest: 35 m Highest: 82 m Average: 55 m	<ul> <li>High Flow Months (Monsoon Season): July- September</li> <li>River Bank Overflow</li> </ul>	•Salinity: N/A •Water Quality: N/A •Cross-Section: N/A			
TRIBUTARY	DISTRIBUTARY	BRANCH	Nature:	<b>Due to Normal Flood:</b> Yes			
X	X	Х	Meandering				

DELUTI RIVER; BWDB Id: SW-43 Tidal, Perennial River						
OFFTAKE	OUTFALL	TRAVEL PATH	DESCRIPTION	DISCHARGE	<b>BWDB STATION</b>	
J	River/ Haor/ Baor/ Beel/Sea:		Length: 8 km	•Flow Less Months: N/A •Low Flow Months (Dry	•Waterlevel: N/A •Discharge: N/A	
Bhadra River	Sibsa River	Paikgachha Upazila	Width:	Season): February-April; Approx. Flow: 250 cumec	•Sediment Discharge: N/A	
<b>Location:</b> Paikgachha Upazila of Khulna District	<b>Location:</b> Paikgachha Upazila of Khulna District	of Khulna District	of Khulna District Lowest: 146 m Highest: 344 m Average: 158 m	•High Flow Months (Monsoon Season): July- September; Approx. Flow: 4500 cumec	•Salinity: N/A •Water Quality: N/A •Cross-Section: N/A	
TRIBUTARY	DISTRIBUTARY	BRANCH	Nature:	•River Bank Overflow		
Gunkhali	х	х	Meandering	<b>Due to Normal Flood:</b> Yes		
	]	NUNDA-OTRA R Non-tidal	IVER; BWDB Id I, Seasonal River	: SW-44		
OFFTAKE	OUTFALL	TRAVEL PATH	DESCRIPTION	DISCHARGE	<b>BWDB STATION</b>	
Hilly Area/ River/ Haor/ Baor/ Beel:	River/ Haor/ Baor/ Beel/Sea:	Gaurnadi,	Length: 19 km	•Flow Less Months: January-April	•Waterlevel: N/A •Discharge: N/A	
Tarki River	Shaynda River	Agailjhara, Wazirpur,	Width: Lowest: 23 m	•Low Flow Months (Dry Season): N/A	•Sediment Discharge: N/A	
<b>Location:</b> Gaurnadi Upazila of Barisal District	<b>Location:</b> Banaripara Upazila of Barisal District	Banaripara Upazila of Barisal District	Highest: 23 m Highest: 67 m Average: 38 m	•High Flow Months (Monsoon Season): July- September	•Salinity: N/A •Water Quality: N/A •Cross-Section: N/A	
			Natura	•River Bank Overflow		
TRIBUTARY	DISTRIBUTARY	BRANCH	Nature:	Due to Normal Flood:		

	NABAGANGA RIVER; BWDB Id: SW-45 Tidal, Perennial River								
OFFTAKE	OUTFALL	TRAVEL PATH	DESCRIPTION	DISCHARGE	<b>BWDB STATION</b>				
Hilly Area/ River/ Haor/ Baor/ Beel: Mathabhanga River	<b>River/ Haor/</b> <b>Baor/ Beel/Sea:</b> Atai River	Chuadanga Sadar Upazila of Chuadanga District; Harinakunda, Jhenaidah Sadar Upazila of Jhenaidah District;	Length: 214 km	•Flow Less Months: N/A •Low Flow Months (Dry Season): February- April	•Waterlevel: SW 215- Jhenaidah, 216-Magura, 216A-Magura (Changed Channel) (NTWL), 217-Kala Chandpur, 217A-Lohagara, 218-Bardia, 219-Gazirhat				
Location: Chuadanga Sadar Upazila of Chuadanga District	<b>Location:</b> Abhaynagar Upazila of Jessore District	Magura Sadar Upazila of Magura District; Lohagara, Narail Sadar, Kalia Upazila of Narail District; Dighalia Upazila of Khulna District; Abhaynagar Upazila of Jessore District	<b>Width:</b> Lowest: 24 m Highest: 409 m Average: 85 m	<ul> <li>High Flow Months (Monsoon Season): July-September</li> <li>River Bank Overflow Due to Normal Flood: Yes</li> </ul>	<ul> <li>(TDWL)</li> <li>•Discharge: SW 216A- Magura (Changed Channel) (NTQ)</li> <li>•Sediment Discharge: N/A</li> <li>•Salinity: SW 215-Jhenaidah, 216-Magura, 219-Gazirhat</li> </ul>				
TRIBUTARY	DISTRIBUTARY	BRANCH	Nature:		•Water Quality: N/A				
Kumar (Chuadanga)	Fatki, Katakhali (Narail)	Х	Meandering, Flood Flow Slope 4 cm/km		•Cross-Section: RMNGA # 1-8				

	NARIA KHAL RIVER; BWDB Id: SW-46 Non-tidal, Seasonal River							
OFFTAKE	OUTFALL	TRAVEL PATH	DESCRIPTION	DISCHARGE	<b>BWDB STATION</b>			
Hilly Area/ River/ Haor/ Baor/ Beel: Padma River	<b>River/ Haor/ Baor/</b> <b>Beel/Sea:</b> Garai River		Length: 13 km	<ul> <li>•Flow Less Months: January-April</li> <li>•Low Flow Months (Dry Season): N/A</li> </ul>	•Waterlevel: N/A •Discharge: N/A •Sediment Discharge:			
		Naria, Shariatpur		•High Flow Months	N/A			
<b>Location:</b> Naria Upazila of Shariatpur District	<b>Location:</b> Shariatpur Sadar Upazila of Shariatpur District	Naria, Shariatpur Sadar Upazila of Shariatpur District	Width: Lowest: 21 m Highest: 55 m Average: 48 m	<ul> <li>(Monsoon Season): July-September</li> <li>•River Bank Overflow</li> <li>Due to Normal Flood: Yes</li> </ul>	•Salinity: N/A •Water Quality: N/A •Cross-Section: N/A			
TRIBUTARY	DISTRIBUTARY	BRANCH	Nature:					
Х	х	Х	Straight					

	NEHALGANJ-RANGMATIA RIVER; BWDB Id: SW-47 Tidal, Perennial River								
OFFTAKE	OUTFALL	TRAVEL PATH	DESCRIPTION	DISCHARGE	<b>BWDB STATION</b>				
Hilly Area/ River/ Haor/ Baor/ Beel:	River/ Haor/ Baor/ Beel/Sea:	Mehendiganj,	Length: 32 km	•Flow Less Months: N/A •Low Flow Months (Dry Season): February-April	•Waterlevel: SW 288.3- Tongibari (TDWL) •Discharge: N/A				
Arial khan River	Khairabad River	Barisal Sadar (Kotwali),	Width:	•High Flow Months (Monsoon Season): July-	•Sediment Discharge:				
<b>Location:</b> Mehendiganj Upazila of Barisal District	<b>Location:</b> Bakerganj Upazila of Barisal District	Bakerganj Upazila of Barisal District Lowest: 98 m Highest: 446 m Average: 177 m		September •River Bank Overflow Due to Normal Flood:	N/A •Salinity: N/A •Water Quality: N/A •Cross-Section: N/A				
TRIBUTARY	DISTRIBUTARY	BRANCH	Nature:	Yes					
X	Pandab	X	Meandering						
	]	PATUAKHALI RI Tidal, Po	VER; BWDB Id: erennial River	SW-48					
OFFTAKE	OUTFALL	TRAVEL PATH	DESCRIPTION	DISCHARGE	<b>BWDB STATION</b>				
Hilly Area/ River/ Haor/ Baor/ Beel:	River/ Haor/ Baor/ Beel/Sea:		Length: 11 km	•Flow Less Months: N/A •Low Flow Months (Dry Season): February-April	•Waterlevel: N/A •Discharge: N/A •Sediment Discharge:				
Lohalia River	Burirswar-Payra River	Patuakhali Sadar, Mirzaganj Upazila	Width:	•High Flow Months (Monsoon Season): July-	•Selinity: N/A				
<b>Location:</b> Patuakhali Sadar Upazila of Patuakhali District	<b>Location:</b> Mirzaganj Upazila of Patuakhali District	of Patuakhali District	Lowest: 174 m Highest: 347 m Average: 250 m	•River Bank Overflow Due to Normal Flood: Yes	•Water Quality: N/A •Cross-Section: N/A				
TRIBUTARY	DISTRIBUTARY	BRANCH	Nature:						
x	Х	Х	Meandering						

PUTIMARI RIVER; BWDB Id: SW-49 Tidal, Seasonal River								
OFFTAKE	OUTFALL	TRAVEL PATH	DESCRIPTION	DISCHARGE	<b>BWDB STATION</b>			
Hilly Area/ River/ Haor/ Baor/ Beel: Bishnu-Kumarkhali	<b>River/ Haor/ Baor/</b> <b>Beel/Sea:</b> Daratana-Poylahara	Length: 15 km	•Flow Less Months: January-April •Low Flow Months (Dry	•Waterlevel: N/A •Discharge: N/A •Sediment Discharge:				
River	River	Bagerhat Sadar, Rampal Upazila of	Width:	Season): N/A	N/A			
<b>Location:</b> Bagerhat Sadar Upazila of Bagerhat District	<b>Location:</b> Bagerhat Sadar Upazila of Bagerhat District	Bagerhat District	Lowest: 15 m Highest: 112 m Average: 50 m	<sup>n</sup> September	•Salinity: N/A •Water Quality: N/A •Cross-Section: N/A			
TRIBUTARY	DISTRIBUTARY	BRANCH	Nature:					
X	Х	Х	Meandering					
	(	OLD PASSUR RIV Tidal, Per	ER; BWDB Id: S rennial River	SW-50				
OFFTAKE	OUTFALL	TRAVEL PATH	DESCRIPTION	DISCHARGE	<b>BWDB STATION</b>			
Hilly Area/ River/ Haor/ Baor/ Beel:	River/ Haor/ Baor/	Khulna Sadar,	Length: 35 km	•Flow Less Months: N/A	•Waterlevel: N/A •Discharge: N/A •Sediment Discharge: N/A •Salinity: N/A •Water Quality: N/A •Cross-Section: N/A			
Rupsha (Khulna) River	Beel/Sea: Kazibacha River	Rupsha, Batiaghata Dacope Upazila of Khulna District;	Width:	•Low Flow Months (Dry Season): February-April				
<b>Location:</b> Khulna Sadar Upazila of Khulna District	<b>Location:</b> Dacope Upazila of Khulna District	Khulna District; Fakirhat, Rampal Upazila of Bagerhat District	Lowest: 21 m Highest: 147 m Average: 30 m	<ul> <li>High Flow Months</li> <li>(Monsoon Season): July-September</li> <li>River Bank Overflow</li> </ul>				
TRIBUTARY	DISTRIBUTARY	BRANCH	Nature:	<b>Due to Normal Flood:</b> Yes				
X	х	х	Meandering					

PASSUR RIVER; BWDB Id: SW-51 Tidal, Perennial River								
OFFTAKE	OUTFALL	TRAVEL PATH	DESCRIPTION	DISCHARGE	<b>BWDB STATION</b>			
Hilly Area/ River/ Haor/ Baor/ Beel:	River/ Haor/ Baor/ Beel/Sea:	Khulas Sadar Daara	Length: 104 km	•Flow Less Months: N/A	•Waterlevel: SW 243- Chalna, 244-Mongla			
Kazibacha River	Bay of Bengal	Khulna Sadar, Dacope Upazila of Khulna	Width:	•Low Flow Months (Dry Season):	(TDWL) •Discharge: N/A			
<b>Location:</b> Khulna Sadar Upazila of Khulna District	<b>Location:</b> Dacope Upazila of Khulna District	District; Mongla, Rampal Upazila of Bagerhat District	Lowest: 690 m Highest: 2112 m Average: 1164 m	February-April •High Flow Months (Monsoon Season): July-September •River Bank Overflow	•Sediment Discharge: N/A •Salinity: SW 243- Chalna, 244-Mongla •Water Quality: N/A			
TRIBUTARY	DISTRIBUTARY	BRANCH	Noturo	Due to Normal Flood:	•Cross-Section: RMRP			
Sibsa, Mongla, Kazibacha	Х	Х		Yes	# 8-21			
		PANDAB RIVER; Tidal, Pere	BWDB Id: SW-5 nnial River	2				
OFFTAKE	OUTFALL	TRAVEL PATH	DESCRIPTION	DISCHARGE	<b>BWDB STATION</b>			
Hilly Area/ River/ Haor/ Baor/ Beel:	River/ Haor/ Baor/ Beel/Sea:		Length: 29 km	•Flow Less Months: N/A	•Waterlevel: N/A •Discharge: N/A			
Nehalganj- Rangmatia River	Burirswar-Payra River	Bakerganj Upazila of Barisal District; Dumki Upazila of Patuakhali	Width:	•Low Flow Months (Dry Season):	•Sediment Discharge: N/A •Salinity: N/A			
<b>Location:</b> Bakerganj Upazila of Barisal District	<b>Location:</b> Bakerganj Upazila of Barisal District	Upazila of Patuakhali District	Lowest: 62 m Highest: 687 m Average: 158 m	February-April •High Flow Months (Monsoon Season): July-September	•Water Quality: N/A •Cross-Section: N/A			
TRIBUTARY	DISTRIBUTARY	BRANCH	Nature:	•River Bank Overflow Due to Normal Flood:				
X	Х	Х	Meandering	Yes				

PANGUCHHI RIVER; BWDB Id: SW-53 Tidal, Seasonal River									
OFFTAKE	OUTFALL	TRAVEL PATH	DESCRIPTION	DISCHARGE	<b>BWDB STATION</b>				
Hilly Area/ River/ Haor/ Baor/ Beel:	River/ Haor/ Baor/ Beel/Sea:	Kachua,	Length: 24 km	•Flow Less Months: January-April	•Waterlevel: N/A •Discharge: N/A				
Baleswar River	Ghasiakhali River	Morrelganj	Width:	•Low Flow Months (Dry Season): N/A	•Sediment Discharge: N/A				
<b>Location:</b> Morrelganj Upazila of Bagerhat District	<b>Location:</b> Morrelganj Upazila of Bagerhat District	Upazila of Bagerhat District	Lowest: 9 m Highest: 34 m Average: 18 m	•High Flow Months (Monsoon Season): July- September	•Salinity: N/A •Water Quality: N/A •Cross-Section: N/A				
TRIBUTARY	DISTRIBUTARY	BRANCH	Nature:	•River Bank Overflow Due to Normal Flood: Yes					
X	Х	Х	Meandering						
			VER; BWDB Id: S Il, Seasonal River	SW-54					
OFFTAKE	OUTFALL	TRAVEL PATH	DESCRIPTION	DISCHARGE	<b>BWDB STATION</b>				
Hilly Area/ River/ Haor/ Baor/ Beel:	River/ Haor/ Baor/ Beel/Sea:	Madaripur Sadar, Kalkini Upazila	Length: 40 km	•Flow Less Months: January-April	•Waterlevel: SW 323- Abupur (TDWL)				
Arial Khan River	Arial Khan River	of Madaripur District; Naria,	Width:	•Low Flow Months (Dry Season): N/A	•Discharge: N/A •Sediment Discharge:				
<b>Location:</b> Zajira Upazila of Shariatpur District	<b>Location:</b> Madaripur Sadar Upazila of Madaripur District	Shariatpur, Zajira Upazila of Shariatpur District	Lowest: 14 m Highest: 73 m Average: 48 m	<ul> <li>High Flow Months (Monsoon Season): July- September •River Bank Overflow Due to Normal Flood: </li> </ul>	N/A •Salinity: N/A •Water Quality: N/A •Cross-Section: N/A				
TRIBUTARY	DISTRIBUTARY	BRANCH	Nature:	Yes					
Naria Khal	Х	Х	Meandering						

FATKI RIVER; BWDB Id: SW-55 Tidal, Seasonal River								
OFFTAKE	OUTFALL	TRAVEL PATH	DESCRIPTION	DISCHARGE	<b>BWDB STATION</b>			
Hilly Area/ River/ Haor/ Baor/ Beel: Nabaganga River	River/ Haor/ Baor/ Beel/Sea: Chitra (Chuadanga) River	Magura Sadar, Shalikha Upazila of Magura District;	Length: 49 km Width:	•Flow Less Months: January-April •Low Flow Months (Dry Season): N/A	•Waterlevel: N/A •Discharge: N/A •Sediment Discharge: N/A			
<b>Location:</b> Magura Sadar Upazila of Magura District	<b>Location:</b> Shalikha Upazila of Magura District	Jhenaidah Upazila of Jhenaidah District	Lowest: 19 m Highest: 108 m Average: 35 m	•High Flow Months (Monsoon Season): July- September •River Bank Overflow	•Salinity: N/A •Water Quality: N/A •Cross-Section: FT # 1-5			
TRIBUTARY	DISTRIBUTARY	BRANCH	Nature:	Due to Normal Flood: Yes	1.5			
Begabati	Х	Х	Meandering, Flood Flow Slope 1 cm/km	•Highest tidal range 0.3 m				
			<b>CR; BWDB Id: SW</b> Perennial River	-56				
OFFTAKE	OUTFALL	TRAVEL PATH	DESCRIPTION	DISCHARGE	<b>BWDB STATION</b>			
Hilly Area/ River/ Haor/ Baor/ Beel: Bhola (Bagerhat)	River/ Haor/ Baor/ Beel/Sea:		Length: 4 km	•Flow Less Months: N/A •Low Flow Months (Dry Season): February-April	•Waterlevel: N/A •Discharge: N/A •Sediment Discharge:			
River	Baleswar River	Sarankhola Upazila of	Width:	•High Flow Months	N/A			
<b>Location:</b> Sarankhola Upazila of Bagerhat District	<b>Location:</b> Sarankhola Upazila of Bagerhat District	Bagerhat District	Lowest: 132 m Highest: 186 m Average: 120 m	<ul> <li>(Monsoon Season): July-September</li> <li>•River Bank Overflow</li> <li>Due to Normal Flood: Yes</li> </ul>	•Salinity: N/A •Water Quality: N/A •Cross-Section: N/A			
TRIBUTARY	DISTRIBUTARY	BRANCH	Nature:					
x	х	Х	Straight					

	BURIRSWAR-PAYRA RIVER; BWDB Id: SW-57 Tidal, Perennial River								
OFFTAKE	OUTFALL	TRAVEL PATH	DESCRIPTION	DISCHARGE	<b>BWDB STATION</b>				
Hilly Area/ River/ Haor/ Baor/ Beel: Pandab River	<b>River/ Haor/</b> <b>Baor/ Beel/Sea:</b> Bay of Bengal	Bakerganj Upazila of Barisal District; Dumki, Mirzaganj, Patuakhali Sadar Upazila of	Length: 90 km Width:	•Flow Less Months: N/A •Low Flow Months (Dry Season): February-April •High Flow Months	•Waterlevel: SW 18.1- Bakerganj, 19-Mirzaganj, 18-Barisal, 20-Amtali, 20.1-Chotobogi (TDWL)				
<b>Location:</b> Bakerganj Upazila of Barisal District	<b>Location:</b> Amtali Upazila of Barguna District	Patuakhali District; Barguna Sadar, Amtali Upazila of Barguna District	Lowest: 360 m Highest: 2099 m Average: 1200 m	<ul> <li>(Monsoon Season): July-September</li> <li>•River Bank Overflow</li> <li>Due to Normal Flood:</li> </ul>	•Discharge: N/A •Sediment Discharge: N/A •Salinity: SW 19-				
TRIBUTARY	DISTRIBUTARY	BRANCH	Noture	Yes	mirzaganj, 20-Amtali				
Patuakhali, Pandab	х	Gulisakhali	Meandering	•Highest tidal range 2.25 m	•Water Quality: N/A •Cross-Section: N/A				
		BALESWAR RIV Tidal, I	VER; BWDB Id: Perennial River	SW-58	1				
OFFTAKE	OUTFALL	TRAVEL PATH	DESCRIPTION	DISCHARGE	<b>BWDB STATION</b>				
Hilly Area/ River/ Haor/ Baor/ Beel:	River/ Haor/	Nazirpur, Pirojpur Sadar, Zianagar,	Length: 146 km	•Flow Less Months: N/A •Low Flow Months (Dry	•Waterlevel: SW 107A- Nazirpur, 107-Pirojpur				
Kaliganga (Pirojpur) River	Baor/ Beel/Sea: Bay of Bengal	Bhandaria, Mathbaria of Pirojpur District;	Width: Lowest: 44 mSeason): February-April •High Flow Months (Monsoon Season): July- September(TDWL) •Discharge: N/AHighest: 3000 m Average: 1644 mSeptember •River Bank Overflow Due to Normal Flood:•Salinity: SW 10 Pirojpur	1 01					
<b>Location:</b> Nazirpur Upazila of Pirojpur District	<b>Location:</b> Patharghata Upazila of Barguna District	Kachua, Morrelganj, Sarankhola of Bagerhat District; Patharghata of Barguna District		Sarankhola of Bagerhat District; Patharghata of Barguna DistrictHighest: 3000 m Average: 1644 mSeptember •River Bank Overflow Due to Normal Flood:	•Salinity: SW 107- Pirojpur				
TRIBUTARY	DISTRIBUTARY	BRANCH		Yes •Highest tidal range 0.3 m	•Water Quality: N/A •Cross-Section: KB # 5-				
Bogi, Bhola (Bagerhat), Ghasiakhali, Kacha	Panguchhi	Х	Nature: Meandering	inglest total range 0.5 lif	12				

	BADURGACHHA RIVER; BWDB Id: SW-59 Tidal, Perennial River								
OFFTAKE	OUTFALL	TRAVEL PATH	DESCRIPTION	DISCHARGE	<b>BWDB STATION</b>				
Hilly Area/ River/ Haor/ Baor/ Beel: Jhap Jhapia River	<b>River/ Haor/</b> <b>Baor/ Beel/Sea:</b> Sibsa River	Paikgachha, Dacope	Length: 9 km	•Flow Less Months: N/A •Low Flow Months (Dry Season): February-	•Waterlevel: N/A •Discharge: N/A •Sediment Discharge: N/A •Salinity: N/A				
<b>Location:</b> Paikgachha Upazila of Khulna District	<b>Location:</b> Paikgachha Upazila of Khulna District	Upazila of Khulna District	Width: Lowest: 220 m Highest: 468 m Average: 320 m	April •High Flow Months (Monsoon Season): July-September •River Bank Overflow	•Water Quality: N/A •Cross-Section: N/A				
TRIBUTARY	DISTRIBUTARY	BRANCH	Nature:	Due to Normal Flood:					
X	Х	Х	Meandering	Yes					
			RIVER; BWDB Id: I, Perennial River	SW-60					
OFFTAKE	OUTFALL	TRAVEL PATH	DESCRIPTION	DISCHARGE	<b>BWDB STATION</b>				
Hilly Area/ River/ Haor/	River/ Haor/ Baor/ Beel/Sea:	Jhalokati Sadar, Nalchity, Rajapur,	Length: 105 km	•Flow Less Months: N/A	•Waterlevel: SW 37- Jhalokati, 37.5-Betagi, 38-				
<b>Baor/ Beel:</b> Sugandha River	Bay of Bengal	Kathalia Upazila of Jhalokati District:	Width:	•Low Flow Months (Dry Season): February-	Bamna, 38.1-Barguna, 39- Patharghata (TDWL)				
<b>Location:</b> Jhalokati Sadar Upazila of Jhalokati District	<b>Location:</b> Patharghata Upazila of Barguna District	Betagi, Bamna, Barguna Sadar, Patharghata Upazila of Barguna District	Lowest: 340 m Highest: 2712 m Average: 760 m	April •High Flow Months (Monsoon Season): July-September •River Bank Overflow	•Discharge: N/A •Sediment Discharge: N/A •Salinity: SW 37.5-Betagi, 38-Bamna, 38.1-Barguna, 39- Patharghata				
TRIBUTARY	DISTRIBUTARY	BRANCH	Nature:	<b>Due to Normal Flood:</b> Yes	•Water Quality: N/A •Cross-Section: RMBIS #				
X	Х	Х	Meandering	•Highest tidal range 3 m	1-18				

BISARKAND-BAGDA KHAL RIVER; BWDB Id: SW-61 Tidal, Seasonal River									
OFFTAKE	OUTFALL	TRAVEL PATH	DESCRIPTION	DISCHARGE	<b>BWDB STATION</b>				
Hilly Area/ River/ Haor/ Baor/ Beel:	River/ Haor/ Baor/ Beel/Sea:	Madaripur Sadar Upazila of Madaripur	Length: 37 km	•Flow Less Months: January-April	•Waterlevel: N/A •Discharge: N/A				
Kumar (Lower) River	Belua River	District; Kotalipara Upazila of Gopalganj	Width:	•Low Flow Months (Dry Season): N/A	•Sediment Discharge: N/A				
<b>Location:</b> Madaripur Sadar Upazila of Madaripur District	<b>Location:</b> Wazirpur Upazila of Barisal District	District; Agailjhara, Wazirpur Upazila of	Highest: 176 m Average: 35 m (Monsoon S July-Septen	•High Flow Months (Monsoon Season): July-September •River Bank Overflow	•Salinity: N/A •Water Quality: N/A •Cross-Section: N/A				
TRIBUTARY	DISTRIBUTARY	BRANCH	Nature:	<b>Due to Normal Flood:</b> Yes					
x	Satla-Harta- Natherkanda, Ghagar	Х	Meandering						
	BISHNU	J <b>-KUMARKHALI</b> ] Tidal, Peren	·	d: SW-62					
OFFTAKE	OUTFALL	TRAVEL PATH	DESCRIPTION	DISCHARGE	<b>BWDB STATION</b>				
Hilly Area/ River/ Haor/ Baor/ Beel:	River/ Haor/ Baor/ Beel/Sea:		Length: 23 km	•Flow Less Months: N/A	•Waterlevel: N/A •Discharge: N/A				
Lowland	Mongla River	Bagerhat Sadar,	Width:	•Low Flow Months (Dry Season): February-April •High Flow Months	•Sediment Discharge: N/A				
<b>Location:</b> Bagerhat Sadar Upazila of Bagerhat District	<b>Location:</b> Rampal Upazila of Bagerhat District	Rampal Upazila of Bagerhat District	Lowest: 50 m Highest: 340 m Average: 146 m		•Salinity: N/A •Water Quality: N/A •Cross-Section: N/A				
TRIBUTARY	DISTRIBUTARY	BRANCH	Nature:	Due to Normal Flood:					
X	Putimari	Х	Meandering	Yes					

	BEGABATI RIVER; BWDB Id: SW-63 Tidal, Seasonal River								
OFFTAKE	OUTFALL	TRAVEL PATH	DESCRIPTION	DISCHARGE	<b>BWDB STATION</b>				
Hilly Area/ River/ Haor/ Baor/ Beel: Lowland	<b>River/ Haor/</b> <b>Baor/ Beel/Sea:</b> Fatki River	Jhenaidah Sadar, Kaliganj Upazila of Jhenaidah District;	Length: 53 km Width:	•Flow Less Months: January-April •Low Flow Months (Dry Season): N/A	•Waterlevel: SW 21-Arpara (TDWL) •Discharge: SW 21-Arpara (TDQ)				
<b>Location:</b> Jhenaidah Sadar Upazila of Jhenaidah District	<b>Location:</b> Magura Sadar Upazila of Magura District	Magura Sadar, Shalikha Upazila of Magura District	Lowest: 14 m Highest: 70 m Average: 32 m	•High Flow Months (Monsoon Season): July- September •River Bank Overflow	•Sediment Discharge: N/A •Salinity: SW 21-Arpara •Water Quality: N/A •Cross-Section: N/A				
TRIBUTARY	DISTRIBUTARY	BRANCH	Nature:	<b>Due to Normal Flood:</b> Yes					
x	х	Х	Meandering						
			E <b>R; BWDB Id: S</b> y, Tidal, Seasonal F		1				
OFFTAKE	OUTFALL	TRAVEL PATH	DESCRIPTION	DISCHARGE	<b>BWDB STATION</b>				
Hilly Area/ River/ Haor/ Baor/ Beel:	River/ Haor/ Baor/ Beel/Sea:	Maheshpur Upazila of Jhenaidah District;	Length: 191 km	•Flow Less Months: January-April	•Waterlevel: SW 22- Nabharan, 22.5-Sankarpur				
Bhairab River	Kholpetua River	Chaugachha, Jhikargachha, Sharsha	Width:	•Low Flow Months (Dry Season): N/A •High Flow Months	(NTWL), 23-Kalaroa, 24- Benarpota, 25-Chapra, 26- Protapnagar (TDWL)				
<b>Location:</b> Maheshpur Upazila of Jhenaidah District	<b>Location:</b> Assasuni Upazila of Satkhira District	Upazila of Jessore District; Kalaroa, Satkhira Sadar, Tala, Assasuni Upazila of Satkhira District	Width: Lowest: 21 m Highest: 364 m Average: 55 m	(Monsoon Season): July- September •River Bank Overflow Due to Normal Flood: Yes	•Discharge: N/A •Sediment Discharge: N/A •Salinity: SW 23-Kalaroa, 24-Benarpota •Water Quality: N/A				
TRIBUTARY	DISTRIBUTARY	BRANCH	Nature:	•Highest tidal range 3.25	•Cross-Section: RMBET #				
х	Х	Х	Meandering	m	1-9				

BELUA RIVER; BWDB Id: SW-65 Tidal, Perennial River								
OFFTAKE	OUTFALL	TRAVEL PATH	DESCRIPTION	DISCHARGE	<b>BWDB STATION</b>			
Hilly Area/ River/	River/ Haor/ Baor/		Length: 22 km	•Flow Less Months:	•Waterlevel: N/A			
Haor/ Baor/ Beel: Bisarkand-Bagda Khal River	<b>Beel/Sea:</b> Kaliganga (Pirojpur) River	Wazirpur, Banaripara Upazila of Barisal District; Nazirpur,	Width:	N/A •Low Flow Months (Dry Season):	•Discharge: N/A •Sediment Discharge: N/A •Salinity: N/A			
<b>Location:</b> Wazirpur Upazila of Barisal District	<b>Location:</b> Nesarabad (Swarupkati) Upazila of Pirojpur District	Nesarabad (Swarupkati) Upazila of Pirojpur District	Lowest: 61 m Highest: 205 m Average: 125 m	February-April •High Flow Months (Monsoon Season): July-September	•Water Quality: N/A •Cross-Section: N/A			
TRIBUTARY	DISTRIBUTARY	BRANCH	Nature:	•River Bank Overflow Due to Normal Flood:				
x	Х	Х	Meandering	Yes				
		BHADRA RIVER Tidal, Sea	R; BWDB Id: SW asonal River	7-66				
OFFTAKE	OUTFALL	TRAVEL PATH	DESCRIPTION	DISCHARGE	<b>BWDB STATION</b>			
Hilly Area/ River/ Haor/ Baor/ Beel:	River/ Haor/ Baor/ Beel/Sea:		Length: 43 km	•Flow Less Months: January-April •Low Flow Months	•Waterlevel: SW 27- Keshabpur, 28-Dumuria, 29-Sutarkhali Forest Office			
Haparkhali River	Habarkhali River	Dumuria, Batiaghata, Paikgachha Upazila of	Width:	(Dry Season): N/A •High Flow Months	(TDWL) •Discharge: N/A			
<b>Location:</b> Dumuria Upazila of Khulna District	<b>Location:</b> Paikgachha Upazila of Khulna District	Paikgachha Upazila of Khulna District	Lowest: 38 m Highest: 483 m Average: 60 m	<ul> <li>(Monsoon Season):</li> <li>July-September</li> <li>•River Bank Overflow</li> <li>Due to Normal Flood:</li> </ul>	•Sediment Discharge: N/A •Salinity: SW 27- Keshabpur, 28-Dumuria •Water Quality: N/A			
TRIBUTARY	DISTRIBUTARY	BRANCH	Nature:	Yes •Highest tidal range	•Cross-Section: RMHBR # 1-13			
Salta, Teliganga- Ghengrail	Deluti, Salta	Х	Meandering	4.25 m	1-15			

	BHUBANESWAR RIVER; BWDB Id: SW-67 Tidal, Seasonal River								
OFFTAKE	OUTFALL	TRAVEL PATH	DESCRIPTION	DISCHARGE	<b>BWDB STATION</b>				
Hilly Area/ River/ Haor/ Baor/ Beel:	<b>River/ Haor/ Baor/</b> <b>Beel/Sea:</b> Kumar (Faridpur-		Length: 27 km	•Flow Less Months: January-April •Low Flow Months	•Waterlevel: N/A •Discharge: N/A •Sediment				
Padma River	Gopalganj) River	Sadarpur, Bhanga, Nagarkanda Upazila of	Width:	(Dry Season): N/A	Discharge: N/A				
<b>Location:</b> Sadarpur Upazila of Faridpur District	<b>Location:</b> Nagarkanda Upazila of Faridpur District	Faridpur District	Lowest: 25 m Highest: 55 m Average: 40 m	•High Flow Months (Monsoon Season): July-September •River Bank	•Salinity: N/A •Water Quality: N/A •Cross-Section: N/A				
TRIBUTARY	DISTRIBUTARY	BRANCH	Nature:	Overflow Due to					
X	Х	Х	Meandering	Normal Flood: Yes					
		BHAIRAB RIVER; I Tidal, Perenn							
OFFTAKE	OUTFALL	TRAVEL PATH	DESCRIPTION	DISCHARGE	<b>BWDB STATION</b>				
Hilly Area/ River/ Haor/ Baor/ Beel:	River/ Haor/ Baor/ Beel/Sea:	Chuadanga Sadar, Jibannagar of Chuadanga District;	Length: 242 km	•Flow Less Months: N/A	•Waterlevel: SW 30- Afraghat, 31-Gilatala				
Ichamati-Kalindi River	Rupsha (Khulna) River	Maheshpur, Kotchandpur, Kaliganj of Jhenaidah District; Chaugachha,		•Low Flow Months (Dry Season): February-April	(TDWL) •Discharge: SW 32- Kathuli				
<b>Location:</b> Chuadanga Sadar Upazila of Chuadanga District	<b>Location:</b> Khulna Sadar Upazila of Khulna District	Abhaynagar, Bagherpara and Kotwali Thana of Jessore District; Phultala, Dighalia, Rupsha, Khulna Sadar of Khulna District	Width: Lowest: 19 m Highest: 231 m Average: 60 m	•High Flow Months (Monsoon Season): July-September •River Bank Overflow Due to	•Sediment Discharge: N/A •Salinity: SW 32- Kathuli, 30-Afraghat •Water Quality: N/A				
TRIBUTARY	DISTRIBUTARY	BRANCH	Nature:	Normal Flood: Yes	•Cross-Section:				
Afra, Atai	Betna, Kapotakshi	Х	Meandering, Flood Flow Slope 4 cm/km	•Highest tidal range 2.25 m	RMBH # 1-23				

	BHAIRAB (BAGERHAT) RIVER; BWDB Id: SW-69 Transboundary, Tidal, Seasonal River								
OFFTAKE	OUTFALL	TRAVEL PATH	DESCRIPTION	DISCHARGE	<b>BWDB STATION</b>				
Hilly Area/ River/ Haor/ Baor/ Beel:	<b>River/ Haor/ Baor/</b> <b>Beel/Sea:</b> Daratana-Poylahara	Rupsha Upazila of	Length: 30 km	•Flow Less Months: January-April •Low Flow Months	•Waterlevel: N/A •Discharge: N/A •Sediment Discharge:				
Atharbanki River	River	Khulna District; Fakirhat, Bagerhat	Width:	(Dry Season): N/A •High Flow Months	N/A •Salinity: N/A				
<b>Location:</b> Rupsha Upazila of Khulna District	<b>Location:</b> Bagerhat Sadar Upazila of Bagerhat District	Sadar Upazila of Bagerhat District	Lowest: 13 m Highest: 190 m Average: 95 m	<ul> <li>(Monsoon Season):</li> <li>July-September</li> <li>•River Bank Overflow</li> <li>Due to Normal Flood:</li> </ul>	•Water Quality: N/A •Cross-Section: N/A				
TRIBUTARY	DISTRIBUTARY	BRANCH	Nature:	Yes					
X	Х	Х	Meandering						
	BHA	IRAB-KOBADAK R Tidal, Sease	· · · · · · · · · · · · · · · · · · ·	: SW-70					
OFFTAKE	OUTFALL	TRAVEL PATH	DESCRIPTION	DISCHARGE	<b>BWDB STATION</b>				
Hilly Area/ River/ Haor/ Baor/ Beel:	River/ Haor/ Baor/ Beel/Sea:	Meherpur Sadar,	Length: 95 km	•Flow Less Months: January-April	•Waterlevel: SW 32- Kathuli (NTWL)				
India	Ichamati-Kalindi River	Gangni, Mujibnagar Upazila of Meherpur	Width:	•Low Flow Months (Dry Season): N/A •High Flow Months	•Discharge: SW 32- Kathuli (NTQ) •Sediment Discharge:				
<b>Location:</b> Meherpur Sadar Upazila of Meherpur District	<b>Location:</b> Damurhuda Upazila of Chuadanga District	District; Damurhuda Upazila of Chuadanga District	Lowest: 24 m Highest: 84 m Average: 45 m	<ul> <li>Might Flow Months</li> <li>(Monsoon Season):</li> <li>July-September</li> <li>•River Bank Overflow</li> <li>Due to Normal Flood:</li> </ul>	•Sediment Discharge: N/A •Salinity: N/A •Water Quality: N/A •Cross-Section: N/A				
TRIBUTARY	DISTRIBUTARY	BRANCH	Nature:	Yes					
x	Х	Х	Meandering						

BHOLA (BAGERHAT) RIVER; BWDB Id: SW-71 Tidal, Seasonal River								
OFFTAKE	OUTFALL	TRAVEL PATH	DESCRIPTION	DISCHARGE	<b>BWDB STATION</b>			
Hilly Area/ River/ Haor/ Baor/ Beel:	River/ Haor/ Baor/ Beel/Sea:		Length: 59 km•Flow Less Months: N/A •Low Flow Months (Dry Season): February-April•Waterlevel: N/A •Discharge: N/A					
Kharma Khal River	Belua River	Mongla, Sarankhola Upazila of Bagerhat	Width:	•High Flow Months	N/A			
<b>Location:</b> Mongla Upazila of Bagerhat District	<b>Location:</b> Sarankhola Upazila of Bagerhat District	District	Lowest: 20 m Highest: 1112 m Average: 275 m	September	•Salinity: N/A •Water Quality: N/A •Cross-Section: N/A			
TRIBUTARY	DISTRIBUTARY	BRANCH	Nature:					
х	Bogi	Х	Meandering					
			IVER; BWDB Id: S al, Perennial River	SW-72				
OFFTAKE	OUTFALL	TRAVEL PATH	DESCRIPTION	DISCHARGE	<b>BWDB STATION</b>			
Hilly Area/ River/ Haor/ Baor/ Beel:	River/ Haor/ Baor/ Beel/Sea:	Rampal, Mongla	Length: 15 km	•Flow Less Months: N/A •Low Flow Months (Dry	•Waterlevel: N/A •Discharge: N/A			
Bishnu-Kumarkhali River	Passur River	Upazila of Bagerhat District; Dacope	Width:	<ul> <li>Season): February-April</li> <li>•High Flow Months         <ul> <li>(Monsoon Season): July-</li> <li>September</li> <li>•River Bank Overflow</li> <li>Due to Normal Flood: Yes</li> </ul> </li> </ul>	•Sediment Discharge: N/A •Salinity: N/A			
<b>Location:</b> Rampal Upazila of Bagerhat District	<b>Location:</b> Dacope Upazila of Khulna District	Upazila of Khulna District	Lowest: 112 m Highest: 450 m Average: 245 m		•Water Quality: N/A •Cross-Section: N/A			
TRIBUTARY	DISTRIBUTARY	BRANCH	Nature:					
X	X	X	Meandering					

	MUKTESHWARI TEKA RIVER; BWDB Id: SW-73 Tidal, Seasonal River									
OFFTAKE	OUTFALL	TRAVEL PATH	DESCRIPTION	DISCHARGE	<b>BWDB STATION</b>					
Hilly Area/ River/ Haor/	River/ Haor/ Baor/ Beel/Sea:		Length: 40 km	•Flow Less Months: January-April •Low Flow Months (Dry	•Waterlevel: N/A •Discharge: N/A					
<b>Baor/ Beel:</b> Badiyatola Beel	Hari River	Manirampur,		Season): N/A •High Flow Months	•Sediment Discharge: N/A •Salinity: N/A					
<b>Location:</b> Manirampur Upazila of Jessore District	<b>Location:</b> Abhaynagar Upazila of Jessore District	Abhaynagar Upazila and Kotwali Thana of Jessore District	gar and <b>Width:</b> Lowest: 28 m	<ul> <li>(Monsoon Season): July-September</li> <li>•River Bank Overflow Due to Normal Flood: Yes</li> </ul>	•Water Quality: N/A •Cross-Section: N/A					
TRIBUTARY	DISTRIBUTARY	BRANCH								
X	X	X	Nature: Meandering							

MADHUMATI RIVER; BWDB Id: SW-74 Tidal, Perennial River									
OFFTAKE	OUTFALL	TRAVEL PATH	DESCRIPTION	DISCHARGE	<b>BWDB STATION</b>				
Hilly Area/	Hilly Area/ River/ Haor/	Sreepur, Magura Sadar, Mohammadpur	Length: 170 km	•Flow Less Months: N/A •Low Flow Months (Dry Season): February-	•Waterlevel: SW 99-Garai Railway Bridge, 101-Kamarkhali Transit, 101.5-Kamarkhali, 17-Alamkhali (NTWL),				
<b>River/ Haor/ Baor/ Beel:</b> Garai River	<b>Baor/ Beel/Sea:</b> Saildaha River	Upazila of Magura District; Madhukhali, Boalmari, Alfadanga Upazila of Faridpur District; Lohagara, Kalia Upazila of	<ul> <li>(Dry Season): February April;</li> <li>Approx. Flow: 0.76</li> <li>cumec (April, SW 101- Kamarkhali)</li> <li>•High Flow Months</li> </ul>	102-Bhatiapara, 103-Bardia, 104-Manickdah, 105-Offtake of Athar, 106-Patgati, 107A-Nazirpur,					
<b>Location:</b> Sreepur Upazila of Magura District	<b>Location:</b> Chitalmari Upazila of Bagerhat District	Narail District; Kashiani, Gopalganj Sadar, Tungipara Upazila of Gopalganj District; Mollahat, Chitalmari Upazila of Bagerhat District	Width: Lowest: 269 m Highest: 616 m Average: 408 m	<ul> <li>High Flow Months (Monsoon Season): July-September; Approx. Flow: 7960 cumec (August, SW 101-Kamarkhali) </li> <li>•River Bank Overflow</li> Due to Normal Flood: Yes</ul>	<ul> <li>107-Pirojpur,</li> <li>107.2-Rainda (TDWL)</li> <li>•Discharge:</li> <li>SW 101-Kamarkhali,</li> <li>101.5-Kamarkhali Transit</li> <li>•Sediment Discharge: N/A</li> </ul>				
TRIBUTARY	DISTRIBUTARY	BRANCH		•Highest tidal range	•Salinity: SW 102-Bhatiapara, 107.2-Rainda				
Madaripur Bil Route, Chandana- Barasia	Atharbanki	х	Nature: Meandering, Flood Flow Slope 3 cm/km	2.75 m	•Water Quality: N/A •Cross-Section: RMGM # 14- 42				

	MORIRCHAP-LABANGABATI RIVER; BWDB Id: SW-75 Tidal, Perennial River									
OFFTAKE	OUTFALL	TRAVEL PATH	DESCRIPTION	DISCHARGE	<b>BWDB STATION</b>					
Hilly Area/ River/ Haor/ Baor/ Beel: Ichamati-Kalindi	<b>River/ Haor/</b> <b>Baor/ Beel/Sea:</b> Kholpetua River	Satkhira Sadar,	Length: 45 km	•Flow Less Months: N/A •Low Flow Months (Dry Season): February-April	•Waterlevel: SW 128-Shakra, 254.5-Ilarchar, 25-Chhapra (TDWL)					
River Location: Satkhira Sadar Upazila of Satkhira District	Location: Assasuni Upazila of Satkhira District	Debhata, Assasuni Upazila of Satkhira District	<b>Width:</b> Lowest: 9 m Highest: 167 m Average: 10 m	<ul> <li>High Flow Months (Monsoon Season): July- September •River Bank Overflow Due to Normal Flood: </li> </ul>	•Discharge: N/A •Sediment Discharge: N/A •Salinity: N/A •Water Quality: N/A •Cross-Section: N/A					
TRIBUTARY	DISTRIBUTARY	BRANCH	Nature:	Yes						
Х	Х	Х	Meandering	•Highest tidal range 5 m						
		MATHABHAN Transboun	GA RIVER; BW dary, Tidal, Season							
OFFTAKE	OUTFALL	TRAVEL PATH	DESCRIPTION	DISCHARGE	<b>BWDB STATION</b>					
Hilly Area/ River/ Haor/ Baor/ Beel: Ganga River	<b>River/ Haor/</b> <b>Baor/ Beel/Sea:</b> Ichamati-Kalindi	Daulatpur, Mirpur Upazila of Kushtia District; Gangni	Length: 121 km	•Flow Less Months: January-April •Low Flow Months (Dry	•Waterlevel: SW 205A-Insafpur, 205-Kazipur, 206-Hat Bowalia, 207-Chuadanga, 208-Darshana					
Location: Daulatpur Upazila of Kushtia District	River Location: Damurhuda Upazila of Chuadanga District	Upazila of Meherpur District; Alamdanga, Damurhuda Upazila of Chuadanga District	Width: Lowest: 21 m Highest: 51 m Average: 29 m	Season): N/A •High Flow Months (Monsoon Season): July- September •River Bank Overflow Due to Normal Flood:	(NTWL) •Discharge: SW 205-Kazipur, 206-Hat Bowalia, 208-Darshana (NTQ) •Sediment Discharge: SW 206- Hat Bowalia					
TRIBUTARY	DISTRIBUTARY	BRANCH		Yes	•Salinity: SW 206-Hat Bowalia,					
Hisna-Jhanja	Nabaganga, Kumar (Chuadanga)	Х	Nature: Meandering		207-Chuadanga, 208-Darshana •Water Quality: N/A •Cross-Section: MAT # 1-10					

	MADAR GANG RIVER; BWDB Id: SW-77 Tidal, Perennial River								
OFFTAKE	OUTFALL	TRAVEL PATH	DESCRIPTION	DISCHARGE	<b>BWDB STATION</b>				
Hilly Area/ River/ Haor/ Baor/ Beel: Kankshiali River Location: Kaliganj Upazila of Satkhira District	River/ Haor/ Baor/ Beel/Sea: Raimangal River Location: Shyamnagar Upazila of Satkhira District	Kaliganj, Shyamnagar Upazila of Satkhira District	<b>Length:</b> 107 km <b>Width:</b> Lowest: 17 m Highest: 1648 m Average: 250 m	<ul> <li>Flow Less Months: N/A</li> <li>Low Flow Months (Dry Season): February-April</li> <li>High Flow Months (Monsoon Season): July-September</li> <li>River Bank Overflow</li> </ul>	•Waterlevel: SW 129- Bashantapur (TDWL) •Discharge: N/A •Sediment Discharge: N/A •Salinity: N/A •Water Quality: N/A •Cross-Section: N/A				
TRIBUTARY	DISTRIBUTARY	BRANCH	Nature:	Due to Normal Flood:					
X	X	Х	Meandering	Yes •Highest tidal range 5 m					
	MAD	ARIPUR BIL ROU Tidal, F	TE RIVER; BW Perennial River	/DB Id: SW-78					
OFFTAKE	OUTFALL	TRAVEL PATH	DESCRIPTION	DISCHARGE	<b>BWDB STATION</b>				
Hilly Area/ River/ Haor/ Baor/ Beel: Kumar (Upper) River	<b>River/ Haor/ Baor/</b> Beel/Sea: Madhumati River	Rajoir Upazila of Madaripur District; Muksudpur, Gopalganj Sadar	Length: 39 km Width:	•Flow Less Months: N/A •Low Flow Months (Dry Season): February-April	•Waterlevel: SW 193- Kabirazpur, 195-Jalilpar, 196-Satpar, 197-Tetulia, 198-Haridaspur (TDWL)				
<b>Location:</b> Rajoir Upazila of Madaripur District	<b>Location:</b> Kalia Upazila of Narail District	Upazila of Gopalganj District; Kalia Upazila of Narail District	Lowest: 72 m Highest: 200 m Average: 150 m	<ul> <li>High Flow Months</li> <li>(Monsoon Season): July-</li> <li>September</li> <li>River Bank Overflow</li> <li>Due to Normal Flood:</li> </ul>	•Discharge: N/A •Sediment Discharge: N/A •Salinity: SW 198- Haridaspur				
TRIBUTARY	DISTRIBUTARY	BRANCH	Nature:	Yes	•Water Quality: N/A •Cross-Section: N/A				
Kumar (Faridpur- Gopalganj)	X	X	Meandering						

	MALANCHA RIVER; BWDB Id: SW-79 Tidal, Perennial River								
OFFTAKE	OUTFALL	TRAVEL PATH	DESCRIPTION	DISCHARGE	<b>BWDB STATION</b>				
Hilly Area/ River/ Haor/ Baor/ Beel:	River/ Haor/ Baor/ Beel/Sea:		Length: 77 km	•Flow Less Months: N/A	•Waterlevel: N/A •Discharge: N/A •Sediment Discharge:				
Kholpetua River	Bay of Bengal	Shyamnagar, Koyra Upazila of Satkhira	Width:	•Low Flow Months (Dry Season): February-April	N/A				
<b>Location:</b> Shyamnagar Upazila of Satkhira District	<b>Location:</b> Shyamnagar Upazila of Satkhira District	District	Lowest: 378 m Highest: 1387 m Average: 919 m	Highest: 1387 m Average: 919 m	t Lowest: 378 m Highest: 1387 m	<ul> <li>High Flow Months (Monsoon Season): July- September •River Bank Overflow </li> </ul>	•Salinity: N/A •Water Quality: N/A •Cross-Section: N/A		
TRIBUTARY	DISTRIBUTARY	BRANCH	Nature:	<b>Due to Normal Flood:</b> Yes					
X	Х	Х	Meandering	105					
			; BWDB Id: SW-8 asonal River	0					
OFFTAKE	OUTFALL	TRAVEL PATH	DESCRIPTION	DISCHARGE	<b>BWDB STATION</b>				
Hilly Area/ River/ Haor/ Baor/ Beel:	River/ Haor/ Baor/ Beel/Sea:		Length: 17 km	•Flow Less Months: January-April	•Waterlevel: N/A •Discharge: N/A				
Lowland (Chandkhali Beel)	Sibsa River	Paikgachha, Koyra, Dacope Upazila of	Width:	•Low Flow Months (Dry Season): N/A	•Sediment Discharge: N/A				
<b>Location:</b> Paikgachha Upazila of Khulna District	<b>Location:</b> Dacope Upazila of Khulna District	Khulna District	Lowest: 20 m Highest: 356 m Average: 120 m	<ul> <li>High Flow Months (Monsoon Season): July- September</li> <li>River Bank Overflow</li> </ul>	•Salinity: N/A •Water Quality: N/A •Cross-Section: N/A				
TRIBUTARY	DISTRIBUTARY	BRANCH	Nature:	<b>Due to Normal Flood:</b> No					
Karulia	X	Х	Meandering						

RUPSA (KHULNA) RIVER; BWDB Id: SW-81 Tidal, Perennial River									
OFFTAKE	OUTFALL	TRAVEL PATH	DESCRIPTION	DISCHARGE	<b>BWDB STATION</b>				
Hilly Area/ River/ Haor/ Baor/ Beel:	River/ Haor/ Baor/ Beel/Sea:		Length: 9 km	•Flow Less Months: N/A	•Waterlevel: SW 241- Khulna, 243-Chalna, 244-				
Bhairab River	Kazibacha River	Khulna Sadar, Rupsa, Batiaghata	Width:	•Low Flow Months (Dry Season):	Mongla (TDWL) •Discharge: N/A				
<b>Location:</b> Khulna Sadar Upazila of Khulna District	<b>Location:</b> Batiaghata Upazila of Khulna District	Upazila of Khulna District	Lowest: 322 m Highest: 650 m Average: 486 m	February-April •High Flow Months (Monsoon Season): July-September	•Sediment Discharge: N/A •Salinity: N/A •Water Quality: N/A				
TRIBUTARY	DISTRIBUTARY	BRANCH	Nature:	•River Bank Overflow Due to Normal Flood:	•Cross-Section: RMRP # 1-7				
Atharbanki, Bhairab	Old Passur, Kazibacha	Х	Meandering	Yes	1-7				
		RABNABAD RIVI Tidal, Pe	ER; BWDB Id: S rennial River	W-82					
OFFTAKE	OUTFALL	TRAVEL PATH	DESCRIPTION	DISCHARGE	<b>BWDB STATION</b>				
Hilly Area/ River/ Haor/ Baor/ Beel:	River/ Haor/ Baor/ Beel/Sea:		Length: 28 km	•Flow Less Months: N/A	•Waterlevel: SW 185.1- Gulbunia (TDWL)				
Lohalia River	Bay of Bengal	Galachipa, Kalapara	Width:	•Low Flow Months (Dry Season):	•Discharge: N/A •Sediment Discharge:				
<b>Location:</b> Galachipa Upazila of Patuakhali District	<b>Location:</b> Galachipa Upazila of Patuakhali District	Upazila of Patuakhali District	Lowest: 1190 m Highest: 4408 m Average: 1840 m	February-April •High Flow Months (Monsoon Season): July-September	N/A •Salinity: N/A •Water Quality: N/A •Cross-Section: N/A				
TRIBUTARY	DISTRIBUTARY	BRANCH	Nature:	•River Bank Overflow Due to Normal Flood:					
X	х	Х	Meandering	Yes					

	RAIMANGAL RIVER; BWDB Id: SW-83 Transboundary, Tidal, Perennial River								
OFFTAKE	OUTFALL	TRAVEL PATH	DESCRIPTION	DISCHARGE	<b>BWDB STATION</b>				
Hilly Area/ River/ Haor/ Baor/ Beel:	River/ Haor/ Baor/ Beel/Sea:		Length: 62 km	•Flow Less Months: N/A •Low Flow Months (Dry	•Waterlevel: N/A •Discharge: N/A				
India	Bay of Bengal	Shyamnagar Upazila of	Width:	Season): February-April •High Flow Months	•Sediment Discharge: N/A				
<b>Location:</b> Shyamnagar Upazila of Satkhira District	<b>Location:</b> Shyamnagar Upazila of Satkhira District	Satkhira District	Width: Lowest: 1660 m Highest: 2900 m Average: 2265 m	<ul> <li>(Monsoon Season): July-September</li> <li>•River Bank Overflow</li> <li>Due to Normal Flood:</li> </ul>	•Salinity: N/A •Water Quality: N/A •Cross-Section: N/A				
TRIBUTARY	DISTRIBUTARY	BRANCH	Nature:	Yes					
Ichamati-Kalindi. Madar Gang	Soya-Harinbhanga	х	Meandering						
		LOHALIA RIVE Tidal, Po	ER; BWDB Id: S erennial River	W-84					
OFFTAKE	OUTFALL	TRAVEL PATH	DESCRIPTION	DISCHARGE	<b>BWDB STATION</b>				
Hilly Area/ River/ Haor/ Baor/ Beel:	River/ Haor/ Baor/ Beel/Sea:	Bakerganj Upazila of	Length: 93 km	•Flow Less Months: N/A •Low Flow Months (Dry	•Waterlevel: SW 183- Kitepara, 184-Patuakhali,				
Tetulia (Barisal) River	Rabnabad River	Barisal District; Dumki, Bauphal,	Width:	Season): February-April •High Flow Months	185-Galachipa (TDWL) •Discharge: N/A				
<b>Location:</b> Bakerganj Upazila of Barisal District	<b>Location:</b> Galachipa Upazila of Patuakhali District	Galachipa, Patuakhali Sadar Upazila of Patuakhali District	Lowest: 127 m Highest: 1417 m Average: 325 m	<ul> <li>(Monsoon Season): July-September</li> <li>•River Bank Overflow</li> <li>Due to Normal Flood: Yes</li> </ul>	•Sediment Discharge: N/A •Salinity: SW 183- Kitepara •Water Quality: N/A				
TRIBUTARY	DISTRIBUTARY	BRANCH	Nature:	•Highest tidal range 2.5 m	•Cross-Section: LH # 1-				
х	Х	Х	Meandering		12				

	SAKBARIA RIVER; BWDB Id: SW-85 Tidal, Perennial River							
OFFTAKE	OUTFALL	TRAVEL PATH	DESCRIPTION	DISCHARGE	<b>BWDB STATION</b>			
Hilly Area/ River/	River/ Haor/ Baor/		Length: 32 km	•Flow Less Months: N/A •Low Flow Months (Dry	•Waterlevel: N/A •Discharge: N/A			
Haor/ Baor/ Beel: Koyra River	Beel/Sea: Arpangasia River		Width:	•High Flow Months	•Sediment Discharge: N/A			
<b>Location:</b> Koyra Upazila of Khulna District	<b>Location:</b> Koyra Upazila of Khulna District	Koyra Upazila of Khulna District	Lowest: 136 m Highest: 734 m Average: 240 m	<ul> <li>(Monsoon Season): July-</li> <li>September</li> <li>•River Bank Overflow</li> <li>Due to Normal Flood:</li> <li>Yes</li> </ul>	•Salinity: N/A •Water Quality: N/A •Cross-Section: N/A			
TRIBUTARY	DISTRIBUTARY	BRANCH	Nature:					
х	Х	Х	Meandering					
	SATLA-H	ARTA-NATHERKA Tidal, Per	ANDA RIVER; B rennial River	WDB Id: SW-86				
OFFTAKE	OUTFALL	TRAVEL PATH	DESCRIPTION	DISCHARGE	<b>BWDB STATION</b>			
Hilly Area/ River/ Haor/ Baor/ Beel:	River/ Haor/ Baor/		Length: 22 km	•Flow Less Months: N/A	•Waterlevel: N/A			
Bisarkand-Bagda Khal River	Beel/Sea: Shaynda River	Wazirpur, Banaripara Upazila of Barisal District; Nesarabad	Width:	<ul> <li>•Low Flow Months (Dry Season): February-April</li> <li>•High Flow Months</li> </ul>	•Discharge: N/A •Sediment Discharge: N/A			
<b>Location:</b> Wazirpur Upazila of Barisal District	<b>Location:</b> Nesarabad (Swarupkati) Upazila of Pirojpur District	(Swarupkati) Upazila of Pirojpur District	i) Upazila Highest: 195 m	<ul> <li>(Monsoon Season): July-September</li> <li>•River Bank Overflow</li> <li>Due to Normal Flood:</li> </ul>	•Salinity: N/A •Water Quality: N/A •Cross-Section: N/A			
TRIBUTARY	DISTRIBUTARY	BRANCH	Nature:	Yes				
x	Х	Х	Meandering					

SAILDAHA RIVER; BWDB Id: SW-87 Tidal, Perennial River								
OFFTAKE	OUTFALL	TRAVEL PATH	DESCRIPTION	DISCHARGE	<b>BWDB STATION</b>			
Hilly Area/ River/ Haor/ Baor/ Beel: Madhumati River	<b>River/ Haor/ Baor/ Beel/Sea:</b> Kaliganga (Pirojpur) River	Chitalmari Upazila of Bagerhat District; Tungipara Upazila of	Length: 8 km Width: Lowest: 167 m	•Flow Less Months: N/A •Low Flow Months (Dry Season): February-	•Waterlevel: N/A •Discharge: N/A •Sediment Discharge: N/A			
<b>Location:</b> Chitalmari Upazila of Bagerhat District	<b>Location:</b> Nazirpur Upazila of Pirojpur District	Gopalganj District; Nazirpur Upazila of Pirojpur District	Highest: 438 m Average: 340 m	April •High Flow Months (Monsoon Season): July-September	•Salinity: N/A •Water Quality: N/A •Cross-Section: N/A			
TRIBUTARY	DISTRIBUTARY	BRANCH	Nature:	•River Bank Overflow				
Ghagar	Х	х	Meandering	<b>Due to Normal Flood:</b> Yes				
		SIBSA RIVER; I Tidal, Pere	BWDB Id: SW-8 nnial River	8				
OFFTAKE	OUTFALL	TRAVEL PATH	DESCRIPTION	DISCHARGE	<b>BWDB STATION</b>			
Hilly Area/ River/ Haor/ Baor/ Beel:	River/ Haor/ Baor/ Beel/Sea:		Length: 85 km	•Flow Less Months: N/A •Low Flow Months	•Waterlevel: SW 258- Paikgachha, 259-			
Kapotakshi River	Passur River	Paikgachha, Koyra,	Width:	(Dry Season): February-	Nalianala (Hadda) (TDWL)			
<b>Location:</b> Paikgachha Upazila of Khulna District	<b>Location:</b> Dacope Upazila of Khulna District	Dacope Upazila of Khulna District	Lowest: 228 m Highest: 2880 m Average: 1510 m	April •High Flow Months (Monsoon Season): July-September	•Discharge: N/A •Sediment Discharge: N/A •Salinity: SW 258-			
TRIBUTARY	DISTRIBUTARY	BRANCH		•River Bank Overflow Due to Normal Flood:	Paikgachha •Water Quality: N/A			
Deluti. Badurgachha, Dhaki, Minaj, Haria, Habarkhali	Х	Х	Nature: Meandering	Yes •Highest tidal range 5 m	•Cross-Section: SB # 1- 14			

SOLMARI RIVER; BWDB Id: SW-89 Tidal, Perennial River								
OFFTAKE	OUTFALL	TRAVEL PATH	DESCRIPTION	DISCHARGE	<b>BWDB STATION</b>			
Hilly Area/ River/ Haor/ Baor/ Beel:	River/ Haor/ Baor/ Beel/Sea:	Longth: 22 km	•Flow Less Months: N/A •Low Flow Months (Dry	•Waterlevel: N/A •Discharge: N/A				
Lowland	Kazibacha River	Dumuria, Batiaghata Upazila	Width:	Season): February-April •High Flow Months	•Sediment Discharge: N/A			
<b>Location:</b> Dumuria Upazila of Khulna District	<b>Location:</b> Batiaghata Upazila of Khulna District	of Khulna District	Ina DistrictLowest: 20 m()Highest: 263 mAverage: 30 m•	(Monsoon Season): July- September •River Bank Overflow Due to Normal Flood:	•Salinity: N/A •Water Quality: N/A •Cross-Section: N/A			
TRIBUTARY	DISTRIBUTARY	BRANCH	Nature:	Yes				
X	Х	Х	Meandering					
		SUGANDHA RIV Tidal, Po	<b>ER; BWDB Id:</b> erennial River	SW-90				
OFFTAKE	OUTFALL	TRAVEL PATH	DESCRIPTION	DISCHARGE	<b>BWDB STATION</b>			
Hilly Area/ River/ Haor/ Baor/ Beel:	River/ Haor/ Baor/ Beel/Sea:	Nalchity, Jhalokati	Length: 21 km	•Flow Less Months: N/A •Low Flow Months (Dry	•Waterlevel: SW 37- Jhalokati (TDWL)			
Kirtonkhola River	Bishkhali River	Sadar Upazila of Jhalokati District;	Width:	Season): February-April •High Flow Months	•Discharge: N/A •Sediment Discharge:			
<b>Location:</b> Nalchity Upazila of Jhalokati District	<b>Location:</b> Jhalokati Sadar Upazila of Jhalokati District	Barisal Sadar (Kotwali) of Barisal District	Lowest: 279 m Highest: 603 m Average: 400 m	September•Salinity: N/A•River Bank Overflow•Water QualityDue to Normal Flood:•Cross-Section	N/A •Salinity: N/A •Water Quality: N/A •Cross-Section: N/A			
TRIBUTARY	DISTRIBUTARY	BRANCH	Nature:	Yes •Highest tidal range 1.60 m				
X	х	х	Meandering					

SHAYNDA RIVER; BWDB Id: SW-91 Tidal, Perennial River								
OFFTAKE	OUTFALL	TRAVEL PATH	DESCRIPTION	DISCHARGE	<b>BWDB STATION</b>			
Hilly Area/ River/ Haor/ Baor/ Beel:	River/ Haor/ Baor/ Beel/Sea:	Babuganj, Wazirpur, Banaripara Upazila of	Sabuganj, Wazirpur, Length: 61 km Low Flow Months (Dry d		•Waterlevel: N/A •Discharge: N/A			
Arial Khan River	Kacha River	Barisal District; Nesarabad	Width:	Season): February-April •High Flow Months	•Sediment Discharge: N/A			
<b>Location:</b> Babuganj Upazila of Barisal District	<b>Location:</b> Pirojpur Sadar Upazila of Pirojpur District	(Swarupkati), Kawkhali, Pirojpur Sadar Upazila of Pirojpur District	Lowest: 334 m Highest: 950 m Average: 590 m	<ul> <li>(Monsoon Season): July-September</li> <li>•River Bank Overflow</li> <li>Due to Normal Flood: Yes</li> </ul>	•Salinity: N/A •Water Quality: N/A •Cross-Section: N/A			
TRIBUTARY	DISTRIBUTARY	BRANCH	Nature:	•Highest tidal range 1.75 m				
Nunda-Otra, Satla- Harta-Natherkanda	Х	Х	Meandering	111				
	SOYA	-HARINBHANGA Tidal, Pere	RIVER; BWDB nnial River	Id: SW-92				
OFFTAKE	OUTFALL	TRAVEL PATH	DESCRIPTION	DISCHARGE	<b>BWDB STATION</b>			
Hilly Area/ River/	River/ Haor/ Baor/		Length: 38 km	•Flow Less Months: N/A •Low Flow Months (Dry	•Waterlevel: N/A •Discharge: N/A			
Haor/ Baor/ Beel: Raimangal River	Beel/Sea: Bay of Bengal	Shyamnagar Upazila	Width:	Season): February-April •High Flow Months	•Sediment Discharge: N/A			
<b>Location:</b> Shyamnagar Upazila of Satkhira District	<b>Location:</b> Shyamnagar Upazila of Satkhira District	of Satkhira District	Lowest: 608 m Highest: 3899 m Average: 2998 m	(Monsoon Season): July- September •River Bank Overflow	•Salinity: N/A •Water Quality: N/A •Cross-Section: N/A			
TRIBUTARY	DISTRIBUTARY	BRANCH	Nature:	<b>Due to Normal Flood:</b> Yes				
X	х	х	Meandering					

	SHAPMARA-HABRA (KHUTIKKHALI) RIVER; BWDB Id: SW-93 Tidal, Perennial River					
OFFTAKE	OUTFALL	TRAVEL PATH	DESCRIPTION	DISCHARGE	<b>BWDB STATION</b>	
Hilly Area/ River/ Haor/ Baor/ Beel: Ichamati-Kalindi	<b>River/ Haor/ Baor/</b> <b>Beel/Sea:</b> Galghasia (Gutia		Length: 28 km	•Flow Less Months: N/A •Low Flow Months (Dry Season): February-April	•Waterlevel: SW 255- Shobhanali (TDWL) •Discharge: N/A	
River	Khali) River	Debhata, Kaliganj, Assasuni Upazila of	Assasuni Unazila of Width:	•High Flow Months	•Sediment Discharge:	
<b>Location:</b> Debhata Upazila of Satkhira District	<b>Location:</b> Assasuni Upazila of Satkhira District	Satkhira District Lowest: 24 m Highest: 61 m Average: 28 m	(Monsoon Season): July- September •River Bank Overflow Due to Normal Flood:	N/A •Salinity: N/A •Water Quality: N/A •Cross-Section: N/A		
TRIBUTARY	DISTRIBUTARY	BRANCH	Nature:	Nature: MeanderingYes •Highest tidal range 3.75 m		
х	Kankshiali	Х	Meandering			
			R; BWDB Id: SV I, Seasonal River	N-94		
OFFTAKE	OUTFALL	TRAVEL PATH	DESCRIPTION	DISCHARGE	<b>BWDB STATION</b>	
Hilly Area/ River/ Haor/ Baor/ Beel:	River/ Haor/ Baor/ Beel/Sea:		Length: 18 km	•Flow Less Months: January-April	•Waterlevel: N/A •Discharge: N/A •Sediment Discharge:	
Bhadra River	Bhadra River	Dumuria, Batiaghata Upazila of Khulna	Width:	•Low Flow Months (Dry Season): N/A	N/A	
<b>Location:</b> Dumuria Upazila of Khulna District	<b>Location:</b> Dumuria Upazila of Khulna District	District	Lowest: 16 m Highest: 203 m Average: 100 m	<ul> <li>High Flow Months (Monsoon Season): July- September •River Bank Overflow Due to Normal Flood: </li> </ul>	•Salinity: N/A •Water Quality: N/A •Cross-Section: N/A	
TRIBUTARY	DISTRIBUTARY	BRANCH	Nature:	Yes		
X	х	х	Meandering			

SIRAJPUR HAOR RIVER; BWDB Id: SW-95 Tidal, Seasonal River					
OFFTAKE	OUTFALL	TRAVEL PATH	DESCRIPTION	DISCHARGE	<b>BWDB STATION</b>
Hilly Area/ River/	River/ Haor/	Khakaa Urarila of	Length: 21 km	•Flow Less Months: January-April	•Waterlevel: N/A •Discharge: N/A
Haor/ Baor/ Beel: Garai River	Baor/ Beel/Sea: Garai River	Khoksa Upazila of Kushtia District; Pangsha Upazila of	Width:	•Low Flow Months (Dry Season): N/A	•Sediment Discharge: N/A
<b>Location:</b> Khoksa Upazila of Kushtia District	<b>Location:</b> Sreepur Upazila of Magura District	Rajbari District;LowestSreepur Upazila ofHighest	Lowest: 28 m Highest: 60 m Average: 35 m	•High Flow Months (Monsoon Season): July- September •River Bank Overflow	•Salinity: N/A •Water Quality: N/A •Cross-Section: N/A
TRIBUTARY	DISTRIBUTARY	BRANCH	Nature:	<b>Due to Normal Flood:</b> Yes	
X	Chatra	Х	Meandering		
		· · · · · · · · · · · · · · · · · · ·	BWDB Id: SW-96 ennial River	5	
OFFTAKE	OUTFALL	TRAVEL PATH	DESCRIPTION	DISCHARGE	<b>BWDB STATION</b>
Hilly Area/ River/ Haor/ Baor/ Beel:	River/ Haor/ Baor/ Beel/Sea:	Abhaynagar,	Length: 15 km	•Flow Less Months: N/A •Low Flow Months (Dry	•Waterlevel: N/A •Discharge: N/A
Mukteshwari Teka River	Haparkhali River Keshabpur Upazila of	Width:	Season): February-April •High Flow Months	•Sediment Discharge: N/A	
<b>Location:</b> Abhaynagar Upazila of Jessore District	<b>Location:</b> Dumuria Upazila of Khulna District	Jessore District; Dumuria Upazila of Khulna District	Lowest: 28 m Highest: 74 m Average: 51 m	(Monsoon Season): July- September •River Bank Overflow Due to Normal Flood: Yes	•Salinity: N/A •Water Quality: N/A •Cross-Section: N/A
TRIBUTARY	DISTRIBUTARY	BRANCH	Nature:	1 05	
x	Х	Х	Meandering		

HARIHAR RIVER; BWDB Id: SW-97 Tidal, Seasonal River					
OFFTAKE	OUTFALL	TRAVEL PATH	DESCRIPTION	DISCHARGE	<b>BWDB STATION</b>
Hilly Area/ River/ Haor/ Baor/ Beel:	River/ Haor/ Baor/ Beel/Sea:		Length: 37 km	•Flow Less Months: January-April	•Waterlevel: N/A •Discharge: N/A
Lowland	Haparkhali River	Manirampur, Keshabpur Upazila of Jessore	Width:	•Low Flow Months (Dry Season): N/A	•Sediment Discharge: N/A
<b>Location:</b> Manirampur Upazila of Jessore District	<b>Location:</b> Keshabpur Upazila of Jessore District	District Lowest: 20 Highest: 176 Average: 35		(Monsoon Season): July-	•Salinity: N/A •Water Quality: N/A •Cross-Section: N/A
TRIBUTARY	DISTRIBUTARY	BRANCH		<b>Due to Normal Flood:</b> Yes	
X	Х	Х	Meandering		
		HAMKURA RIVER; Non-tidal, Sea		98	
OFFTAKE	OUTFALL	TRAVEL PATH	DESCRIPTION	DISCHARGE	<b>BWDB STATION</b>
Hilly Area/ River/ Haor/ Baor/ Beel:	River/ Haor/ Baor/ Beel/Sea:		Length: 11 km	•Flow Less Due to Sedimentation •Flow Less Months: N/A	•Waterlevel: N/A •Discharge: N/A •Sediment
Lowland (Beel Dakatia)	$\sum_{i=1}^{n}  A_i ^2 = \sum_{i=1}^{n}  A_i ^2 $	Width: Lowest: 6 m	•Low Flow Months (Dry Discharge	Discharge: N/A •Salinity: N/A	
<b>Location:</b> Dumuria Upazila of Khulna District	<b>Location:</b> Dumuria Upazila of Khulna District		Highest: 70 m Average: 20 m	(Monsoon Season): N/A N/A	•Water Quality: N/A •Cross-Section: N/A
TRIBUTARY	DISTRIBUTARY	BRANCH	Nature:	<b>Due to Normal Flood:</b> No	
X	x	x	Meandering		

HARIA RIVER; BWDB Id: SW-99 Tidal, Seasonal River					
OFFTAKE	OUTFALL	TRAVEL PATH	DESCRIPTION	DISCHARGE	<b>BWDB STATION</b>
Hilly Area/ River/ Haor/ Baor/ Beel:	River/ Haor/ Baor/ Beel/Sea:		Length: 14 km	•Flow Less Months: January-April	•Waterlevel: N/A •Discharge: N/A
Gunkhali River	Sibsa River	Paikgachha Upazila of Width:	•Low Flow Months (Dry Season): N/A	•Sediment Discharge: N/A	
<b>Location:</b> Paikgachha Upazila of Khulna District	<b>Location:</b> Paikgachha Upazila of Khulna District	Knuina District	Khulna DistrictLowest: 5 mIHighest: 60 m(NAverage: 32 mSet	•High Flow Months (Monsoon Season): July- September	•Salinity: N/A •Water Quality: N/A •Cross-Section: N/A
TRIBUTARY	DISTRIBUTARY	BRANCH	Nature:	•River Bank Overflow Nature: Due to Normal Flood:	
х	Х	Х	Meandering	Yes	
		HAPARKHALI RIV Tidal, S	VER; BWDB Id: S easonal River	W-100	
OFFTAKE	OUTFALL	TRAVEL PATH	DESCRIPTION	DISCHARGE	<b>BWDB STATION</b>
Hilly Area/ River/ Haor/ Baor/ Beel:	River/ Haor/ Baor/ Beel/Sea:	Kalaroa Upazila of	Length: 49 km	•Flow Less Months: January-April	•Waterlevel: SW 27- Keshabpur •Discharge: N/A
Kapotakshi River	Teliganga-Ghengrail River	Satkhira District; Keshabpur Upazila of	Width:	Season): N/A •Sediment I	•Sediment Discharge: N/A
<b>Location:</b> Kalaroa Upazila of	<b>Location:</b> Dumuria Upazila of	Jessore District; Dumuria Upazila of Khulna District	Lowest: 14 m Highest: 94 m	(Monsoon Season): July- September	•Salinity: N/A •Water Quality: N/A
Satkhira District	Khulna District	Khulna District	Average: 23 m	•River Bank Overflow Due to Normal Flood:	•Cross-Section: N/A
TRIBUTARY	DISTRIBUTARY	BRANCH	Nature:	Yes •Highest tidal range 0.35	
Hari, Harihar	Bhadra	Х	Meandering	m	

HABARKHALI RIVER; BWDB Id: SW-101 Tidal, Perennial River					
OFFTAKE	OUTFALL	TRAVEL PATH	DESCRIPTION	DISCHARGE	<b>BWDB STATION</b>
Hilly Area/ River/	River/ Haor/ Baor/		Length: 8 km	•Flow Less Months: N/A	•Waterlevel: N/A •Discharge: N/A
Haor/ Baor/ Beel: Bhadra River	Beel/Sea: Sibsa River	Paikgachha Upazila of	Width:	•Low Flow Months (Dry Season): February-April	•Sediment Discharge: N/A
<b>Location:</b> Paikgachha Upazila of Khulna District	<b>Location:</b> Paikgachha Upazila of Khulna District	Khulna DistrictLowest: 260 m Highest: 370 m Average: 262 m•Hig (Mor Septe		•High Flow Months (Monsoon Season): July- September •River Bank Overflow	•Salinity: N/A •Water Quality: N/A •Cross-Section: N/A
TRIBUTARY	DISTRIBUTARY	BRANCH	Nature:	<b>Due to Normal Flood:</b> Yes	
X	X	Х	Meandering		
	HI	SNA-JHANJA RIVI Tidal, Seas	E <b>R; BWDB Id: S</b> sonal River	W-102	
OFFTAKE	OUTFALL	TRAVEL PATH	DESCRIPTION	DISCHARGE	<b>BWDB STATION</b>
Hilly Area/ River/ Haor/ Baor/ Beel:	River/ Haor/ Baor/ Beel/Sea:	Daulatpur, Mirpur,	Length: 55 km	•Flow Less Months: January-April	•Waterlevel: N/A •Discharge: N/A
Ganga River	Mathabhanga River	Bheramara Upazila of Kushtia District;	Width:	•Low Flow Months (Dry Season): N/A	•Sediment Discharge: N/A
<b>Location:</b> Daulatpur Upazila of Kushtia District	<b>Location:</b> Gangni Upazila of Meherpur District	Gangni Upazila of Lowes Meherpur District Highes	Lowest: 10 m Highest: 50 m Average: 30 m	(Monsoon Season): July-	•Salinity: N/A •Water Quality: N/A •Cross-Section: N/A
TRIBUTARY	DISTRIBUTARY	BRANCH	Nature:	<b>Due to Normal Flood:</b> Yes	
X	X	Х	Meandering	100	

# 2.7 Distributaries, Tributaries & Branches of Rivers

BWDB Id	River	Tributary	Distributary	Branch
NW-1.	Akhira-Maccha	Х	Х	Х
NW-2.	Atrai	Gadai, Chiknai, Choto Jamuna, Barnai, Baral Upper (Baral- Nandakuja)	Fakirni, Shib	Shirmakhali Khal, Atrai (Naogaon- Natore), Baral Lower (Pabna), Besani
NW-3.	Atrai (Dinajpur)	Gaveshwari	Х	х
NW-4.	Atrai (Naogaon- Natore)	Iramati, Nagar Lower (Bogra-Natore)	Х	х
NW-5.	Atrai (Pabna)	Х	Х	х
NW-6.	Alai	Х	Х	х
NW-7.	Alai Kumari (Burail)	Х	Х	х
NW-8.	Ichamati (Dinajpur)	Х	Х	х
NW-9.	Ichamati (Pabna)	Х	Atrai (Pabna)	х
NW-10.	Ichamati (Bogra)	Х	Garaiya Khal	Х
NW-11.	Ichamati (Bogra- Sirajganj)	Monas	Х	X
NW-12.	Iramati	Х	Х	х
NW-13.	Karatoya	Chawai, Talma, Satnai, Ghoramara, Teesta (Panchagarh), Pathraj, Belan	Gaveshwari, Dhepa	Atrai (Dinajpur)
NW-14.	Karatoya (Nilphamari)	Ghirnai, Nalshisa, Akhira-Maccha, Gangnai	Katakhali (Gaibandha), Nagar Lower(Bogra- Natore), Bhadai (Bogra)	Maila
NW-15.	Kageshwari	Х	Х	х
NW-16.	Katakhali (Gaibandha)	Alai, Naleya	Х	х
NW-17.	Kala	Х	Х	Х
NW-18.	Kalapani	X	Х	Х
NW-19.	Kaludaha	Banni	Х	Х
NW-20.	Kumlal-Nautara	Х	Х	X

BWDB Id	River	Tributary	Distributary	Branch
NW-21.	Kurum	Jamuna (Panchagarh)	х	Х
NW-22.	Kulik	Х	Х	Х
NW-23.	Khar Kharia- Tilai	Х	Х	х
NW-24.	Khalsadingi	Х	Х	Х
NW-25.	Gadai	Х	х	Х
NW-26.	Gaveshwari	Х	Х	Х
NW-27.	Ganges (Padma)	Mahananda Lower (Nawabganj)	Baral Upper (Baral- Nandakuja), Mathabhanga, Garai, Ichamati (Pabna), Badai, Chandana- Barasia	х
NW-28.	Gangnai	Х	х	Х
NW-29.	Gidari	Х	х	Х
NW-30.	Girai	Х	Х	Х
NW-31.	Guksi	Х	Х	Х
NW-32.	Gobra	Х	х	Х
NW-33.	Gohala	Kaludaha	Х	Х
NW-34.	Garaiya Khal	X	X	Х
NW-35.	Ghaghat	Alai Kumari (Burail), Lenga	Alai	Х
NW-36.	Ghirnai	Х	Х	Kala
NW-37.	Ghoramara	Kurum, Sui	х	Х
NW-38.	Chawai	Borka	Х	Х
NW-39.	Chiknai	X	X	Х
NW-40.	Chikli	X	X	Х
NW-41.	Ciri	X	X	Х
NW-42.	Chhiri	X	X	Х
NW-43.	Chungabhanga	X	X	Х
NW-44.	Satnai	X	X	Х

#### (Table 2.1 continued)

(Table 2.1	continued)
	/

BWDB Id	River	Tributary	Distributary	Branch
NW-45.				
NW-46.	Choto Dhepa	Patharghata, Bhulli	Х	X
NW-47.	Choto Jamuna	Khar Kharia-Tilai, Ciri, Guksi, Tulshi Ganga	Chhiri	x
NW-48.	Choto Sinua	Х	Х	x
NW-49.	Tangon	Sinua, Shoz	Х	x
NW-50.	Dahuk	Х	Х	X
NW-51.	Dhepa	Choto Dhepa	X	X
NW-52.	Talma	Х	X	X
NW-53.	Teesta	Burail, Buri Teesta, Shemlajan	Ghaghat	Sati- Sarnamati- Bhateshwari
NW-54.	Teesta (Panchagarh)	х	Х	x
NW-55.	Tirnai (Thakurgaon)	х	Х	X
NW-56.	Tirnai (Panchagarh)	Х	X	X
NW-57.	Tulshi Ganga	Chhiri, Harabati	Х	x
NW-58.	Dudhkumar	Phulkumar	Х	X
NW-59.	Deonai- Charalkata- Jamuneshwari	Chungabhanga, Dhaijan, Bullai, Chikli, Palimari	х	x
NW-60.	Dharla	Maldaha, Gidari, Ratnai (Lalmonirhat)	Х	x
NW-61.	Dhaijan	Х	Х	Х
NW-62.	Dhum	Х	Х	х
NW-63.	Narth	Х	X	X
NW-64.	Nalshisa	X	X	X
NW-65.	Naleya	X	X	X
NW-66.	Nagar Upper	Tirnai (Thakurgaon), Petki	Х	X
NW-67.	Nagar Lower (Bogra-Natore)	х	Х	x
NW-68.	Narode	Х	Х	X
NW-69.	Palimari	X	Х	X

(Table 2.1	continued)
(	

BWDB Id	River	Tributary	Distributary	Branch
NW-70.	Pagla	х	Х	Х
NW-71.	Patharghata	Х	Х	Х
NW-72.	Pathraj	Х	Х	Х
NW-73.	Punarbhaba	Dhepa, Narth	X	X
NW-74.	Petki	X	X	X
NW-75.	Fakirni	Shib	X	X
NW-76.	Phulkumar	Х	Х	X
NW-77.	Brahmaputra- Jamuna	Ghaghat, Teesta, Dudhkumar, Dharla, Badai, Kageshwari, Girai	Monas	Hura Sagor
NW-78.	Baral Upper (Baral- Nandakuja)	Narode	Musakhan	N/A
NW-79.	Baral Lower (Pabna)	Х	Х	Х
NW-80.	Bangali	Kalapani, Ichamati (Bogra), Karatoya (Nilphamari), Katakhali (Gaibandha), Garaiya Khal	Banni, Kaludaha	Ichamati (Bogra- Sirajganj)
NW-81.	Badai	Atrai (Pabna)	Х	Х
NW-82.	Barnai	Fakirni	Х	Х
NW-83.	Banni	Х	Gohala	Х
NW-84.	Burail	Х	Х	Х
NW-85.	Bullai	Х	Х	Х
NW-86.	Burikhora	Х	X	X
NW-87.	Buri Teesta	Dhum, Kumlal-Nautara	X	X
NW-88.	Berong	Gobra	X	X
NW-89.	Belan	X	X	X
NW-90.	Besani	Bhadai (Bogra)	X	X
NW-91.	Borka	Х	Х	X
NW-92.	Bhadai (Bogra)	Х	Х	X
NW-93.	Bhulli	X	Х	X

(Table 2.1	continued)
------------	------------

BWDB Id	River	Tributary	Distributary	Branch
NW-94.	Versha	Х	Х	Х
NW-95.	Mahananda Upper (Panchagarh)	Tirnai (Panchagarh), Ramchandi	Х	Х
NW-96.	Mahananda Lower (Nawabganj)	Punarbhaba, Pagla	Х	х
NW-97.	Maila	Х	Х	Х
NW-98.	Maldaha	Х	Ratnai (Lalmonirhat)	Х
NW-99.	Musakhan	Х	Narode	Х
NW-100.	Monas	X	Х	Х
NW-101.	Jamuna (Panchagarh)	х	Х	Х
NW-102.	Ratnai (Lalmonirhat)	X	Х	X
NW-103.	Ramchandi	Х	Х	х
NW-104.	Rakhasini- Tetulia (Tulai)	X	Х	Х
NW-105.	Lenga	Х	Х	х
NW-106.	Lona	Х	х	Х
NW-107.	Shib	Х	X	Х
NW-108.	Sati-Sarnamati- Bhateshwari	х	Х	Х
NW-109.	Shemlajan	Singimari	х	х
NW-110.	Shirmakhali Khal	х	Х	Х
NW-111.	Singimari	Х	Х	х
NW-112.	Sui	X	X	X
NW-113.	Sinua	Choto Sinua	X	X
NW-114.	Shoz	X	X	X
NW-115.	Harabati	X	X	Х
NW-116.	Hura Sagor	Bangali, Gohala, Atrai, Ichamati (Pabna)	Х	х

## Table 2.2 Distributaries, Tributaries & Branches of Rivers of North Central Region

BWDB Id	River	Tributary	Distributary	Branch
NC-1.	Aiman-Akhila	Х	Aiman-Mobari	Х
NC-2.	Aiman-Mobari	Х	X	X
NC-3.	Arial Khan (Narsingdi)	X	Х	X
NC-4.	Ichamati (Manikganj)	Joypara Khal, Ilishmari	Ichamati (Serajdikhan)	х
NC-5.	Ichamati (Serajdikhan)	Taltala Khal	Х	х
NC-6.	Ilishmari	Х	Х	Х
NC-7.	Alongjani	Х	Х	Х
NC-8.	Katakhali	Х	X	X
NC-9.	Kaliganga (Manikganj)	Old Dhaleswari, Gangdubi	Х	X
NC-10.	Khiro (Trishal)	Mahari, Aiman-Akhila	Х	х
NC-11.	Khiro (Bhaluka)	Baksatra, Bajja-Medhua	Х	Х
NC-12.	Gangdubi	Х	X	Х
NC-13.	Gazikhali	Х	X	X
NC-14.	Goallar Khal	Х	X	Х
NC-15.	Chatal	Х	X	Х
NC-16.	Chapai	Х	X	Х
NC-17.	Chilai	X	X	Х
NC-18.	Joypara Khal	Х	X	X
NC-19.	Jharkata	Х	X	X
NC-20.	Jinjiram*	Х	Mora Jinjiram	X
NC-21.	Jhinai	Chatal	Jharkata, Chapai	Bairan
NC-22.	Tungi Khal	X	X	X
NC-23.	Tanki Khal	Х	X	x
NC-24.	Taltala Khal	Х	Х	X
NC-25.	Turag	Bangshi (Savar), Salda, Labundha, Goallar Khal	Tungi Khal, Buriganga	X
NC-26.	Tulashikhali Khal	Х	X	х

BWDB Id	River	Tributary	Distributary	Branch
NC-27.	Dhaleswari	Bangshi, Buriganga, Sitalakhya, Ichamati (Serajdikhan)	Pungli, Alongjani, Louhajang, Bangshi (Savar)	Kaliganga (Manikganj), Gazikhali
NC-28.	Nagda Khal	Х	х	Х
NC-29.	Nangla	Х	Х	Х
NC-30.	Naljuri Khal	Х	Х	Х
NC-31.	Nangli	Pungli, Hai	Х	Х
NC-32.	Padma	Ichamati (Manikganj), Katakhali	Taltala Khal, Joypara Khal, Ilishmari	Х
NC-33.	Pagaria-Shila	Х	Х	Х
NC-34.	Paruli Khal	Х	Х	Х
NC-35.	Paharia	Х	х	Х
NC-36.	Old Dhaleswari	Х	Gangdubi	Х
NC-37.	Old Brahmaputra	Jinjiram, Mora Jinjiram	Jhinai, Sitalakhya, Sutia, Banar Lower, Arial Khan (Narsingdi), Banar Upper, Aiman-Akhila	Х
NC-38.	Pungli	Х	х	Х
NC-39.	Bangshi	Jhinai, Louhajang, Tanki Khal, Hai	Turag, Boshkhalir Khal	Nangli
NC-40.	Bangshi (Savar)	Х	Х	Х
NC-41.	Brahmaputra (Narsingdi- Munshiganj)	Sonakhali Khal, Menikhali	Х	Х
NC-42.	Baksatra	Х	Х	Х
NC-43.	Bajja-Medhua	Х	Х	Х
NC-44.	Banar Upper	Aiman-Mobari	Bangshi, Khiro (Trishal), Bajja- Medhua	Х
NC-45.	Banar Lower	Sutia, Khiro (Bhaluka)	X	Х
NC-46.	Balu	Tungi Khal, Nagda Khal, Chilai	Х	х
NC-47.	Buriganga	Х	Х	Х
NC-48.	Bairan	Х	Х	Х
NC-49.	Boshkhalir Khal	Х	Х	Х

#### (Table 2.2 continued)

BWDB Id	River	Tributary	Distributary	Branch
NC-50.	Mora Jinjiram	х	Х	Х
NC-51.	Mahari	Х	Х	Х
NC-52.	Menikhali	Х	Х	Х
NC-53.	Labundha	Х	Х	X
NC-54.	Louhajang	Alongjani, Boshkhalir Khal	Х	X
NC-55.	Sitalakhya	Balu, Banar Lower	Nagda Khal	Х
NC-56.	Saldha	х	Х	Х
NC-57.	Suti	Х	Х	Х
NC-58.	Sutia	Х	Mahari	Pagaria-Shila
NC-59.	Sonakhali Khal	Х	Х	Х
NC-60.	Hai	Nangla, Chapai	X	X
NC-61.	Haridoya	X	Brahmaputra (Narsingdi- Munshiganj)	X

#### (Table 2.2 continued)

## Table 2.3 Distributaries, Tributaries & Branches of Rivers of North East Region

BWDB Id	River	Tributary	Distributary	Branch
NE-1.	Atrakhali	Kalapani Jhora	Х	х
NE-2.	Abua (Nandia Gang)	Х	Х	х
NE-3.	Amri Khal	Х	Nokla-Sundrakasi	х
NE-4.	Isdhar Khal- Barbhanga	Х	Х	х
NE-5.	Updakhali	Atrakhali, Kharno-Balja, Gumai	Х	X
NE-6.	Umiyam	Х	Х	X
NE-7.	Karnajhora	Х	Х	х
NE-8.	Kharno-Balja	х	Х	Х
NE-9.	Koris	Х	Х	Х
NE-10.	Kacha Matia	Х	Х	Х
NE-11.	Kapna	Bekra, Pora Khal-Khaiya	X	Х
NE-12.	Kamarkhal	X	X	Х
NE-13.	Kamarkhali	Х	X	Х
NE-14.	Kaldahar- Kanyakul	Dolta	Х	х
NE-15.	Kalni	Kamarkhali	Х	х
NE-16.	Kalapani Jhora	х	Х	Х
NE-17.	Kushiyara	Juri, Naljur, Manu, Isdhar Khal-Barbhanga	Sonai-Bordal	Bijna- Guinggajuri, Bibiana
NE-18.	Korangi	Х	Х	Х
NE-19.	Khazenchi	Х	Kamarkhal	Х
NE-20.	Khasimara	Х	Х	х
NE-21.	Khepa	X	X	X
NE-22.	Khowai	X	X	X
NE-23.	Gumai	X	Atrakhali	X
NE-24.	Ghagtia	Satar Khali	X	X
NE-25.	Ghanura-Bagala (Bukha)	Botor Khal	Х	х
NE-26.	Ghora Utra	Singua	Х	Х

(Table 2	2.3	continued)
		· · · ·

BWDB Id	River	Tributary	Distributary	Branch
NE-27.	Chamti	Kalni, Betair	Х	x
NE-28.	Chitalkhali	Dudhda	Х	x
NE-29.	Chela	Х	Х	x
NE-30.	Jaflong-Dauki	Х	Х	x
NE-31.	Jalia Chara (Bholaganj)	Umiyam	Х	x
NE-32.	Jalukhali (Chalti)	х	Х	x
NE-33.	Juri	Х	Х	x
NE-34.	Dauka	Khazenchi	Naljur	x
NE-35.	Dhala	Х	Х	x
NE-36.	Dudhda	Х	Х	x
NE-37.	Dolta	Х	Х	X
NE-38.	Dhanu	Piyain (Sunamganj- Netrakona), Mora Surma, Magra, Narasunda	х	x
NE-39.	Dhalai-Bishnai	Х	Х	x
NE-40.	Dhalai (Maulvibazar)	х	Х	x
NE-41.	Nokla- Sundrakasi	X	Lain	X
NE-42.	Narasunda	Bathail, Saiduli-Baruni	Х	x
NE-43.	Naljur	Bhabna-Bashia-Bahia Gang, Kamarkhal	Х	x
NE-44.	Noya Gang (Khasiamara)	x	Х	x
NE-45.	Naya Gang (Jaintiapur)	Bar Gang	Х	X
NE-46.	Netai	Х	Satar Khali	Bedori Khal
NE-47.	Patnai Paikartala	Х	Х	X
NE-48.	Pabijuri-Kusi Gang-Kusiya	Khepa, Nokla- Sundrakasi	Kapna, Koris	x
NE-49.	Piyain (Sylhet- Sunamganj)	Dhala, Jalia Chara (Bholaganj), Chela	Х	x
NE-50.	Piyain (Sunamganj- Netrakona)	Kaldahar-Kanyakul	X	x

l

(Table 2.3 continued)

BWDB Id	River	Tributary	Distributary	Branch
NE-51.	Old Surma	х	Х	Х
NE-52.	Pora Khal- Khaiya	Koris	Khepa	х
NE-53.	Botor Khal	Х	Dauka	х
NE-54.	Bar Gang	Х	Х	Х
NE-55.	Baulai (Balua)	Patnai Paikartala, Surma, Someswari (Dharmapasha), Bhogai Kangsho	Kaldahar-Kanyakul	x
NE-56.	Bathail	Х	Х	Х
NE-57.	Baloi	Х	Sinai	Х
NE-58.	Bijna- Guinggajuri	Korangi, Lungla	Х	х
NE-59.	Bibiana	Х	Х	Х
NE-60.	Bekra	х	Х	Х
NE-61.	Betair	Х	Х	Х
NE-62.	Bedori Khal	X	X	Х
NE-63.	Bhabna-Bashia- Bahia Gang	Х	Х	х
NE-64.	Bhogai Kangsho	Malijhi, Ghagtia, Netai	Х	Х
NE-65.	Magra	Sinai	Saiduli-Baruni	Baloi
NE-66.	Manu	Dhalai (Maulvibazar)	Х	Х
NE-67.	Mora Surma	Lauranjani	Betair	Х
NE-68.	Moharoshi	X	Х	Х
NE-69.	Mohasingh	Ghanura-Bagala (Bukha)	Х	Х
NE-70.	Malijhi	Moharoshi	X	Х
NE-71.	Mirgi	Karnajhora	X	Х
NE-72.	Jadukata-Rakti	X	Patnai Paikartala, Baulai (Balua)	х
NE-73.	Lungla	Х	Х	Х
NE-74.	Lain	X	Х	Х
NE-75.	Lauranjani	X	X	Х
NE-76.	Lubha	Amri Khal	X	Х

BWDB Id	River	Tributary	Distributary	Branch
NE-77.	Saiduli-Baruni	х	х	х
NE-78.	Satar Khali	X	X	х
NE-79.	Sari Gowain	Lain, Naya Gang (Jaintiapur), Jaflong- Dauki, Kapna	Bar Gang, Pora Khal- Khaiya, Bekra	Х
NE-80.	Sinai	Х	Х	х
NE-81.	Singua	Х	Х	х
NE-82.	Sutang	X	X	x
NE-83.	Surma	Lubha, Pabijuri-Kusi Gang-Kusiya, Sari Gowain, Noya Gong (Khasiamara), Khasimara, Jalukhali (Chalti), Piyain (Sylhet- Sunamganj), Jadukata- Rakti	Bhabna-Bashia-Bahia Gang, Botor Khal, Piyain (Sunamganj- Netrakona), Old Surma	х
NE-84.	Sonai-Bordal	Х	Х	Х
NE-85.	Someswari	X	X	X
NE-86.	Someswari (Dharmapasha)	x	х	X
NE-87.	Someswari (Sreebardi- Jhenaigati)	X	Х	Х

#### (Table 2.3 continued)

## Table 2.4 Distributaries, Tributaries & Branches of Rivers of Eastern Hills Region

BWDB Id	River	Tributary	Distributary	Branch
EH-1.	Ichamati (Rangamati)	X	Х	x
EH-2.	Eidgoan	Х	Х	Х
ЕН-3.	Karnafuli	Ichamati, Halda, Tuilianpui or Sazal Lui, Thega or Kawpui, Shuvalong-maram Chhara, Bhandarjuri Khal, Sylok Khal, Hirar Chhara	Х	Х
EH-4.	Kasalang	Gangaram Chhara, Shishok Chhara, Maini	Х	Х
EH-5.	Chingri (Chengi)	Х	Х	х
ЕН-6.	Dolu Khal- Tankabati Khal	X	X	X
EH-7.	Naf	Х	Х	Х
EH-8.	Bura Matamuhuri	X	X	X
EH-9.	Bakkhali	Dochhari Chhara	Х	Х
EH-10.	Bharuakhali Khal	X	Х	X
EH-11.	Bholakhal	Х	Х	Х
EH-12.	Maini	Chaudharalma Chhara, Choto Merung Chhara	Х	X
EH-13.	Matamuhuri	Lama Chhara, Popa or Bopa Chhara, Bamu Khal, Eyanchi Khal	Bura Matamuhuri, Bholakhal	Х
EH-14.	Rangkhaing	Gaba Chhara	Х	Х
EH-15.	Sangu	Dolu Khal-Tankabati Khal, Sowark Chhara	X	X
EH-16.	Halda	Dhurong Khal, Sarta Khal, Bowalia Khal	Х	Х

l

## Table 2.5 Distributaries, Tributaries & Branches of Rivers of South East Region

BWDB Id	River	Tributary	Distributary	Branch
SE-1.	Arsi-Nalia	х	Х	х
SE-2.	Kakri	х	Х	х
SE-3.	Kasti	х	Х	х
SE-4.	Gomti	х	Х	х
SE-5.	Ghungghur	Х	X	x
SE-6.	Little Feni	Х	X	х
SE-7.	Dakatia	Х	Х	X
SE-8.	Dasadia	Х	Х	X
SE-9.	Titas	Buri, Bijni, Lahar, Sonai	Dasadia	X
SE-10.	Titas (Narsingdi Sadar- Bancharampur)	Arsi-Nalia	Х	х
SE-11.	Dhanagoda	Х	Х	х
SE-12.	Feni	Mahuri, Selonia	Х	х
SE-13.	Bijni	Х	Х	х
SE-14.	Buri	Х	Х	х
SE-15.	Vulua	Х	Х	х
SE-16.	Mahuri	Х	Х	х
SE-17.	Meghna (Upper)	Dasadia, Longon Bolvodra, Titas (Narsingdi Sadar- Bancharampur)	N/A	Titas, Dhanagoda
SE-18.	Meghna (Lower)	Dakatia	Х	х
SE-19.	Lahar	X	X	Х
SE-20.	Longon Bolvodra	Kasti	Х	X
SE-21.	Salda	Ghungghur	Х	х
SE-22.	Selonia	Х	Х	Х
SE-23.	Sonai	х	Kasti	X
SE-24.	Hawra	Х	Х	Х

## Table 2.6 Distributaries, Tributaries & Branches of Rivers of South West Region

BWDB Id	River	Tributary	Distributary	Branch
SW-1	Atharbanki	Katakhali (Narail)	Bhairab (Bagerhat)	Х
SW-2	Arial Khan	Kumar (Lower)	Shaynda, Kumar (Upper), Nehalganj- Rangmatia, Kirtonkhola	Tarki, Palang
SW-3	Atai	Х	Х	Х
SW-4	Andarmanick	Х	X	х
SW-5	Afra	Х	x	Х
SW-6	Arpangasia	Sakbaria, Kholpetua	X	X
SW-7	Ichamati-Kalindi	Kankshiali	Bhairab, Shapmara- Habra (Khutikkhali), Morirchap- Labangabati, Chitra (Chuadanga)	N/A
SW-8	Kacha	Shaynda	х	Х
SW-9	Kapotakshi	Х	Sibsa, Haparkhali, Arpangasia, Koyra, Karulia	X
SW-10	Kumar (Chuadanga)	x	x	Х
SW-11	Kumar (Faridpur- Gopalganj)	Bhubaneswar	x	Х
SW-12	Kumar (Upper)	Х	х	х
SW-13	Kumar (Lower)	x	Bisarkand-Bagda Khal	Х
SW-14	Koyra	X	Sakbaria	х
SW-15	Karulia	Х	X	Х
SW-16	Kankshiali	Х	Madar Gang	Х
SW-17	Kazibacha	Hamkura, Old Passur	Chunkuri, Jhap Jhapia	X
SW-18	Katakhali (Narail)	Х	X	Х
SW-19	Katakhal (Tungipara)	Darir Gang	X	Х
SW-20	Kaliganga (Pirojpur)	Belua, Saildaha	Baleswar	Х
SW-21	Kirtonkhola	X	Khairabad	х
SW-22	Khairabad	Nehalganj-Rangmatia	X	Х

#### (Table 2.6 continued)

BWDB Id	River	Tributary	Distributary	Branch
SW-23	Kholpetua	Kapotakshi. Morirchap- Labangabati, Galghasia (Gutia Khali)	Malancha	x
SW-24	Garai	Chatra	х	Sirajpur Haor
SW-25	Gunkhali	Х	Haria	x
SW-26	Galghasia (Gutia Khali)	Х	Х	X
SW-27	Gulisakhali	Х	х	x
SW-28	Ghagar	Chatkhali	х	x
SW-29	Ghasiakhali	Panguchhi	х	x
SW-30	Chatra	Х	х	x
SW-31	Chunkuri	Х	х	X
SW-32	Chandana-Barasia	Х	х	X
SW-33	Chatkhali	Х	х	X
SW-34	Chitra (Chuadanga)	Fatki	Afra	x
SW-35	Jhap Jhapia	Х	х	x
SW-36	Tarki	Х	Nunda-Otra	x
SW-37	Tiakhali	Х	х	x
SW-38	Dhaki	Х	х	x
SW-39	Tetulia (Barisal)	Arial Khan	Lohalia	N/A
SW-40	Teliganga- Ghengrail	Х	х	X
SW-41	Daratana- Poylahara	Putimari	х	x
SW-42	Darir Gang	Х	х	X
SW-43	Deluti	Gunkhali	х	x
SW-44	Nunda-Otra	Х	х	x
SW-45	Nabaganga	Kumar (Chuadanga)	Fatki, Katakhali (Narail)	x
SW-46	Naria Khal	Х	х	x
SW-47	Nehalganj- Rangmatia	Х	Pandab	x
SW-48	Patuakhali	Х	х	x

(Table 2.6 continued)

BWDB Id	River	Tributary	Distributary	Branch
SW-49	Putimari	Х	Х	х
SW-50	Old Passur	Х	Х	х
SW-51	Passur	Sibsa, Mongla, Kazibacha	Х	х
SW-52	Pandab	Х	Х	х
SW-53	Panguchhi	Х	Х	х
SW-54	Palang	Naria Khal	Х	Х
SW-55	Fatki	Begabati	Х	Х
SW-56	Bogi	Х	Х	Х
SW-57	Burirswar-Payra	Patuakhali, Pandab	Х	Gulisakhali
SW-58	Baleswar	Bogi, Bhola (Bagerhat), Ghasiakhali, Kacha	Panguchhi	х
SW-59	Badurgachha	Х	Х	х
SW-60	Bishkhali	Х	Х	х
SW-61	Bisarkand-Bagda Khal	х	Satla-Harta- Natherkanda, Ghagar	X
SW-62	Bishnu- Kumarkhali	X	Putimari	Х
SW-63	Begabati	Х	Х	х
SW-64	Betna	Х	Х	х
SW-65	Belua	Х	Х	х
SW-66	Bhadra	Salta, Teliganga- Ghengrail	Deluti, Salta	Х
SW-67	Bhubaneswar	Х	Х	Х
SW-68	Bhairab	Afra, Atai	Betna, Kapotakshi	х
SW-69	Bhairab (Bagerhat)	Х	Х	Х
SW-70	Bhairab-Kobadak	Х	Х	х
SW-71	Bhola (Bagerhat)	X	Bogi	Х
SW-72	Mongla	X	Х	X
SW-73	Mukteshwari Teka	Х	Х	х
SW-74	Madhumati	Madaripur Bil Route, Chandana-Barasia	Atharbanki	Х

#### (Table 2.6 continued)

BWDB Id	River	Tributary	Distributary	Branch
SW-75	Morirchap- Labangabati	Х	Х	Х
SW-76	Mathabhanga	Hisna-Jhanja	Nabaganga, Kumar (Chuadanga)	Х
SW-77	Madar Gang	Х	Х	Х
SW-78	Madaripur Bil Route	Kumar (Faridpur- Gopalganj)	X	X
SW-79	Malancha	Х	х	х
SW-80	Minaj	Karulia	Х	X
SW-81	Rupsa (Khulna)	Atharbanki, Bhairab	Old Passur, Kazibacha	Х
SW-82	Rabnabad	Х	Х	Х
SW-83	Raimangal	Ichamati-Kalindi. Madar Gang	Soya-Harinbhanga	Х
SW-84	Lohalia	Х	Х	Х
SW-85	Sakbaria	Х	Х	Х
SW-86	Satla-Harta- Natherkanda	Х	X	X
SW-87	Saildaha	Ghagar	х	х
SW-88	Sibsa	Deluti. Badurgachha, Dhaki, Minaj, Haria, Habarkhali	Х	Х
SW-89	Solmari	Х	х	х
SW-90	Sugandha	Х	Х	Х
SW-91	Shaynda	Nunda-Otra, Satla-Harta- Natherkanda	X	X
SW-92	Soya- Harinbhanga	X	Х	Х
SW-93	Shapmara-Habra (Khutikkhali)	X	Kankshiali	Х
SW-94	Salta	Х	Х	х
SW-95	Sirajpur Haor	Х	Chatra	х
SW-96	Hari	X	X	X
SW-97	Harihar	X	Х	X
SW-98	Hamkura	X	X	Х
SW-99	Haria	X	X	Х

(Table	2.6	continued)
(10010		commaca)

BWDB Id	River	Tributary	Distributary	Branch
SW-100	Haparkhali	Hari, Harihar	Bhadra	х
SW-101	Habarkhali	Х	Х	х
SW-102	Hisna-Jhanja	X	Х	x

# 2.8 Distributaries, Tributaries & Branches of the Major River Systems of Bangladesh

## Annexure 1: Rivers of Bangladesh Table 2.7 Brahmaputra-Jamuna River System

River	Tributary	Distributary	Branch
Brahmaputra- Jamuna	Teesta, Ghaghat, Dudhkumar, Dharla, Badai, <u>Kageshwari,</u> <u>Girai</u>	<u>Monas</u>	Hura Sagor
Teesta	Burail, Buri Teesta, Shemlajan	Ghaghat	<u>Sati-Sarnamati-</u> Bhateshwari
Ghaghat	Alai Kumari (Burail), Lenga	<u>Alai</u>	х
Dudhkumar	<u>Phulkumar</u>	х	Х
Dharla	Maldaha, <u>Gidari, Ratnai</u> <u>(Lalmonirhat)</u>	X	X
Badai	<u>Atrai (Pabna)</u>	х	Х
Hura Sagor	Bangali, Gohala, Atrai, Ichamati (Pabna)	х	X
Buri Teesta	Dhum, Kumlal-Nautara	x	Х
Shemlajan	<u>Singimari</u>	X	X
Maldaha	X	<u>Ratnai</u> (Lalmonirhat)	X
Bangali	<u>Kalapani</u> , Ichamati (Bogra), Karatoya (Nilphamari), Katakhali (Gaibandha), <u>Garaiya</u> <u>Khal</u>	Banni, Kaludaha	Ichamati (Bogra- Sirajganj)
Gohala	Kaludaha	х	Х
Atrai	<u>Gadai, Chiknai</u> , Choto Jamuna, Barnai, Baral Upper (Baral- Nandakuja)	Fakirni, <u>Shib</u>	<u>Shirmakhali Khal,</u> Atrai (Naogaon- Natore), <u>Baral</u> <u>Lower (Pabna),</u> Besani
Ichamati (Pabna)	x	<u>Atrai (Pabna)</u>	Х
Ichamati (Bogra)	X	<u>Garaiya Khal</u>	X
Karatoya (Nilphamari)	Ghirnai, <u>Nalshisa,</u> <u>Akhira-Maccha,</u> <u>Gangnai</u>	Katakhali (Gaibandha), Nagar Lower (Bogra- Natore), <u>Bhadai</u> <u>(Bogra)</u>	<u>Maila</u>

River	Tributary	Distributary	Branch
Katakhali (Gaibandha)	<u>Alai, Naleya</u>	X	Х
Banni	Х	Gohala	Х
Kaludaha	Banni	х	Х
Ichamati (Bogra- Sirajganj)	Monas	X	X
Choto Jamuna	<u>Khar Kharia-Tilai, Ciri,</u> <u>Guksi</u> , Tulshi Ganga	<u>Chhiri</u>	Х
Barnai	Fakirni	х	Х
Baral Upper (Baral- Nandakuja)	Narode	Musakhan	N/A
Fakirni	<u>Shib</u>	х	Х
Atrai (Naogaon- Natore)	Iramati, <u>Nagar Lower</u> (Bogra-Natore)	X	Х
Besani	<u>Bhadai (Bogra)</u>	х	Х
Ghirnai	x	Х	<u>Kala</u>
Tulshi Ganga	<u>Chhiri, Harabati</u>	X	Х
Musakhan	Х	<u>Narode</u>	Х
Old Brahmaputra	Jinjiram, Mora Jinjiram	Jhinai, Sitalakhya, Sutia, Banar Lower, <u>Arial Khan</u> ( <u>Narsingdi</u> ), Banar Upper, Aiman- Akhila	Х
Jinjiram	х	<u>Mora Jinjiram</u>	Х
Jhinai	Chatal	<u>Jharkata, Chapai</u>	<u>Bairan</u>
Sitalakhya	Balu, Banar Lower	<u>Nagda Khal</u>	Х
Sutia	x	<u>Mahari</u>	Pagaria-Shila
Banar Lower	Sutia, Khiro (Bhaluka)	X	Х
Banar Upper	<u>Aiman-Mobari</u>	Bangshi, Khiro (Trishal), <u>Bajja-</u> <u>Medhua</u>	Х

River	Tributary	Distributary	Branch
Aiman-Akhila	x	<u>Aiman-Mobari</u>	Х
Balu	<u>Tungi Khal, Nagda</u> <u>Khal, Chilai</u>	Х	Х
Khiro (Bhaluka)	Baksatra, Bajja-Medhua	х	Х
Khiro (Trishal)	<u>Mahari</u> , Aiman-Akhila	х	Х
Bangshi	Jhinai, Louhajang, <u>Tanki</u> <u>Khal,</u> Hai	Turag, <u>Boshkhalir</u> <u>Khal</u>	Nangli
Louhajang	<u>Alongjani, Boshkhalir</u> <u>Khal</u>	Х	Х
Hai	<u>Nangla</u> , <u>Chapai</u>	х	Х
Turag	<u>Bangshi (Savar)</u> , Salda, <u>Labundha, Goallar Khal</u>	<u>Tungi Khal,</u> <u>Buriganga</u>	X
Nangli	<u>Pungli</u> , Hai	х	Х
Salda	<u>Ghungghur</u>	х	Х
Dhaleswari	Bangshi, <u>Buriganga,</u> Sitalakhya, Ichamati (Serajdikhan)	<u>Pungli, Alongjani,</u> Louhajang, <u>Bangshi</u> <u>(Savar)</u>	Kaliganga (Manikganj), <u>Gazikhali</u>
Ichamati (Serajdikhan)	Taltala Khal	X	X
Kaliganga (Manikganj)	Old Dhaleswari, <u>Gangdubi</u>	Х	Х
Old Dhaleswari	x	<u>Gangdubi</u>	Х

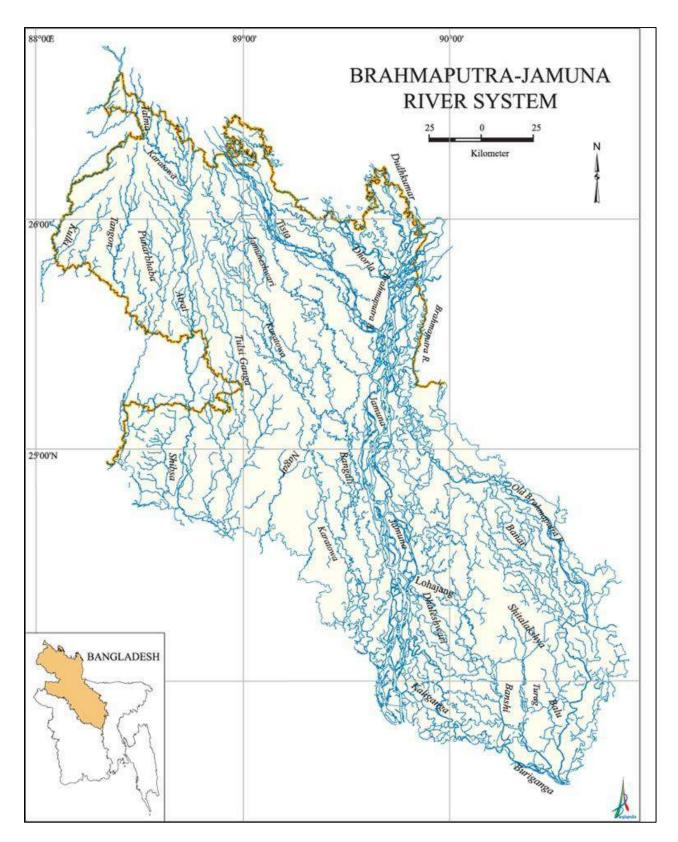


Figure 2.7 Brahmaputra-Jamuna River System (Source: Banglapedia, 2003)

River	Tributary	Distributary	Branch
Ganges (Padma)	Mahananda Lower (Nawabganj)	Baral Upper (Baral- Nandakuja), Mathabhanga, Garai, Ichamati (Pabna), Badai, <u>Chandana-Barasia</u>	х
Mahananda Lower (Nawabganj)	Punarbhaba, <u>Pagla</u>	Х	х
Baral Upper (Baral- Nandakuja)	<u>Narode</u>	Musakhan	N/A
Mathabhanga	<u>Hisna-Jhanja</u>	Nabaganga, <u>Kumar</u> <u>(Chuadanga)</u>	Х
Garai	<u>Chatra</u>	Х	Sirajpur Haor
Ichamati (Pabna)	Х	<u>Atrai (Pabna)</u>	X
Badai	<u>Atrai (Pabna)</u>	Х	х
Punarbhaba	Dhepa, <u>Narth</u>	Х	х
Musakhan	Х	<u>Narode</u>	х
Nabaganga	<u>Kumar (Chuadanga)</u>	Fatki, <u>Katakhali (Narail)</u>	х
Sirajpur Haor	Х	<u>Chatra</u>	х
Dhepa	Choto Dhepa	Х	х
Fatki	<u>Begabati</u>	Х	х
Choto Dhepa	<u>Patharghata</u> , <u>Bhulli</u>	Х	х
Padma	Ichamati (Manikganj), <u>Katakhali</u>	<u>Taltala Khal, Joypara</u> <u>Khal, Ilishmari</u>	Х
Ichamati (Manikganj)	<u>Joypara Khal,</u> <u>Ilishmari</u>	Ichamati (Serajdikhan)	Х
Ichamati (Serajdikhan)	<u>Taltala Khal</u>	X	Х

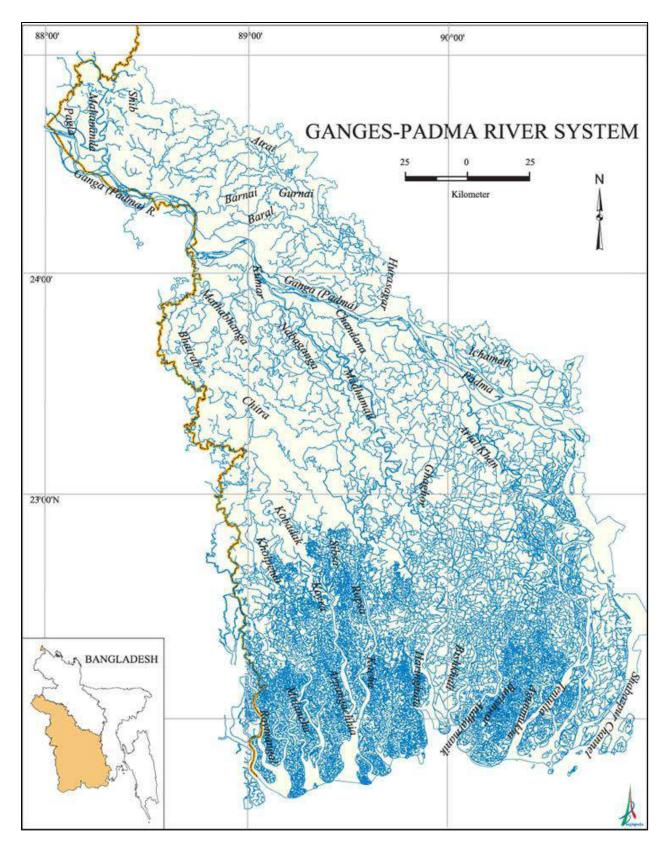


Figure 2.8 Ganges-Padma River System (Source: Banglapedia, 2003)

River	Tributary	Distributary	Branch
Surma	Lubha, Pabijuri-Kusi Gang- Kusiya, Sari Gowain, <u>Noya</u> <u>Gong (Khasiamara),</u> <u>Khasimara, Jalukhali</u> <u>(Chalti)</u> , Piyain (Sylhet- Sunamganj), Jadukata- Rakti	<u>Bhabna-Bashia-Bahia</u> <u>Gang</u> , Botor Khal, Piyain (Sunamganj-Netrakona), <u>Old Surma</u>	Х
Lubha	Amri Khal	X	X
Pabijuri-Kusi Gang-Kusiya	Khepa, Nokla-Sundrakasi	Kapna, <u>Koris</u>	X
Sari Gowain	<u>Lain</u> , Naya Gang (Jaintiapur), <u>Jaflong-Dauki</u> , Kapna	<u>Bar Gang</u> , Pora Khal- Khaiya, <u>Bekra</u>	х
Piyain (Sylhet- Sunamganj)	<u>Dhala</u> , Jalia Chara (Bholaganj), <u>Chela</u>	Х	X
Jadukata-Rakti	X	<u>Patnai Paikartala</u> , Baulai (Balua)	X
Botor Khal	Х	Dauka	Х
Piyain (Sunamganj- Netrakona)	Kaldahar-Kanyakul	Х	Х
Amri Khal	Х	Nokla-Sundrakasi	Х
Nokla- Sundrakasi	X	<u>Lain</u>	Х
Kapna	<u>Bekra</u> , Pora Khal-Khaiya	Х	х
Naya Gang (Jaintiapur)	Bar Gang	Х	Х
Pora Khal- Khaiya	<u>Koris</u>	<u>Khepa</u>	х
Jalia Chara (Bholaganj)	<u>Umiyam</u>	Х	Х
Baulai (Balua)	<u>Patnai Paikartala</u> , Surma, <u>Someswari (Dharmapasha)</u> , Bhogai Kangsho	Kaldahar-Kanyakul	Х
Kaldahar- Kanyakul	<u>Dolta</u>	Х	Х
Bhogai Kangsho	Malijhi, Ghagtia, Netai	Х	Х
Malijhi	<u>Moharoshi</u>	Х	х

# Table 2.9: Surma-Meghna River System

287 (Note: Underlined rivers do not have any tributary, distributary or branch.)

River	Tributary	Distributary	Branch	
Ghagtia	<u>Satar Khali</u>	X	х	
Netai	Х	<u>Satar Khali</u>	<u>Bedori Khal</u>	
Meghna (Upper)	Dasadia, Longon Bolvodra, Titas (Narsingdi Sadar- Bancharampur)	N/A	Titas, <u>Dhanagoda</u>	
Longon Bolvodra	<u>Kasti</u>	Х	Х	
Titas (Narsingdi Sadar- Bancharampur)	<u>Arsi-Nalia</u>	Х	Х	
Titas	<u>Buri, Bijni, Lahar</u> , Sonai	Dasadia	х	
Sonai	Х	<u>Kasti</u>	х	
Meghna (Lower)	<u>Dakatia</u>	Х	Х	
Kalni	<u>Kamarkhali</u>	Х	Х	
Kushiyara	<u>Juri</u> , Naljur, Manu, <u>Isdhar</u> <u>Khal-Barbhanga</u>	Sonai-Bordal	Bijna- Guinggajuri, <u>Bibiana</u>	
Naljur	<u>Bhabna-Bashia-Bahia</u> <u>Gang, Kamarkhal</u>	Х	x	
Manu	<u>Dhalai (Maulvibazar)</u>	Х	х	
Bijna- Guinggajuri	<u>Korangi, Lungla</u>	Х	Х	

Annexure 1: Rivers of Bangladesh

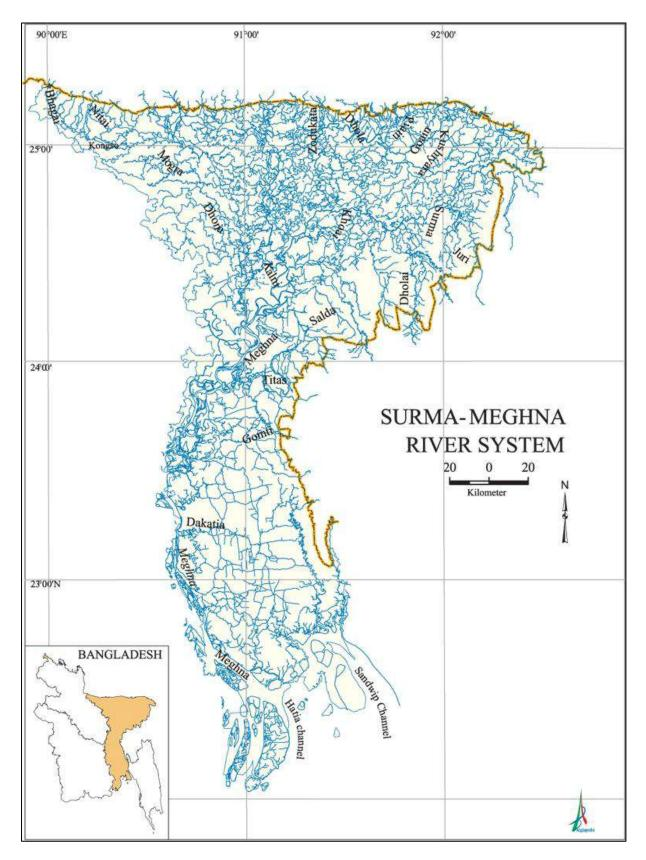


Figure 2.9 Surma-Meghna River System (Source: Banglapedia, 2003)

River	Tributary	Distributary	Branch
Karnafuli	<u>Ichamati</u> , Halda, Tuilianpui or Sazal Lui, Thega or Kawpui, Shuvalong-maram Chhara, Bhandarjuri Khal, Sylok Khal, Hirar Chhara	X	X
Halda	Dhurong Khal, Sarta Khal, Bowalia Khal	Х	х
Kasalang	Gangaram Chhara, Shishok Chhara, Maini	Х	х
Bakkhali	Dochhari Chhara	Х	X
Maini	Chaudharalma Chhara, Choto Merung Chhara	Х	Х
Matamuhuri	Lama Chhara, Popa or Bopa Chhara, Bamu Khal, Eyanchi Khal	<u>Bura</u> <u>Matamuhuri,</u> <u>Bholakhal</u>	X
Rangkhaing	Gaba Chhara	Х	Х
Sangu	Dolu Khal-Tankabati Khal, Sowark Chhara	Х	X
Chingri (Chengi)	x	X	Х
Naf	х	Х	х
Bharuakhali Khal	x	х	Х
Eidgoan	Х	Х	Х

## Table 2.10 Chittagong Region River System

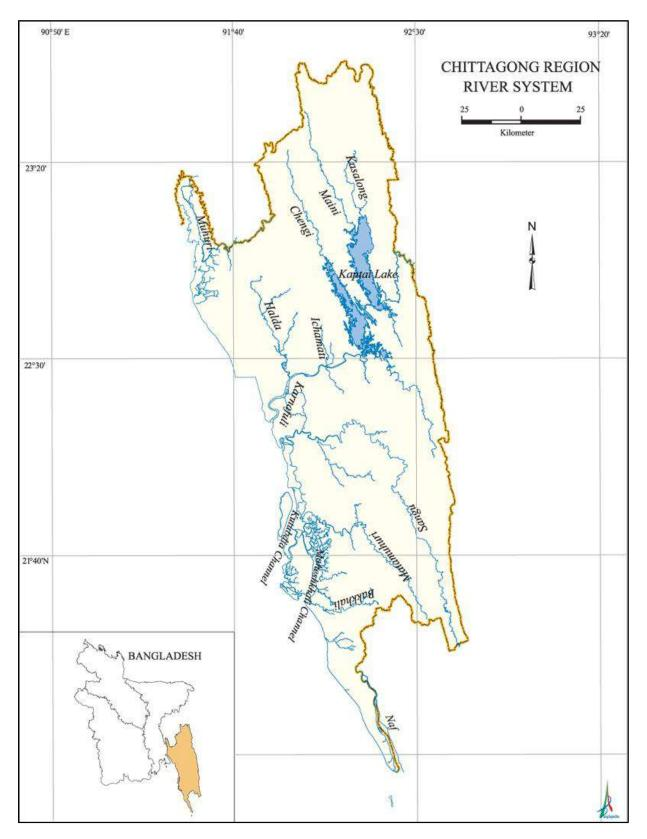


Figure 2.10 Chittagong Region River System (Source: Banglapedia, 2003)

# References

Bangladesh Water Development Board, "বাংলাদেশের নদ-নদী", 1<sup>st</sup> Edition, 2005 Bangladesh Water Development Board, "বাংলাদেশের নদ-নদী", 2<sup>nd</sup> edition, 2011 Masud Hasan Chowdhury, Trans-boundary Rivers, Banglapedia, 2003 Brahmaputra-Jamuna River System, Banglapedia, 2003 Ganges-Padma River System, Banglapedia, 2003 Surma-Meghna River System, Banglapedia, 2003 Chittagong Region River System, Banglapedia, 2003